RUSH

Contract ROUTING: Urgent Rush	Routing Form	printed on: 04/19/2018
	P Cattell Inc ing Division	
Project: Annual Construction and nd Incidental Concrete Curb and G		
Contract No.: 8074 Enactment No.: RES-18-00269 Dollar Amount: 1,315,507.00	File No.: Enactment 1	50823 Date: 04/18/2018
(Please DATE before routing)		
Signatures Required	Date Received	Date Signed
City Clerk	1 4-19-2018	1 4-19-2018
Director of Civil Rights	1 4.19.18	1 4-19-18
Risk Manager	1 4/20/18	1 4/20/18 R.N
Finance Director	1 04-20-2018	1 upplis MCR + DS.
City Attorney $424$	4-20-2018	1 4/20/19 PAC
Mayor		1 04.73.2018

Please return signed Contracts to the City Clerk's Office Room 103, City-County Building for filing.

Original + 2 Copies

04/19/2018 12:37:59 enjls - Bill McGlynn 266-4537

Dis Rights: OK / N/A / Problem - Hold Prev Wage: AA7 Agency / No Contract Value: 1315507.00 AA Plan: <u>Appine d</u> Amendment / Addendum # Type: POS / Dvlp / Sbdv / Gov't / Grant / PW / Goal / Loan / Agrmt

## City of Madison - File #: 50823

#### <u>Sign In</u>

Legislative Information C	Center Home Legislation Meetir	ngs Common Council	
Boards, Commissions an	d Committees Members	E 🖸 🛛 Sha	re 🖸 RSS 🔛 Alerts
Details Reports			
File #:	50823 Version: 1	Name:	Awarding Public Works Contract No. 8074, Annual Construction and Reconstruction of Concrete Sidewalk and Incidental Concrete Curb and Gutter Work Ordered (District 16) by the Common Council.
Туре:	Resolution	Status:	Passed
File created:	3/6/2018	In control:	<u>Board of Public</u> <u>Works</u>
On agenda:	4/10/2018	Final action:	4/10/2018
Enactment date:	4/18/2018	Enactment #:	RES-18-00269
Title:	Awarding Public Works Contract No. 8 Concrete Sidewalk and Incidental Con 16) by the Common Council.	-	
Sponsors:	BOARD OF PUBLIC WORKS		
Attachments:	1. Contract 8074.pdf		
History (3) Text			

# **Fiscal Note**

The proposed resolution awards the contract for the annual construction of concrete sidewalk; In 2018 the work will occur in Aldermanic District 16 at a total estimated cost of \$1,354,970. Funding is provided by GO Borrowing within the Engineering Bicycle and Pedestrian Sidewalk Program (MUNIS 11770).

#### Title

Awarding Public Works Contract No. 8074, Annual Construction and Reconstruction of Concrete Sidewalk and Incidental Concrete Curb and Gutter Work Ordered (District 16) by the Common Council.

#### Body

BE IT RESOLVED, that the following low bids for miscellaneous improvements be accepted and that the Mayor and City Clerk be and are hereby authorized and directed to enter into a contract with the low bidders contained herein, subject to the Contractor's compliance with Section 39.02 of the Madison General Ordinances concerning compliance with the Affirmative Action provisions **and** 

https://madison.legistar.com/LegislationDetail.aspx?ID=3460743&GUID=4612B022-9265... 4/19/2018

# subject to the Contractor's compliance with Section 33.07 of the Madison General Ordinances regarding Best Value Contracting:

BE IT FURTHER RESOLVED, that the funds be encumbered to cover the cost of the projects contained herein.

See attached document (Contract No. 8074) for itemization of bids.

#### CONTRACT NO. 8074

ANNUAL CONSTRUCTION AND RECONSTRUCTION OF CONCRETE SIDEWALK AND INCIDENTAL CONCRETE CURB & GUTTR WORK ORDERED (DISTRICT 16) BY THE COMMON COUNCIL

RAYMOND P. CATTELL, INC.

\$1,315,507.00

Acct. No. 11770-403-200:54425 (91382)	\$1,248,729.00
Contingency 3% <u>+</u>	<u>37,461.00</u>
Sub-Total	\$1,286,190.00

Acct. No. 85131-54425 (91382) Contingency 3%<u>+</u> Sub-Total \$66,778.00 <u>2,002.00</u> \$68,780.00

**GRAND TOTAL** 

\$1,354,970.00

Company Lookup Summary

# Jurisdiction: Wisconsin

#### Demographics

Company Name: Ohio Casualty Insurance Company, The Short Name: SBS Company Number: 54218499 NAIC CoCode: 24074 FEIN: 31-0396250 Domicile Type: Foreign State of Domicile: New Hampshire Country of Domicile: United States NAIC Group Number: 111 - LIBERTY MUT GRP Organization Type: Stock Date of Incorporation: 01/01/1919 Merger Flag: No

#### Address

**Business Address** Not Available Not Available, UN 99999 United States Mailing Address 175 Berkeley St Boston, MA 02116 United States Statutory Home Office Address 62 MAPLE AVE KEENE, NH 03431-1625 United States Main Administrative Office Address 62 MAPLE AVE KEENE, NH 03431-1625 United States

#### Phone, E-mail, Website

Туре	Number
Mailing Primary Phone	(617) 357-9500
Mailing Fax Phone	(617) 574-5955
Mailing Toll Free Phone	(800) 843-6446
Statutory Home Office Primary Phone	(617) 357-9500
Statutory Home Office Toll Free Phone	(800) 843-6446
Main Admin Office Primary Phone	(617) 357-9500
Main Admin Office Toll Free Phone	(800) 843-6446
Email © 2018 National Association of Insural	nce Commissioners, All rights reserved,

No reculte found

<sup>© 2018</sup> National Association of Insurance Commissioners. All rights reserved.

Company Lookup Summary

Company Type			,,,,,,,,,,,,,,,,,,,,,,,,,,,,,,,,,,,,,,	(((1))/)///////////////////////////////						
Company Type: Pro	operty and Casua	alty		a.						
Status: Active										
Status Reason:	1000									
Status Date: 08/02/ Effective Date: 10/0										
Legacy State ID: 11										
Issue Date: 08/02/1										
Approval Date:										
File Date:	- 41 Do 1 1	N-		~						
Articles of Incorpora Article No:	auon Received:	071								
COA Number:										
COA NUMBER:										
Appointments			-				, ,	• ••••••••••••••••••••••••••••••••••••		
			ک zah							
Appointments	License					pointment	1	tive	1	iration
.icensee Name	Number	NPN	License Type	Line of Author	ority Date	9	Date		Date	e
.icensee Name				Line of Author Casualty	ority Date		1		Date	
Appointments Licensee Name MARIA ZAHOS	Number	NPN	License Type Intermediary	0.02 (0.000,000,000,000,000,000,000,000,000,0	ority Date 04/1	9	Date	/2018	<b>Dat</b> (03/1	9
	Number 18368940	NPN 18368940	License Type Intermediary (Agent) Individual Intermediary	Casualty	ority Date 04/1 03/1	e 7/2017	<b>Date</b> 03/16/	/2018 /2018	Date 03/1 03/1	e 15/2019
Appointments	Number           18368940           2181567	NPN 18368940 2181567	License Type Intermediary (Agent) Individual Intermediary (Agent) Individual Intermediary	Casualty Casualty	Data           04/1           03/1           03/2	e 7/2017 6/2015	Date 03/16/ 03/01/	/2018 /2018 /2018	Date 03/1 03/1 03/1	e 15/2019 15/2019
Appointments	Number           18368940           2181567           14840439	NPN 18368940 2181567 14840439	License Type Intermediary (Agent) Individual Intermediary (Agent) Individual Intermediary (Agent) Individual Intermediary	Casualty Casualty Casualty	Date           04/1           03/1           03/2           08/3	e 7/2017 6/2015 25/2015	Date 03/16/ 03/01/ 03/01/	/2018 /2018 /2018 /2018	Date 03/1 03/1 03/1 03/1	e 15/2019 15/2019 15/2019
Appointments Licensee Name MARIA ZAHOS	Number           18368940           2181567           14840439           7995625	NPN 18368940 2181567 14840439 7995625	License Type Intermediary (Agent) Individual Intermediary (Agent) Individual Intermediary (Agent) Individual Intermediary (Agent) Individual Intermediary	Casualty Casualty Casualty Casualty	Drity         Date           04/1         03/1           03/2         03/2           08/3         04/1	e) 7/2017 6/2015 25/2015 20/2016	Date 03/16/ 03/01/ 03/01/ 03/01/	/2018 /2018 /2018 /2018 /2018	Date 03/1 03/1 03/1 03/1 03/1	e 15/2019 15/2019 5/2019 15/2019

https://sbs.naic.org/solar-external-lookup/lookup/company/summary/54218499?jurisdictio... 3/26/2018

Line Of Business			Nata Net an attention for the second statement of the second second second second second second second second s								
		Q	Filter								
								E	ffective		
Line of Business			Citation Type					D	ate		
Aircraft			Aircraft					0	8/02/1929		
Automobile			Automobile					0	8/02/1929		
Credit Insurance			Credit Insuranc	e				0	8/02/1929		
Disability Insurance			Disability Insur	ince				0	8/02/1929		
Fidelity Insurance			Fidelity Insurar	се				0	08/02/1929		
Workers Compensation Insurance			Workers Comp	ensation Ir	isurance			0	08/02/1929		
Liability and Incidental Medical Expense Insurance (other than automobile)				Liability and Incidental Medical Expense Insurance (other than automobile)							
Miscellaneous			Miscellaneous						8/02/1929		
Ocean Marine Insuran	се		Ocean Marine	Ocean Marine Insurance							
Surety Insurance			Surety Insuran	æ				0	8/02/1929		
						1					
				First	Previous	1	2	Next	Last		
Contact			95 15 100 1 		•						
		Q	Filter								
Contact Type	Preferred Name	Name	E-mail		Phone		Addres	s			

https://sbs.naic.org/solar-external-lookup/lookup/company/summary/54218499?jurisdictio... 3/26/2018

# Company Lookup Summary

				First	Previous	1	Next	Last
			1	(	L		1	
						,		
						•		
		2 · · ·						
Company Merger								
••••••••••••••••••••••••••••••••••••••								
- N La marca Han Farra - L		,						
No results found.								
No results found.		-					~~~~~~~~~~~~~~~~~~~~~~~~~~~~~~~~~~~~~~~	
				- -		-		
No results found. Name Change History		Filter	· · · · · · · · · · · · · · · · · · ·					
	(			-		-		
	(					-	Eff	ective
Name Change History	(	Filter		******		-	Eff Da	
	(	Filter	ty Insuranc	******	ny, The			
Name Change History	(	Filter	ty Insurance	ce Compa			Da	
Name Change History	(	Filter	ty Insurance	******	ny, The Previous			

© 2018 National Association of Insurance Commissioners. All rights reserved.

\$1,315,507.00 CONTRACTOR'S OFFICE COPY

# BID OF RAYMOND P. CATTELL, INC.

2018

# PROPOSAL, CONTRACT, BOND AND SPECIFICATIONS

FOR

# ANNUAL CONSTRUCTION AND RECONSTRUCTION OF CONCRETE SIDEWALK AND INCIDENTAL CONCRETE CURB & GUTTER WORK ORDERED (DISTRICT 16) BY THE COMMON COUNCIL

#### CONTRACT NO. 8074

## **MUNIS NO. 11770**

IN

# MADISON, DANE COUNTY, WISCONSIN

AWARDED BY THE COMMON COUNCIL MADISON, WISCONSIN ON APRIL 10, 2018

> CITY ENGINEERING DIVISION 1600 EMIL STREET MADISON, WISCONSIN 53713

https://bidexpress.com/login

# ANNUAL CONSTRUCTION AND RECONSTRUCTION OF CONCRETE SIDEWALK AND INCIDENTAL CONCRETE CURB & GUTTER WORK ORDERED (DISTRICT 16) BY THE COMMON COUNCIL CONTRACT NO. 8074

# INDEX

SECTION A: ADVERTISEMENT FOR BIDS AND INSTRUCTIONS TO BIDDERS	A-1
SECTION B: PROPOSAL SECTION	B-1
SECTION C: SMALL BUSINESS ENTERPRISE	C-1
SECTION D: SPECIAL PROVISIONS	D-1
SECTION E: BIDDER'S ACKNOWLEDGEMENT	E-1
SECTION F: BEST VALUE CONTRACTING	F-1
SECTION G: BID BOND	G-1
SECTION H: AGREEMENT	H-1
SECTION I: PAYMENT AND PERFORMANCE BOND	I-1

This Proposal, and Agreement have been prepared by:

# CITY ENGINEERING DIVISION CITY OF MADISON MADISON, DANE COUNTY, WISCONSIN

bert

Robert F. Phillips, P.E., City Engineer

RFP: WJM

# SECTION A: ADVERTISEMENT FOR BIDS AND INSTRUCTIONS TO BIDDERS

#### REQUEST FOR BID FOR PUBLIC WORKS CONSTRUCTION CITY OF MADISON, WISCONSIN

#### A BEST VALUE CONTRACTING MUNICIPALITY

PROJECT NAME:	ANNUAL CONSTRUCTION AND RECONSTRUCTION OF CONCRETE SIDEWALK AND INCIDENTAL CONCRETE CURB & GUTTER WORK ORDERED (DISTRICT 16) BY THE COMMON COUNCIL
CONTRACT NO.:	8074
SBE GOAL	7%
BID BOND	5%
SBE PRE BID MEETING (1:00 P.M.)	03/09/2018
PREQUALIFICATION APPLICATION DUE (2:00 P.M.)	03/08/2018
BID SUBMISSION (2:00 P.M.)	03/15/2018
BID OPEN (2:30 P.M.)	03/15/2018
PUBLISHED IN WSJ	03/01/2018 & 03/08/2018

SBE PRE BID MEETING: Representatives of the Affirmative Action Department will be present to discuss the Small Business Enterprise requirements at 1600 Emil Street, Madison Wisconsin.

PREQUALIFICATION APPLICATION: Forms are available on our website, <u>www.cityofmadison.com/business/pw/forms.cfm</u>. If not currently prequalified in the categories listed in Section A, an amendment to your Prequalification will need to be submitted prior to the same due date. Postmark is not applicable.

<u>BIDS TO BE SUBMITTED</u> by hand to 1600 EMIL ST., MADISON, WI 53713 or online at <u>www.bidexpress.com</u>.

THE BID OPENING is at 1600 EMIL ST., MADISON, WI 53713.

#### STANDARD SPECIFICATIONS

The City of Madison's Standard Specifications for Public Works Construction - 2018 Edition, as supplemented and amended from time to time, forms a part of these contract documents as if attached hereto.

These standard specifications are available on the City of Madison Public Works website, www.cityofmadison.com/Business/PW/specs.cfm.

The Contractor shall review these Specifications prior to preparation of proposals for the work to be done under this contract, with specific attention to Article 102, "BIDDING REQUIREMENTS AND CONDITIONS" and Article 103, "AWARD AND EXECUTION OF THE CONTRACT." For the convenience of the bidder, below are highlights of three subsections of the specifications.

#### SECTION 102.1: PRE-QUALIFICATION OF BIDDERS

In accordance with Wisconsin State Statutes 66.0901 (2) and (3), all bidders must submit to the Board of Public Works proof of responsibility on forms furnished by the City. The City requires that all bidders be gualified on a biennial basis.

Bidders must present satisfactory evidence that they have been regularly engaged in the type of work specified herein and they are fully prepared with necessary capital, materials, machinery and supervisory personnel to conduct the work to be contracted for to the satisfaction of the City. All bidders must be pre-

qualified by the Board of Public Works for the type of construction on which they are bidding prior to the opening of the bid.

In accordance with Section 39.02(9)(a)l. of the General Ordinances, all bidders shall submit in writing to the Affirmative Action Division Manager of the City of Madison, a Certificate of Compliance or an Affirmative Action Plan at the same time or prior to the submission of the proof of responsibility forms.

The bidder shall be disqualified if the bidder fails to or refuses to, prior to opening of the bid, submit a Certificate of compliance, Affirmative Action Plan or Affirmative Action Data Update, as applicable, as defined by Section 39.02 of the General Ordinances (entitled Affirmative Action) and as required by Section 102.11 of the Standard Specifications.

#### SECTION 102.4 PROPOSAL

No bid will be accepted that does not contain an adequate or reasonable price for each and every item named in the Schedule of Unit Prices.

A lump sum bid for the work in accordance with the plans and specifications is required. The lump sum bid must be the same as the total amounts bid for the various items and it shall be inserted in the space provided.

All papers bound with or attached to the proposal form are considered a part thereof and must not be detached or altered when the proposal is submitted. The plans, specifications and other documents designated in the proposal form will be considered a part of the proposal whether attached or not.

A proposal submitted by an individual shall be signed by the bidder or by a duly authorized agent. A proposal submitted by a partnership shall be signed by a member/partner or by a duly authorized agent thereof. A proposal submitted by a corporation shall be signed by an authorized officer or duly authorized registered agent of such corporation, and the proposal shall show the name of the State under the laws of which such corporation was chartered. The required signatures shall in all cases appear in the space provided thereof on the proposal.

Each proposal shall be placed, together with the proposal guaranty, in a sealed envelope, so marked as to indicate name of project, the contract number or option to which it applies, and the name and address of the Contractor or submitted electronically through Bid Express (<u>www.bidexpress.com</u>). Proposals will be accepted at the location, the time and the date designated in the advertisement. Proposals received after the time and date designated will be returned to the bidder unopened.

#### SECTION 102.5: BID DEPOSIT (PROPOSAL GUARANTY)

All bids, sealed or electronic, must be accompanied with a Bid Bond equal to at least 5% of the bid or a Certificate of Annual/Biennial Bid Bond or certified check, payable to the City Treasurer. Bid deposit of the successful bidders shall be returned within forty-eight (48) hours following execution of the contract and bond as required.

#### MINOR DISCREPENCIES

Bidder is responsible for submitting all forms necessary for the City to determine compliance with State and City bidding requirements. Nothwithstanding any language to the contrary contained herein, the City may exercise its discretion to allow bidders to correct or supplement submissions after bid opening, if the minor discrepancy, bid irregularity or omission is insignificant and not one related to price, quality, guantity, time of completion or performance of the contract.

# Bidders for this Contract(s) must be Pre-Qualified for at least one of the following type(s) of construction denoted by an $\boxtimes$

Buil	din	g Demolition				
101 120		Asbestos Removal House Mover	110			Building Demolition
Stre	et	Utility and Site Construction				
201		Asphalt Paving	265		]	Retaining Walls, Precast Modular Units
205		Blasting	270		]	Retaining Walls, Reinforced Concrete
210		Boring/Pipe Jacking	275			Sanitary, Storm Sewer and Water Main
215		Concrete Paving			-	Construction
220		Con: Sidewalk/Curb & Gutter/Misc. Flat Work				Sawcutting
221 222	-	Concrete Bases and Other Concrete Work				Sewer Lateral Drain Cleaning/Internal TV Insp.
225	_	Dredging		_		Sewer Lining Sewer Pipe Bursting
230		Fencing				Soil Borings
235		Fiber Optic Cable/Conduit Installation				Soil Nailing
240		Grading and Earthwork				Storm & Sanitary Sewer Laterals & Water Svc.
241		Horizontal Saw Cutting of Sidewalk				Street Construction
242		Infrared Seamless Patching				Street Lighting
245		Landscaping, Maintenance				Tennis Court Resurfacing
246	Ц	Ecological Restoration				Traffic Signals
250	Ц	Landscaping, Site and Street				Traffic Signing & Marking
251	Н	Parking Ramp Maintenance				Tree pruning/removal
252		Pavement Marking	333	Н	1 - 1 -	Tree, pesticide treatment of
255 260		Pavement Sealcoating and Crack Sealing Petroleum Above/Below Ground Storage				Trucking Utility Transmission Lines including Natural Gas,
200		Tank Removal/Installation	540			Electrical & Communications
262		Playground Installer	399			Other
Brid	qe	Construction				
501		Bridge Construction and/or Repair				х. Х
Ruik	dina	g Construction				
401		Floor Covering (including carpet, ceramic tile installation,	437		l N	Vietals
401	ш	rubber, VCT	440	_		Painting and Wallcovering
402		Building Automation Systems		_		Plumbing
403		Concrete	450	П	F	<sup>2</sup> ump Repair
404		Doors and Windows				Pump Systems
405		Electrical - Power, Lighting & Communications	460		F	Roofing and Moisture Protection
410		Elevator - Lifts	464		٦	Fower Crane Operator
412		Fire Suppression				Solar Photovoltaic/Hot Water Systems
413	Ц	Furnishings - Furniture and Window Treatments				Soil/Groundwater Remediation
415	Н	General Building Construction, Equal or Less than \$250,000				Narning Sirens
420	H	General Building Construction, \$250,000 to \$1,500,000	470	Н	V	Vater Supply Elevated Tanks
425 428		General Building Construction, Over \$1,500,000 Glass and/or Glazing				Nater Supply Wells Nood, Plastics & Composites - Structural &
420		Hazardous Material Removal	400	Ш		Architectural
430		Heating, Ventilating and Air Conditioning (HVAC)	499			Dther
433		Insulation - Thermal	.00			
		Masonry/Tuck pointing				
		Wisconsin Certifications		_		- the state that the state of the
1	Ш	Class 5 Blaster - Blasting Operations and Activities 2500 feet a road cuts.	and cid	bser	rτ	o innabited buildings for quarries, open pits and
2		Class 6 Blaster - Blasting Operations and Activities 2500 feet a	and clo	eor	r ta	o inhabited buildings for tranches, site
2		excavations, basements, underwater demolition, underground	excav	atio	n u	s or structures 15 feet or less in height
3	Π	Class 7 Blaster - Blasting Operations and Activities for structur	es are	ater	r t	ban 15' in height bridges towers and any of
•	L	the objects or purposes listed as "Class 5 Blaster or Class 6 Bl				and the announce of the second s
4		Petroleum Above/Below Ground Storage Tank Removal and Ir			(/	Attach copies of State Certifications.)
5		Hazardous Material Removal (Contractor to be certified for ast				
		of Health Services, Asbestos and Lead Section (A&LS).) See t				
		www.dhs.wisconsin.gov/Asbestos/Cert. State of Wisconsin Per	rforma	nce	e c	of Asbestos Abatement Certificate must be
_	_	attached.				
6		Certification number as a Certified Arborist or Certified Tree W	orker a	as a	adı	ministered by the International Society of
7	<b></b>	Arboriculture			<b></b>	Also another the the sector and the sector of the sector o
7	Ш	Pesticide application (Certification for Commercial Applicator F			ιτn	the certification in the category of turt and
8	П	landscape (3.0) and possess a current license issued by the D. State of Wisconsin Master Plumbers License.	AIGP,	'		

# SECTION B: PROPOSAL

# Please refer to the Bid Express Website at <u>https://bidexpress.com</u> look up contract number and go to Section B: Proposal Page

You can access all City of Madison bid solicitations for FREE at www.bidexpress.com

Click on the "Register for Free" button and follow the instructions to register your company and yourself. You will be asked for a payment subscription preference, since you may wish to bid online someday. Simply choose the method to pay on a 'per bid' basis. This requires no payment until / unless you actually bid online. You can also choose the monthly subscription plan at this time. You will, however, be asked to provide payment information. Remember, you can change your preference at anytime. You will then be able to complete your free registration and have full access to the site. Your free access does not require completion of the 'Digital ID' process, so you will have instant access for viewing and downloading. To be prepared in case you ever do wish to bid online, you may wish to establish your digital ID also, since you cannot bid without a Digital ID.

If you have any problems with the free registration process, you can call the bidexpress help team, toll free at 1-888-352-2439 (option 1, option1).

## SECTION C: SMALL BUSINESS ENTERPRISE

# Instructions to Bidders City of Madison SBE Program Information

#### 2 Small Business Enterprise (SBE) Program Information

#### 2.1 Policy and Goal

The City of Madison reaffirms its policy of nondiscrimination in the conduct of City business by maintaining a procurement process which remains open to all who have the potential and ability to sell goods and services to the City. It is the policy of the City of Madison to allow Small Business Enterprises (SBE) maximum feasible opportunity to participate in City of Madison contracting. The bidder acknowledges that its bid has been submitted in accordance with the SBE program and is for the public's protection and welfare.

Please refer to the "ADVERTISEMENT FOR BIDS" for the goal for the utilization of SBEs on this project. SBEs may participate as subcontractors, vendors and/or suppliers, which provide a commercially useful function. The dollar value for SBE suppliers or 'materials only' vendors shall be discounted to 60% for purposes of meeting SBE goals.

A bidder which achieves or exceeds the SBE goal will be in compliance with the SBE requirements of this project. In the event that the bidder is unable to achieve the SBE goal, the bidder must demonstrate that a good faith effort to do so was made. Failure to either achieve the goal or demonstrate a good faith effort to do so will be grounds for the bidder being deemed a non-responsible contractor ineligible for award of this contract.

A bidder may count towards its attainment of the SBE goal only those expenditures to SBEs that perform a commercially useful function. For purposes of evaluating a bidder's responsiveness to the attainment of the SBE goal, the contract participation by an SBE is based on the percentage of the total base bid proposed by the Contractor. The total base bid price is inclusive of all addenda.

Work performed by an SBE firm in a particular transaction can be counted toward the goal only if it involves a commercially useful function. That is, in light of industry practices and other relevant considerations, does the SBE firm have a necessary and useful role in the transaction, of a kind for which there is a market outside the context of the SBE Program, or is the firm's role a superfluous step added in an attempt to obtain credit towards goals? If, in the judgment of the Affirmative Action Division, the SBE firm will not perform a commercially useful function in the transaction, no credit towards goals will be awarded.

The question of whether a firm is performing a commercially useful function is completely separate from the question of whether the firm is an eligible SBE. A firm is eligible if it meets the definitional criteria and ownership and control requirements, as set forth in the City of Madison's SBE Program.

If the City of Madison determines that the SBE firm is performing a commercially useful function, then the City of Madison must then decide what that function is. If the commercially useful function is that of an SBE vendor / supplier that regularly transacts business with the respective product, then the City of Madison will count 60% of the value of the product supplied toward SBE goals.

To be counted, the SBE vendor / supplier must be engaged in selling the product in question to the public. This is important in distinguishing an SBE vendor / supplier, which has a regular trade with a variety of customers, from a firm which performs supplier-like functions on an <u>ad hoc</u> basis or for only one or two contractors with whom it has a special relationship.

A supplier of bulk goods may qualify as an eligible SBE vendor / supplier if it either maintains an inventory or owns or operates distribution equipment. With respect to the distribution equipment; e.g., a fleet of trucks, the term "operates" is intended to cover a situation in which the supplier leases the equipment on a regular basis for its entire business. It is not intended to cover a situation in which the firm simply provides drivers for trucks owned or leased by another party; e.g., a prime contractor, or leases such a party's trucks on an <u>ad hoc</u> basis for a specific job.

If the commercially useful function being performed is not that of a qualified SBE vendor / supplier, but rather that of delivery of products, obtaining bonding or insurance, procurement of personnel, acting as a broker or manufacturer's representative in the procurement of supplies, facilities, or materials, etc., only the fees or commissions will apply towards the goal.

For example, a business that simply transfers title of a product from manufacturer to ultimate purchaser; e. g., a sales representative who re-invoices a steel product from the steel company to the Contractor, or a firm that puts a product into a container for delivery would not be considered a qualified SBE vendor / supplier. The Contractor would not receive credit based on a percentage of the cost of the product for working with such firms.

Concerning the use of services that help the Contractor obtain needed supplies, personnel, materials or equipment to perform a contract: only the fee received by the service provider will be counted toward the goal. For example, use of a SBE sales representative or distributor for a steel company, if performing a commercially useful function at all, would entitle the Contractor receiving the steel to count only the fee paid to the representative or distributor toward the goal. This provision would also govern fees for professional and other services obtained expressly and solely to perform work relating to a specific contract.

Concerning transportation or delivery services: if an SBE trucking company picks up a product from a manufacturer or a qualified vendor / supplier and delivers the product to the Contractor, the commercially useful function it is performing is not that of a supplier, but simply that of a transporter of goods. Unless the trucking company is itself the manufacturer or a qualified vendor / supplier in the product, credit cannot be given based on a percentage of the cost of the product. Rather, credit would be allowed for the cost of the transportation service.

The City is aware that the rule's language does not explicitly mention every kind of business that may contribute work on this project. In administering these programs, the City would, on a case-by-case basis, determine the appropriate counting formula to apply in a particular situation.

#### 2.2 Contract Compliance

Questions concerning the SBE Program shall be directed to the Contract Compliance Officer of the City of Madison Department of Civil Rights, Affirmative Action Division, 210 Martin Luther King, Jr. Blvd., Room 523, Madison, WI 53703; telephone (608) 266-4910.

#### 2.3 Certification of SBE by City of Madison

The Affirmative Action Division maintains a directory of SBEs which are currently certified as such by the City of Madison. Contact the Contract Compliance Officer as indicated in Section 2.2 to receive a copy of the SBE Directory or you may access the SBE Directory online at www.cityofmadison.com/dcr/aaTBDir.cfm.

All contractors, subcontractors, vendors and suppliers seeking SBE status must complete and submit the Targeted Business Certification Application to the City of Madison Affirmative Action Division by the time and date established for receipt of bids. A copy of the Targeted Business Certification Application is available by contacting the Contract Compliance Officer at the address and telephone indicated in Section 2.2 or you may access the Targeted Business Certification Application online at Submittal of the Targeted Business www.citvofmadison.com/dcr/aaTBDir.cfm. Certification Application by the time specified does not guarantee that the applicant will be certified as a SBE eligible to be utilized towards meeting the SBE goal for this project.

#### 2.4 Small Business Enterprise Compliance Report

#### 2.4.1 Good Faith Efforts

Bidders shall take all necessary affirmative steps to assure that SBEs are utilized when possible and that the established SBE goal for this project is achieved. A contractor who self performs a portion of the work, and is pre-qualified to perform that category of work, may subcontract that portion of the work, but shall not be required to do so. When a bidder is unable to achieve the established SBE goal, the bidder must demonstrate that a good faith effort to do so was made. Such a good faith effort should include the following:

- 2.4.1.1 Attendance at the pre-bid meeting.
- 2.4.1.2 Using the City of Madison's directory of certified SBEs to identify SBEs from which to solicit bids.
- 2.4.1.3 Assuring that SBEs are solicited whenever they are potential sources.
- 2.4.1.4 Referring prospective SBEs to the City of Madison Affirmative Action Division for certification.
- 2.4.1.5 Dividing total project requirements into smaller tasks and/or quantities, where economically feasible, to permit maximum feasible SBE participation.
- 2.4.1.6 Establishing delivery schedules, where requirements permit, which will encourage participation by SBEs.
- 2.4.1.7 Providing SBEs with specific information regarding the work to be performed.
- 2.4.1.8 Contacting SBEs in advance of the deadline to allow such businesses sufficient time to prepare a bid.
- 2.4.1.9 Utilizing the bid of a qualified and competent SBE when the bid of such a business is deemed reasonable (i.e. 5% above the lowest bidder), although not necessarily low.
- 2.4.1.10 Contacting SBEs which submit a bid, to inquire about the details of the bid and confirm that the scope of the work was interpreted as intended.

2.4.1.11 Completion of Cover Page (page C-6), Summary Sheet (page C-7) and SBE Contact Reports (pages C-8 and C9) if applicable.

#### 2.4.2 **Reporting SBE Utilization and Good Faith Efforts**

The Small Business Enterprise Compliance Report is to be submitted by the <u>bidder</u> with the bid: This report is due by the specified bid closing time and date. Bids submitted without a completed SBE Compliance Report as outlined below may be deemed non-responsible and the bidder ineligible for award of this contract. Nothwithstanding any language to the contrary contained herein, the City may exercise its discretion to allow bidders to correct or supplement submissions after bid opening, if the minor discrepancy, bid irregularity or omission is insignificant and not one related to price, quality, quantity, time of completion, performance of the contract, or percentage of SBE utilization.

- 2.4.2.1 If the Bidder <u>meets or exceeds</u> the goal established for SBE utilization, the Small Business Enterprise Compliance Report shall consist of the following:
  - 2.4.2.1.1Cover Page, Page C-6; and2.4.2.1.2Summary Sheet, C-7.
- 2.4.2.2 If the bidder <u>does not meet</u> the goal established for SBE utilization, the Small Business Enterprise Compliance Report shall consist of the following:
  - 2.4.2.2.1 Cover Page, Page C-6;
  - 2.4.2.2.2 Summary Sheet, C-7; and
  - 2.4.2.2.3 **SBE Contact Report,** C-8 and C-9. (A <u>separate</u> Contact Report must be completed for <u>each applicable</u> SBE which is <u>not</u> utilized.)

#### 2.5 Appeal Procedure

A bidder which does not achieve the established goal and is found non-responsible for failure to demonstrate a good faith effort to achieve such goal and subsequently denied eligibility for award of contract may appeal that decision to the Small Business Enterprises Appeals Committee. All appeals shall be made in writing, and shall be delivered to and received by the City Engineer no later than 4:30 PM on the third business day following the bidder's receipt of the written notification of ineligibility by the Affirmative Action Division Manager. Postmark not acceptable. The notice of appeal shall state the basis for the appeal of the decision of the Affirmative Action Division Manager. The Appeal shall take place in accordance with Madison General Ordinance 33.54.

#### 2.6 SBE Requirements After Award of the Contract

The successful bidder shall identify SBE subcontractors, suppliers and vendors on the subcontractor list in accordance with the specifications. The Contractor shall submit a detailed explanation of any variances between the listing of SBE subcontractors, vendors and/or suppliers on the subcontractor list and the Contractor's SBE Compliance Report for SBE participation.

No change in SBE subcontractors, vendors and/or suppliers from those SBEs indicated in the SBE Compliance Report will be allowed without prior approval from the Engineer and the Affirmative Action Division. The contractor shall submit in writing to the City of Madison Affirmative Action Division a request to change any SBE citing specific reasons which necessitate such a change. The Affirmative Action Division will use a general test of reasonableness in approving or rejecting the contractor's request for change. If the request is approved, the Contractor will make every effort to utilize another SBE if available. The City will monitor the project to ensure that the actual percentage commitment to SBE firms is carried out.

#### 2.7 SBE Definition and Eligibility Guidelines

A Small Business Enterprise is a business concern awarded certification by the City of Madison. For the purposes of this program a Small Business Enterprise is defined as:

- A. An independent business operated under a single management. The business may not be a subsidiary of any other business and the stock or ownership may not be held by any individual or any business operating in the same or a similar field. In determining whether an entity qualifies as a SBE, the City shall consider all factors relevant to being an independent business including, but not limited to, the date the business was established, adequacy of its resources for the work in which it proposes to involve itself, the degree to which financial, equipment leasing and other relationships exist with other ineligible firms in the same or similar lines of work. SBE owner(s) shall enjoy the customary incidents of ownership and shall share in the risks and profits commensurate with their enjoyment interests, as demonstrated by an examination of the substance rather than form or arrangements that may be reflected in its ownership documents.
- B. A business that has averaged no more than \$4.0 million in annual gross receipts over the prior three year period and the principal owner(s) do not have a personal net worth in excess of \$1.32 million.

Firm and/or individuals that submit fraudulent documents/testimony may be barred from doing business with the City and/or forfeit existing contracts.

SBE certification is valid for one (1) year unless revoked.

#### SECTION D: SPECIAL PROVISIONS

# ANNUAL CONSTRUCTION AND RECONSTRUCTION OF CONCRETE SIDEWALK AND INCIDENTAL CONCRETE CURB & GUTTER WORK ORDERED (DISTRICT 16) BY THE COMMON COUNCIL CONTRACT NO. 8074

It is the intent of these Special Provisions to set forth the final contractual intent as to the matter involved and shall prevail over the Standard Specifications and plans whenever in conflict therewith. In order that comparisons between the Special Provisions can be readily made, the numbering system for the Special Provisions is equivalent to that of the Specifications.

Whenever in these Specifications the term "Standard Specifications" appears, it shall be taken to refer to the City of Madison Standard Specifications for Public Works Construction and Supplements thereto.

#### SECTION 102.12: BEST VALUE CONTRACTING

This Contract shall be considered a Best Value Contract if the Contractor's bid is equal to or greater than \$61,000 for a single trade contract; or equal to or greater than \$297,500 for a multi-trade contract pursuant to MGO 33.07(7).

#### SECTION 104 SCOPE OF WORK

The Contractor shall perform repair work throughout Aldermanic District 16. This work includes replacing defective sidewalk, curb and gutter, sidewalk ramps including truncated domes (supplied by the City of Madison) and associated work. A list of repair locations and an area map have been provided within these Special Provisions for reference.

The Contractor shall also install new sidewalk at those locations designated by the Common Council, and as directed by the Engineer.

#### SECTION 104.4 INCREASE OR DECREASE QUANTITIES

The Contractor shall note that some bid item quantities may increase or decrease based on what is encountered in the field. If the actual field conditions vary from the plan quantity, no additional compensation shall be given for increasing or decreasing quantities. Any overruns shall be paid for under the appropriate bid item(s) without any penalty or change to the bid item price for the associated bit item. The Contractor shall not be reimbursed for any deletions to the contract. No change to the unit bid price will be allowed for changes to the quantities.

The City reserves the authority to delete or add any number of these systems from the Contract. Should this occur the Contractor shall not be eligible for any additional compensation for the remainder of the systems.

#### SECTION 104.10 CLEANING UP

Remaining concrete dust and slurry shall be cleaned and removed from sidewalk surface as well as surrounding railings, sidewalk, pavement, driveways, landscaping, or other objects in the vicinity of work upon completion of concrete sawcutting.

Excess concrete from finishing operations and from spillage into SASs and inlets and on adjacent sidewalk and/or street shall be removed immediately.

This work shall be incidental to operations connected with this contract.

#### SECTION 105.12 COOPERATION OF THE CONTRACTOR

The City of Madison has been given to understand that work may be undertaken by others in approximately the same time frame in District 16 as this proposed project. This contract shall not be responsible for removing/replacing sidewalk within the limits of the other reconstruction projects. A separate contract shall be awarded to sawcut trip hazards. This work may be ongoing at the same time. It shall be the Contractor's responsibility to verify this information and subsequent changes in the scheduling of the work by others and to make corrections in his/her construction timetable as required. The Contractor shall coordinate the work under this contract with the work by others stated below.

Sidewalk and curb repair/replacement projects including: \*Horizontal Sawcutting of Concrete Sidewalk (Contracts 8076 & 8077) \*Sidewalk and Curb & Gutter, and Concrete Pavement Patches, Citywide Installation and Repair -2018 (Contract 8075) \*Sidewalk Ordered 2018, District 3 (Contract 8073) \*Public Works Projects in District 16

Projects and/or Streets may be deleted or added to the above list.

#### SECTION 107.1 PUBLIC CONVENIENCE AND SAFETY

The Contractor shall strictly adhere to Section 182.0175, Wisconsin Statutes, regarding notification and location of utilities, including but not limited to three working days advance notice. The Contractor shall notify the Diggers Hotline at 1-800-242-8511 before moving onto and starting work on each of the various streets.

The Contractor shall schedule the operations so as to cause a minimum of interruption, interference or disturbance to the operation of stores, businesses, office buildings, hotels, churches, etc., and to allow access by pedestrians and emergency, delivery and service vehicles at all times.

The contractor shall coordinate work with other construction projects in District 16 so that sidewalk is open on one side of the street at all times.

The contractor shall not work on sidewalks on streets within two blocks of schools while in session.

If sidewalk exists on both sides of any given block, the Contractor shall complete all repairs and reopen the sidewalk on one side of the block before beginning repairs on the opposite side of the block.

The Contractor shall not progress through the Aldermanic District in a random fashion. A single ward of the district shall be completed before moving into another ward unless otherwise directed by the Engineer.

The Contractor shall properly barricade and light all work areas in accordance with the City of Madison Standards for Sidewalk and Bike Closures and the State of Wisconsin Standard Detail Drawing S.D.D. 15D30-1.

Access to all driveways within the project limits shall be maintained whenever possible. During times when work is through a driveway or will prevent access to driveways, the Contractor shall notify all residents, a minimum of 48 hours in advance, if vehicular access cannot be provided to their property. All residential driveway access shall be restored within ten (10) days of removal, including concrete cure time and asphalt paving.

Access to commercial driveways and multi-family units shall be maintained at all times unless arrangements are made with the property owner and approved by the Engineer. No additional compensation shall be given for maintaining access.

At locations with sidewalk repairs through driveways, if curing concrete is not in place prior to the weekend, <sup>3</sup>/<sub>4</sub>" crushed stone or crushed concrete shall be furnished and installed by the Contractor to allow for weekend access unless otherwise directed by the Engineer. All cost for the furnishing and installation and removal of <sup>3</sup>/<sub>4</sub>" crushed stone or crushed concrete shall be incidental to the various items of construction.

#### SECTIONS 107.2 PROTECTION AND RESTORATION OF PROPERTY AND PROPERTY MONUMENTS

Care shall be taken not to disturb property irons, sodded areas, landscaping, and retaining walls on private property. The Contractor shall use care around all existing trees, plantings, fences, walls, steps and driveways that are to remain. Damage to these items during construction shall be repaired or replaced at the Contractor's expense.

Sidewalk forms, form pins and all other items incidental to the work shall not be left or stored on the sidewalk or on private property.

#### SECTION 107.6 DUSTPROOFING

Whenever sawcutting of concrete is required, the sawcutting shall be done by a means that will eliminate any dust.

The Contractor shall take all necessary steps to control dust arising from operations connected with this contract. When ordered by the Engineer, the Contractor shall dustproof the construction area by using power sweepers and water. Dustproofing shall be incidental with operations connected with this contract.

#### SECTION 107.7 MAINTENANCE OF TRAFFIC

Lane closures on arterial and collector streets shall require a Traffic Control Plan approved by Tom Mohr, City Traffic Engineering, <u>tmohr@cityofmadison.com</u>, 267-8725 The Contractor shall not start work within the arterial or collector street lane closure area until the Traffic Engineering Department has approved the Traffic Control Plan and traffic control devices have been installed, in accordance with the approved plan. Failure of the Contractor to obtain approval of a Traffic Control Plan, as specified above, may prevent the Contractor from starting work and shall be considered a delay of the project, caused by the Contractor. Peak hour traffic restrictions may apply as directed by the Traffic Engineer.

No work shall occur during peak hour traffic times on collector and arterial streets and as directed by the Engineer. Peak hour traffic times are 7:00 a.m. to 8:30 a.m. and 4:00 p.m. to 5:30 p.m.

On-street parking may be removed by the Contractor to facilitate sidewalk construction and maintain traffic flow. The Contractor shall notify the Traffic Engineering Department forty-eight (48) hours in advance of proposed parking removal. The Contractor shall obtain from the City and place "No Parking" portables, "No Parking" cardboard signs or meter bags whichever is applicable for the particular street. "No Parking" must be posted in advance of construction.

On streets without time restricted parking, the Contractor shall post said streets at least forty eight (48) hours prior to beginning work with "No Parking" signs legibly marked with the date and time of restricted parking. The Contractor shall notify the Police Department Traffic Bureau at 266-4622 during regular hours or the Police Dispatcher after regular hours stating the construction company name, the contract number, the street or streets posted, the time and date posted, and shall request the police department personnel check the posting.

On streets with time restricted parking, the Contractor shall post said street at least twelve hours prior to beginning work with "No Parking" signs legibly marked with the date and time of restricted parking. The Contractor shall notify the Police Department Traffic Bureau at 266-4622 during regular hours or the Police Dispatcher after regular hours stating the construction company name, the contract number, the

street or streets posted, the time and date posted, and shall request the police department personnel check the posting.

On all streets where residential permit parking is allowed, the Contractor shall post said street at least forty-eight (48) hours prior to beginning work with "No Parking" signs legibly marked with the date and time of restricted parking. Residential permit parking zones are indicated with a zone number on a lower corner of the permanent time restriction sign. The Contractor shall notify the Police Department Traffic Bureau at 266-4622 during regular hours or the Police Dispatcher after regular hours stating the construction company name, the contract number, the street or streets posted, the time and date posted, and shall request the police department personnel check the posting.

"No Parking" signs shall be posted a minimum of three (3) feet above curb elevations. If no work is begun on the posted street within two (2) days of the posted start date, the Contractor shall remove the "No Parking" signs and repost the street when ready to begin work on that street.

The Contractor shall maintain two-way traffic during the performance of all work covered by the contract.

Traffic control shall consist of furnishing and maintaining all provisions for traffic control in accordance with the Federal Highway Administrations "Manual on Uniform Traffic Control Devices" (MUTCD) and the City of Madison Standards for sidewalk and bikeway closures and the State of Wisconsin Standard Detail Drawing S.D.D. 15D 30-1.

No construction equipment or materials shall be stored in the peak hour restriction roadway or street right-of-way that is open to traffic during non-working hours.

The work shall be arranged so that there is a minimum of interference with ingress and egress to private property. The Contractor shall furnish and install 3/4" crushed stone or crushed concrete on walkways and driveways as directed by the Engineer. All costs for this work shall be incidental to the various items of construction.

This contract does not include a separate contract item for Traffic Control. All the work herein before prescribed, required and performed will not be separately measured for payment, but will be considered incidental to other items in the contract.

#### SECTION 107.8 NOTIFICATION WHEN CLOSING STREET

The Contractor shall not remove traffic signs. For removal and replacement of traffic and parking signs, contact the City of Madison Traffic Engineering Operations, 1120 Sayle Street, 266-4767, 8:00 a.m. to 4:00 p.m., a minimum of one (1) working day in advance of when any existing signs need to be removed. This service is provided free of charge. If the Contractor removes the signs, the Contractor will be billed for the reinstallation of, and any damage to, to signing equipment.

#### SECTION 107.9 BARRICADES, WARNING SIGNS AND FLAGMEN

Should the Contractor require occupying a lane of traffic during non-peak hours, an electric arrow board and appropriate signing will be required. The cost of the arrow board and signing shall be at the Contractor's expense.

The Contractor shall barricade and light all work areas in accordance with the Federal Highway Administrations "Manual on Uniform Traffic Control Devices" (MUTCD).

Electric lighting (flashers) shall be used for lighting of work areas. Type II barricades shall be used for all work in the sidewalk, drive apron, and curb and gutter area. All costs pertaining to the above work shall be at the Contractors expense.

#### SECTION 109.2 PROSECUTION OF THE WORK

The Contractor shall begin work for this project on or before <u>MAY 7, 2018</u>. Work shall begin only after the start work letter is received. If it is desirable to begin work before the above-mentioned date, the Contractor shall establish a mutually acceptable date with the City Engineer. The Contractor shall limit workdays to 7:00 a.m. to 7:00 p.m. No work shall be allowed on Sundays and holidays unless approved by the Engineer.

#### All work shall be completed on or before SEPTEMBER 28, 2018.

The Contractor shall work such overtime as required by the Engineer to meet the requirements of this project at no additional cost to the City.

- A. In the event that the Contractor fails to shown an acceptable rate of progress, the Contractor will be notified in writing of such and have seven (7) calendar days in which to resume work. Failure to respond to said notice, would subject the Contractor to paragraph C. of this section.
- B. The Contractor shall furnish a minimum of one (1) complete working crew in order to insure the completion of the work contemplated by this contract.

A complete working crew shall consist of at least the following personnel:

- 1. One Foreman
- 2. One Cement Finisher
- 3. Two Laborers for Concrete Work
- 4. Grading force sufficient to prepare sufficient grade ahead of form setting and concrete work in order that concrete work shall not be delayed.
- 5. Backfilling and cleanup force sufficient to restore disturbed areas within one (1) work day after concrete is cured.
- C. There shall be deducted from any monies due or that may become due the Contractor, the sum of \$425.00 for each and every work day that the Contractor shall fail to provide the working forces as specified in paragraph B above. This sum shall be considered and treated not as a penalty but as fixed, agreed and liquidated damages due the City of Madison from the Contractor by reason of inconvenience to the public, added costs of engineering and supervision, maintenance of detours and other items which have caused an expenditure of public funds resulting from his/her failure to comply with the requirements of paragraph A above.
- D. Where any deductions from or forfeitures of payment in connection with the work of this contract are duly and properly declared or imposed against the Contractor, in accordance with the terms of this contract, State Laws, or Ordinances of the City, the total amount thereof may be withheld from any money whatsoever due or to become due the Contractor under the contract, and when deducted, shall be deemed and taken as payment in such amount.
- E. A "Work Day" shall be any day that a Contractor can work on a project and it would or does necessitate an Engineer or Inspector on the project for any part of the day. If inclement weather curtails construction, the Engineer shall decide what portion, if any part of a day, shall be called a "Work Day". Work days may be counted to the nearest

one-half day. A record of work days shall be kept on the job by the Engineer or Inspector.

#### SECTION 109.3 LIMITATIONS OF OPERATIONS

Sidewalk and driveway aprons in residential areas shall be replaced within three (3) work days after it has been made impassable or removed.

Sidewalk, driveways, and drive aprons adjoining multi-family units and business properties shall be replaced within twenty-four (24) hours after being made impassable or removed. This does not eliminate the requirement for maintaining driveway access to multi-family unit and commercial properties at all times as described in Section 107.1 within these Special Provisions.

The Contractor shall properly barricade all work areas until all patching, topsoil, seed and matting work is complete.

#### SECTION 109.14 MOBILIZATION

This contract does not include a separate contract item for Mobilization. All the work herein before prescribed, required and performed will not be separately measured for payment, but will be considered incidental to other items in the contract.

#### SECTION 201 EXCAVATION CUT

The cost of excavating and preparation of subgrade including subbase, backfilling, and disposal of surplus materials shall be incidental to the new sidewalk Bid Items 5-Inch Concrete Sidewalk and 7-Inch Concrete Sidewalk & Drive.

At locations where excavation is required at a depth greater than seven (7) inches for 5-Inch Concrete Sidewalk, the amount over seven inches shall be paid for at the unit price as Excavation Cut and the difference to be backfilled shall be paid for at the unit price as Crushed Stone.

At locations where excavation is required at a depth greater than nine (9) inches for 7-Inch Concrete Sidewalk and Drive, the amount over nine inches shall be paid for at the unit price as Excavation Cut and the difference to be backfilled shall be paid for at the unit price as Crushed Stone.

#### SECTION 210 EROSION CONTROL

Material stored at the project site, for use as backfill materials shall be stored in such a manner that will not result in runoff of stockpiled material into streets or drainage facilities in the event of rain. Excavated materials and imported backfill materials stored on street and sidewalks pavements shall be removed from the street and sidewalk pavements by hand shoveling and brooming at the end of each work day.

#### SECTION 301.8 PROTECTION OF THE CONCRETE

The Contractor shall protect all concrete work subjected to cold weather. Protection of same shall be done in accordance with Madison Standard Specifications. The Contractor shall protect all concrete work against damage or defacement of any kind until it has been accepted by the City. Concrete not acceptable to the Engineer, shall be removed and replaced, or repaired to the satisfaction of the Engineer. All costs pertaining to the above work shall be at the Contractor's expense.

#### SECTION 303 CONCRETE SIDEWALKS, CONCRETE DRIVEWAYS, CONCRETE MOUNTABLE MEDIAN ISLAND NOSE AND STEPS OF CONCRETE MASONRY

Existing concrete, asphalt mixes, or other types of material used to shim raised sidewalks, shall be removed from adjacent sidewalk stones prior to placing new sidewalk.

All debris shall be removed from excavated areas prior to placement of the topsoil, crushed stone, and asphalt material.

Where directed by the Engineer, and in accordance with the requirements of Section 302.2(d) and 303.2(d) of the Standard Specifications, the Contractor shall install expansion joint filler.

#### SECTION 303.2(n) CURB RAMP DETECTABLE WARNING FIELD

#### MATERIALS

This section shall be revised to include The City of Madison shall furnish the Detectable Warning Fields.

The Contractor shall contact City of Madison Engineering Services, 1600 Emil Street, 608-266-4430, during regular business hours, a minimum of one working day in advance to schedule pick-up of the cast iron plates. The Contractor shall pick up the cast iron plates between the hours of 7:30 a.m. and 8:00 a.m.

SECTION 305.2 REMOVE & REPLACE 5 INCH CONCRETE SIDEWALK-SIDEWALK REPLACEMENT PROGRAM; REMOVE & REPLACE 7 INCH CONCRETE SIDEWALK-SIDEWALK REPLACEMENT PROGRAM

#### DESCRIPTION

All sidewalk removed at crosswalks shall be replaced with 7 inches of concrete.

#### METHOD OF MEASUREMENT

Remove & Replace 7 Inch Concrete Sidewalk-Sidewalk Replacement Program shall be measured by the square foot.

#### BASIS OF PAYMENT

All sidewalks removed at crosswalks as provided above shall be paid for at the unit price of Remove & Replace 7 Inch Concrete Sidewalk-Sidewalk Replacement Program.

#### SECTION 402 ASPHALT CONSTRUCTION

Asphalt pavement, installed with this contract, shall conform to all the pertinent requirements of Section 402 of the Standard Specifications except as modified herein.

For temporary sidewalks the mixture shall be installed one (1) inch in compacted thickness and to the width designated in the field by the Engineer. The existing base or foundation shall be leveled and mechanically compacted.

Patching along curb and gutter, driveways, sidewalks, and other areas shall be done at the locations and to dimensions and depths as laid out in the field by the Engineer. Tack coat shall be applied to all adjacent existing concrete and Asphalt surfaces.

The unit price bid for HMA pavement shall include the cost of tack coat materials.

#### BID ITEM 40202 - HMA PAVEMENT 4 LT 58-28 S

#### METHOD OF MEASUREMENT

HMA Pavement 4 LT 58-28 S shall be measured by the area in square yard.

#### BID ITEM 90001 - HIGH EARLY STRENGTH CONCRETE, REMOVE AND REPLACE 7-INCH CONCRETE SIDEWALK - SIDEWALK REPLACEMENT PROGRAM

The Contractor shall use high early strength concrete on driveways and sidewalks in areas designated by the Engineer.

#### BID ITEM 90002 - BUS PAD

#### DESCRIPTION

This item involves the construction of new 5" concrete bus pads at locations specified in these Special Provisions. Additional locations may be added. Madison Metro staff will mark specific bus pad locations on the curb.

#### METHOD OF PAYMENT

Bus Pad shall be measured by the area in square feet.

In cases where sidewalk is required to connect the bus pad to the mainline walk, it shall be paid in square feet under this item.

#### **BASIS OF PAYMENT**

The contact price for Bus Pad, measured as provided above, shall be payment in full for the work as outlined above, including: excavation, disposal of removed material; preparation of subgrade including subbase; for furnishing and placing 5" concrete sidewalk, finishing and protecting; fill, topsoil, seed and matting, and for all labor, tools, equipment and incidentals necessary to complete the work.

1       Arrowpoint         1       Arrowpoint         2       Arrowpoint         1       Arrowpoint         4       Arrowpoint         7       Bautista         7       Bautista         2       Bautista         2       Bautista         2       Bautista         2       Bautista         3       Bautista         4       Bautista         2       Bautista         2       Bautista         2       Bautista         2       Bautista         2       Bautista         2       Bautista         1       Bautista         2       Bautista         1       Bautista         1       Bautista         2       Bautista         3       Bautista         4       Bautista         5	Way Way Way Way Way Way Way Dr Dr Dr Dr Dr Dr Dr Dr Dr Dr Dr Dr Dr	Arrowpoint Way Arrowpoint Way Secret Garden Dr Arrowpoint Way Catalina Pkwy Catalina Pkwy Catalina Pkwy Bautista Dr Eagle Cave Dr Bautista Dr Eagle Cave Dr Bautista Dr Eagle Cave Dr Bautista Dr Sledding Pkwy Bautista Dr Sledding Pkwy Bautista Dr Bautista Dr	28 56 25 25 25 25 25 25 25 80 50 50 100 27 64 25 64 25 64 35 142 50 50 150 50 150 50 50 64 25 50 50 50 50 50 50 50 50 50 5			At alley entrance. Catalina and Bautista corner. Catalina and Bautista corner. median ramps keystone At driveway. At PL 4714, part of 7 total squares. At PL 4710, part of 7 total squares.
2       Arrowpoint         1       Arrowpoint         4       Arrowpoint         7       Bautista         7       Bautista         7       Bautista         2       Bautista         1	Way Way Way Way Dr Dr Dr Dr Dr Dr Dr Dr Dr Dr Dr Dr Dr	Secret Garden Dr Arrowpoint Way Catalina Pkwy Catalina Pkwy Catalina Pkwy Catalina Pkwy Arrowpoint Way Catalina Pkwy Bautista Dr Eagle Cave Dr Bautista Dr Sledding Pkwy Bautista Dr Bautista Dr	25 25 25 25 25 25 25 80 50 50 50 27 64 25 64 25 64 35 142 50 50 50 50 50 50 50 50 50 64 27			Catalina and Bautista corner. Catalina and Bautista corner. median ramps keystone At driveway. At PL 4714, part of 7 total squares.
1       Arrowpoint         1       Arrowpoint         4       Arrowpoint         7       Bautista         7       Bautista         2       Bautista         2       Bautista         2       Bautista         2       Bautista         2       Bautista         2       Bautista         4       Bautista         2       Bautista         1	Way Way Way Way Dr Dr Dr Dr Dr Dr Dr Dr Dr Dr Dr Dr Dr	Arrowpoint Way Arrowpoint Way Catalina Pkwy Catalina Pkwy Catalina Pkwy Arrowpoint Way Catalina Pkwy Bautista Dr Eagle Cave Dr Bautista Dr Sledding Pkwy Bautista Dr Bautista Dr	25 25 25 25 80 50 50 50 27 64 25 64 25 64 35 142 50 50 50 50 50 50 50 50 64 27			Catalina and Bautista corner. Catalina and Bautista corner. median ramps keystone At driveway. At PL 4714, part of 7 total squares.
1       Arrowpoint         4       Arrowpoint         4       Arrowpoint         4       Arrowpoint         4       Arrowpoint         4       Arrowpoint         7       Bautista         7       Bautista         2       Bautista         3       Bautista         4       Bautista         2       Bautista         2       Bautista         2       Bautista         2       Bautista         2       Bautista         1       Bellin	Way Way Way Dr Dr Dr Dr Dr Dr Dr Dr Dr Dr Dr Dr Dr	Arrowpoint Way Catalina Pkwy Catalina Pkwy Catalina Pkwy Arrowpoint Way Catalina Pkwy Bautista Dr Eagle Cave Dr Bautista Dr Sledding Pkwy Bautista Dr Sledding Pkwy Bautista Dr Bautista Dr	25 25 25 25 80 50 50 100 27 64 25 64 25 64 35 142 50 50 150 50 50 50 50 50 27 64 27 64 27 64 27 64 27 64 25 64 27 64 25 64 27 64 25 64 27 64 25 64 27 64 25 64 25 64 25 64 25 64 25 64 25 64 25 64 25 64 25 64 25 64 25 64 25 64 25 64 25 64 25 64 25 64 25 64 25 64 25 50 50 50 50 50 50 50 50 50 5			Catalina and Bautista corner. median ramps keystone At driveway. At PL 4714, part of 7 total squares.
<ul> <li>Arrowpoint</li> <li>Arrowpoint</li> <li>Arrowpoint</li> <li>Arrowpoint</li> <li>Arrowpoint</li> <li>Bautista</li> <li>Bautista<td>Way Way Way Dr Dr Dr Dr Dr Dr Dr Dr Dr Dr Dr Dr Dr</td><td>Catalina Pkwy Catalina Pkwy Catalina Pkwy Arrowpoint Way Catalina Pkwy Bautista Dr Eagle Cave Dr Bautista Dr Sledding Pkwy Bautista Dr Sledding Pkwy Bautista Dr Bautista Dr</td><td>· 25 25 25 80 50 100 27 64 25 64 25 64 25 64 35 142 50 50 50 50 50 50 50 50 64 27</td><td></td><td></td><td>Catalina and Bautista corner. median ramps keystone At driveway. At PL 4714, part of 7 total squares.</td></li></ul>	Way Way Way Dr Dr Dr Dr Dr Dr Dr Dr Dr Dr Dr Dr Dr	Catalina Pkwy Catalina Pkwy Catalina Pkwy Arrowpoint Way Catalina Pkwy Bautista Dr Eagle Cave Dr Bautista Dr Sledding Pkwy Bautista Dr Sledding Pkwy Bautista Dr Bautista Dr	· 25 25 25 80 50 100 27 64 25 64 25 64 25 64 35 142 50 50 50 50 50 50 50 50 64 27			Catalina and Bautista corner. median ramps keystone At driveway. At PL 4714, part of 7 total squares.
<ul> <li>Arrowpoint</li> <li>Arrowpoint</li> <li>Arrowpoint</li> <li>Bautista</li> &lt;</ul>	Way Way Dr Dr Dr Dr Dr Dr Dr Dr Dr Dr Dr Dr Dr	Catalina Pkwy Arrowpoint Way Catalina Pkwy Bautista Dr Eagle Cave Dr Bautista Dr Sledding Pkwy Bautista Dr Sledding Pkwy Bautista Dr Bautista Dr	25 25 80 50 50 100 27 64 25 64 25 64 35 142 50 50 50 50 50 50 50 50 64 27			Catalina and Bautista corner. median ramps keystone At driveway. At PL 4714, part of 7 total squares.
<ul> <li>Arrowpoint</li> <li>Arrowpoint</li> <li>Bautista</li> <li< td=""><td>Way Way Dr Dr Dr Dr Dr Dr Dr Dr Dr Dr Dr Dr Dr</td><td>Arrowpoint Way Catalina Pkwy Bautista Dr Eagle Cave Dr Bautista Dr Bautista Dr Eagle Cave Dr Bautista Dr Bautista Dr Bautista Dr Bautista Dr Bautista Dr Bautista Dr Bautista Dr Bautista Dr Sledding Pkwy Bautista Dr Sledding Pkwy Bautista Dr Bautista Dr</td><td>25 80 50 50 100 27 64 25 64 35 142 50 50 50 50 50 50 64 27</td><td></td><td></td><td>keystone At driveway. At PL 4714, part of 7 total squares.</td></li<></ul>	Way Way Dr Dr Dr Dr Dr Dr Dr Dr Dr Dr Dr Dr Dr	Arrowpoint Way Catalina Pkwy Bautista Dr Eagle Cave Dr Bautista Dr Bautista Dr Eagle Cave Dr Bautista Dr Bautista Dr Bautista Dr Bautista Dr Bautista Dr Bautista Dr Bautista Dr Bautista Dr Sledding Pkwy Bautista Dr Sledding Pkwy Bautista Dr Bautista Dr	25 80 50 50 100 27 64 25 64 35 142 50 50 50 50 50 50 64 27			keystone At driveway. At PL 4714, part of 7 total squares.
7       Bautista         7       Bautista         2       Bautista         0       Bautista         4       Bautista         0       Bautista         2       Bautista         1       Bautista         2       Bautista         1       Bautista         2       Bautista         3       Bautista         4       Bautista         5       Bellingrath         1       Bellingrath <td>Dr Dr Dr Dr Dr Dr Dr Dr Dr Dr Dr Dr Dr D</td> <td>Catalina Pkwy Bautista Dr Eagle Cave Dr Bautista Dr Bautista Dr Eagle Cave Dr Bautista Dr Bautista Dr Bautista Dr Bautista Dr Bautista Dr Bautista Dr Sledding Pkwy Bautista Dr Sledding Pkwy Bautista Dr Bautista Dr</td> <td>50           50           100           27           64           25           64           35           142           50           64           27</td> <td></td> <td></td> <td>keystone At driveway. At PL 4714, part of 7 total squares.</td>	Dr Dr Dr Dr Dr Dr Dr Dr Dr Dr Dr Dr Dr D	Catalina Pkwy Bautista Dr Eagle Cave Dr Bautista Dr Bautista Dr Eagle Cave Dr Bautista Dr Bautista Dr Bautista Dr Bautista Dr Bautista Dr Bautista Dr Sledding Pkwy Bautista Dr Sledding Pkwy Bautista Dr Bautista Dr	50           50           100           27           64           25           64           35           142           50           64           27			keystone At driveway. At PL 4714, part of 7 total squares.
<ul> <li>7 Bautista</li> <li>7 Bautista</li> <li>2 Bautista</li> <li>2 Bautista</li> <li>2 Bautista</li> <li>2 Bautista</li> <li>2 Bautista</li> <li>2 Bautista</li> <li>4 Bautista</li> <li>4 Bautista</li> <li>0 Bautista</li> <li>4 Bautista</li> <li>2 Bautista</li> <li>1 Bautista</li> <li>2 Bellingrath</li> <li>1 Bellingrath</li> <li>3 Bellingrath</li> <li>5 Bellingrath</li> <li>6 Bellingrath</li> </ul>	Dr Dr Dr Dr Dr Dr Dr Dr Dr Dr Dr Dr Dr D	Eagle Cave Dr Bautista Dr Bautista Dr Bautista Dr Eagle Cave Dr Bautista Dr Bautista Dr Bautista Dr Bautista Dr Bautista Dr Bautista Dr Sledding Pkwy Bautista Dr Sledding Pkwy Bautista Dr Bautista Dr	50           100           27           64           25           64           35           142           50           27			At driveway. At PL 4714, part of 7 total squares.
7       Bautista         2       Bautista         2       Bautista         2       Bautista         2       Bautista         2       Bautista         2       Bautista         4       Bautista         4       Bautista         4       Bautista         2       Bautista         1       Bautista         2       Bellingrath         2       Bellingrath         2       Bellingrath         3       Bellingra	Dr Dr Dr Dr Dr Dr Dr Dr Dr Dr Dr Dr Dr D	Bautista Dr Bautista Dr Bautista Dr Eagle Cave Dr Bautista Dr Bautista Dr Bautista Dr Bautista Dr Bautista Dr Bautista Dr Sledding Pkwy Bautista Dr Sledding Pkwy Bautista Dr Bautista Dr	100 27 64 25 64 35 142 50 50 50 50 50 50 50 50 64 27			At driveway. At PL 4714, part of 7 total squares.
2       Bautista         2       Bautista         2       Bautista         2       Bautista         0       Bautista         4       Bautista         4       Bautista         2       Bautista         4       Bautista         2       Bautista         2       Bautista         2       Bautista         2       Bautista         2       Bautista         2       Bautista         1       Bautista         2       Bautista         3       Bautista         4       Bautista         5       Bellingrath         5       Bellingrath         5       Bellingrath         6       Bellingrath	Dr Dr Dr Dr Dr Dr Dr Dr Dr Dr Dr Dr Dr St St St	Bautista Dr Bautista Dr Eagle Cave Dr Bautista Dr Bautista Dr Bautista Dr Bautista Dr Bautista Dr Bautista Dr Sledding Pkwy Bautista Dr Sledding Pkwy Bautista Dr Bautista Dr	27 64 25 64 35 142 50 50 50 50 50 50 50 64 27			At driveway. At PL 4714, part of 7 total squares.
2       Bautista         2       Bautista         2       Bautista         4       Bautista         4       Bautista         4       Bautista         2       Bautista         4       Bautista         2       Bautista         2       Bautista         2       Bautista         2       Bautista         2       Bautista         2       Bautista         1       Balingrath         1       Bellingrath         2       Bellingrath         5       Bellingrath         6       Bellingrath	Dr Dr Dr Dr Dr Dr Dr Dr Dr Dr Dr Dr Dr St St St	Bautista Dr Eagle Cave Dr Bautista Dr Bautista Dr Bautista Dr Bautista Dr Bautista Dr Bautista Dr Sledding Pkwy Bautista Dr Sledding Pkwy Bautista Dr Bautista Dr Bautista Dr Bautista Dr Bautista Dr Bautista Dr Bautista Dr Bautista Dr	64 25 64 35 142 50 50 50 50 50 50 50 64 27			At driveway. At PL 4714, part of 7 total squares.
2       Bautista         2       Bautista         4       Bautista         4       Bautista         4       Bautista         2       Bautista         1       Bellingrath         2       Bellingrath         2       Bellingrath         5       Bellingrath	Dr Dr Dr Dr Dr Dr Dr Dr Dr Dr Dr Dr St St St	Eagle Cave Dr Bautista Dr Bautista Dr Bautista Dr Bautista Dr Bautista Dr Bautista Dr Sledding Pkwy Bautista Dr Sledding Pkwy Bautista Dr Bautista Dr Bautista Dr Bautista Dr Bautista Dr Bautista Dr Bautista Dr Bautista Dr	25 64 35 142 50 50 50 50 50 50 50 64 27			At PL 4714, part of 7 total squares.
2       Bautista         0       Bautista         4       Bautista         4       Bautista         2       Bautista         1       Bautista         1       Bautista         1       Bautista         1       Bautista         1       Bautista         2       Bellingrath         2       Bellingrath         1       Bellingrath         2       Bellingrath	Dr Dr Dr Dr Dr Dr Dr Dr Dr Dr Dr Dr St St St St	Bautista Dr Bautista Dr Bautista Dr Bautista Dr Bautista Dr Bautista Dr Sledding Pkwy Bautista Dr Bautista Dr Bautista Dr Bautista Dr Bautista Dr Bautista Dr Bautista Dr Bautista Dr	64 35 142 50 50 150 50 50 50 50 50 64 27			At PL 4714, part of 7 total squares.
0 Bautista 4 Bautista 4 Bautista 5 Bautista 2 Bautista 2 Bautista 2 Bautista 2 Bautista 2 Bautista 1 Bautista 1 Bautista 1 Bautista 0 Bellingrath 2 Bellingrath 3 Bellingrath 5 Bellingrath 4 Bautista 1 Bautista 9 Bautista 1 Bautista 9 Bautista 1 Bautista 9 Baut	Dr Dr Dr Dr Dr Dr Dr Dr Dr Dr Dr St St St St	Bautista Dr Bautista Dr Bautista Dr Bautista Dr Bautista Dr Sledding Pkwy Bautista Dr Bautista Dr Bautista Dr Bautista Dr Bautista Dr Bautista Dr Bautista Dr Bautista Dr	35 142 50 50 150 50 50 50 50 64 27			
4 Bautista 0 Bautista 4 Bautista 2 Bautista 2 Bautista 2 Bautista 2 Bautista 1 Bautista 1 Bautista 1 Bautista 1 Bautista 0 Bellingrath 2 Bellingrath 3 Bellingrath 5 Bellingrath 4 Ballingrath 5 Bellingrath	Dr Dr Dr Dr Dr Dr Dr Dr Dr Dr St St St St	Bautista Dr Bautista Dr Bautista Dr Sledding Pkwy Bautista Dr Sledding Pkwy Bautista Dr Bautista Dr Bautista Dr Bautista Dr Bautista Dr Bautista Dr	50 50 150 50 50 50 50 64 27			At PL 4710, part of 7 total squares.
0 Bautista 4 Bautista 2 Bautista 2 Bautista 2 Bautista 2 Bautista 1 Bautista 1 Bautista 1 Bautista 1 Bautista 0 Bellingrath 2 Bellingrath 3 Bellingrath 5 Bellingrath 6 Bellingrath	Dr Dr Dr Dr Dr Dr Dr Dr Dr St St St St	Bautista Dr Bautista Dr Sledding Pkwy Bautista Dr Sledding Pkwy Bautista Dr Bautista Dr Bautista Dr Bautista Dr Bautista Dr Bautista Dr	50 150 50 50 50 50 64 27			
4 Bautista 2 Bautista 2 Bautista 2 Bautista 2 Bautista 1 Bautista 1 Bautista 1 Bautista 1 Bautista 0 Bellingrath 2 Bellingrath 1 Bellingrath 5 Bellingrath 6 Bellingrath	Dr Dr Dr Dr Dr Dr Dr Dr St St St St	Bautista Dr Sledding Pkwy Bautista Dr Sledding Pkwy Bautista Dr Bautista Dr Bautista Dr Bautista Dr Bautista Dr Bellingrath St	150 50 50 50 50 64 27			
2 Bautista 2 Bautista 2 Bautista 2 Bautista 1 Bautista 1 Bautista 1 Bautista 1 Bautista 0 Bellingrath 2 Bellingrath 1 Bellingrath 5 Bellingrath 6 Bellingrath	Dr Dr Dr Dr Dr Dr Dr St St St St	Sledding Pkwy Bautista Dr Sledding Pkwy Bautista Dr Bautista Dr Bautista Dr Bautista Dr Bautista Dr Bellingrath St	50 50 50 50 64 27			
2 Bautista 2 Bautista 2 Bautista 1 Bautista 1 Bautista 1 Bautista 1 Bautista 0 Bellingrath 2 Bellingrath 1 Bellingrath 2 Bellingrath 5 Bellingrath 6 Bellingrath	Dr Dr Dr Dr Dr Dr St St St St St	Bautista Dr Sledding Pkwy Bautista Dr Bautista Dr Bautista Dr Bautista Dr Bautista Dr Bellingrath St	50 50 50 64 27			· · · · · · · · · · · · · · · · · · ·
2 Bautista 2 Bautista 1 Bautista 1 Bautista 1 Bautista 0 Bellingrath 2 Bellingrath 1 Bellingrath 2 Bellingrath 5 Bellingrath 6 Bellingrath	Dr Dr Dr Dr Dr St St St St St	Sledding Pkwy Bautista Dr Bautista Dr Bautista Dr Bautista Dr Bellingrath St	50 50 64 27	 	1	t i i i i i i i i i i i i i i i i i i i
2 Bautista 1 Bautista 1 Bautista 1 Bautista 0 Bellingrath 2 Bellingrath 1 Bellingrath 3 Bellingrath 5 Bellingrath 6 Bellingrath	Dr Dr Dr Dr St St St St St	Bautista Dr Bautista Dr Bautista Dr Bautista Dr Bellingrath St	50 64 27	+		
1       Bautista         1       Bautista         1       Bautista         0       Bellingrath         2       Bellingrath         1       Bellingrath         1       Bellingrath         2       Bellingrath         3       Bellingrath         4       Bellingrath         5       Bellingrath         6       Bellingrath	Dr Dr Dr St St St St St	Bautista Dr Bautista Dr Bautista Dr Bellingrath St	64 27			
1       Bautista         1       Bautista         0       Bellingrath         2       Bellingrath         1       Bellingrath         1       Bellingrath         2       Bellingrath         3       Bellingrath         4       Bellingrath         5       Bellingrath         6       Bellingrath	Dr Dr St St St St St	Bautista Dr Bautista Dr Bellíngrath St	27			
0 Bellingrath 2 Bellingrath 1 Bellingrath 1 Bellingrath 2 Bellingrath 5 Bellingrath 6 Bellingrath	St St St St	Bellingrath St	C.4			keystone
2 Bellingrath 1 Bellingrath 1 Bellingrath 2 Bellingrath 5 Bellingrath 6 Bellingrath	St St St		64			······································
1 Bellingrath 1 Bellingrath 2 Bellingrath 5 Bellingrath 6 Bellingrath	St St	Bellingrath St	50			
1 Bellingrath 2 Bellingrath 5 Bellingrath 6 Bellingrath	St		50 25			
2 Bellingrath 5 Bellingrath 6 Bellingrath		Bellingrath St Eagle Cave Dr	25			
5 Bellingrath 6 Bellingrath	-01	Bellingrath St	50			
6 Bellingrath	St	Bellingrath St	25			
C D III	St	Schutte Dr	25			
6 Bellingrath	St	Bellingrath St	25			
4 Bellingrath	St	Schutte Dr	25			
4 Bellingrath	St	Bellingrath St	25			
5 Bellingrath 8 Bellingrath	St St	Bellingrath St Bellingrath St	50 25			
8 Bellingrath 8 Bellingrath	St	Bellingrath St	25			1
9 Bellingrath	St	P. 11. 11. C)	25			
9 Bellingrath	St	Bellingrath St	25			
1 Bliss S	t	Bliss St	100			At driveway.
0 Brandenburg	Way	Brandenburg Way	20			At PL 5154, part of 3 total squares.
4 Brandenburg	Way					At PL 5150, part of 3 total squares.
						At PL 4705 Freese, part of 6 total squares.
······						At PL 5220, part of 4 total squares.
						At PL 5214, part of 4 total squares.
9 Brandenburg	Way	Brandenburg Way	50			At PL 5233, part of 2 total squares.
9 Brandenburg	Way	Brandenburg Way	25			At driveway.
2 Brandenburg	Way	Brandenburg Way	25			At driveway.
3 Brandenburg	Way	Brandenburg Way	7			At PL 5229, part of 2 total squares.
8 Brandenburg	Way	Brandenburg Way				At PL 5252, part of 2 total squares.
						At PL 5248, part of 2 total squares.
						At driveway.
						Lost Creek Park, frontage on Hey Jude.
						ווייין אין אין אין אין אין אין אין אין אין
		······	50			
1 E Buckeye	Rd	E Buckeye Rd	64			
1 E Buckeye	Rd	E Buckeye Rd	160			At Buckeye bridge deck
		Marsh Rd	175			Possible SAS adjust. Frontage of 4801 Marsh. Siggel Grove Condos.
		Dustin Ln		24		waterway
		Marsh Rd	75			Possible SAS adjust. Frontage of 4811 and 4813 Marsh. Siggel Grove Condos.
						At driveway, frontage of 4808 Dustin. Siggel Grove Condos.
2 Calico	Jr	Dustin Lh	100	I		Ву 4820
	Bellingrath       Bliss       Brandenburg       Calico       Calico       Calico	Bellingrath     St       Bliss     St       Brandenburg     Way       Brandenburg     Randenburg	Bellingrath     St     Bellingrath St       Bliss     St     Bliss St       Brandenburg     Way     Brandenburg Way       Brandenburg     Way     Brandenburg Way       Brandenburg     Way     Freese Ln       Brandenburg     Way     Freese Ln       Brandenburg     Way     Brandenburg Way       Brandenburg     Way     Brandenburg Way	BellingrathStBellingrath St25BlissStBliss St100DBrandenburgWayBrandenburg Way20BrandenburgWayBrandenburg Way20BrandenburgWayBrandenburg Way55BrandenburgWayFreese In135BrandenburgWayFreese In25BrandenburgWayBrandenburg Way25BrandenburgWayBrandenburg Way67DBrandenburgWayBrandenburg Way25BrandenburgWayBrandenburg Way25DBrandenburgWayBrandenburg Way25BrandenburgWayBrandenburg Way25BrandenburgWayBrandenburg Way25BrandenburgWayBrandenburg Way25BrandenburgWayBrandenburg Way25BrandenburgWayBrandenburg Way20BrandenburgWayBrandenburg Way <td>BellingrathStBellingrath St25BlissStBliss St100BrandenburgWayBrandenburg Way20BrandenburgWayBrandenburg Way55BrandenburgWayFreese Ln135BrandenburgWayFreese Ln25BrandenburgWayBrandenburg Way25BrandenburgWayBrandenburg Way67BrandenburgWayBrandenburg Way67BrandenburgWayBrandenburg Way25BrandenburgWayBrandenburg Way50BrandenburgWayBrandenburg Way25BrandenburgWayBrandenburg Way25BrandenburgWayBrandenburg Way25BrandenburgWayBrandenburg Way25BrandenburgWayBrandenburg Way25BrandenburgWayBrandenburg Way25BrandenburgWayBrandenburg Way20BrandenburgWayBrandenburg Way31BrandenburgWayBrandenburg Way20BrandenburgWayBrandenburg Way20BrandenburgWayBrandenburg Way20BrandenburgWayBrandenburg Way20BrandenburgWayBrandenburg Way20BrandenburgWayBrandenburg Way20BrandenburgWayBrandenburg Way20BrandenburgWayBrandenburg Way20Bran</td> <td>BellingrathStBellingrath St25BlissStBliss St100BrandenburgWayBrandenburg Way20BrandenburgWayBrandenburg Way55BrandenburgWayFreese Ln135BrandenburgWayFreese Ln135BrandenburgWayFreese Ln25BrandenburgWayBrandenburg Way25BrandenburgWayBrandenburg Way67BrandenburgWayBrandenburg Way25BrandenburgWayBrandenburg Way50BrandenburgWayBrandenburg Way25BrandenburgWayBrandenburg Way25BrandenburgWayBrandenburg Way25BrandenburgWayBrandenburg Way25BrandenburgWayBrandenburg Way25BrandenburgWayBrandenburg Way25BrandenburgWayBrandenburg Way25BrandenburgWayBrandenburg Way20BrandenburgWayBrandenburg Way20BrandenburgWayBrandenburg Way20BrandenburgWayBrandenburg Way20BrandenburgWayBrandenburg Way20BrandenburgWayBrandenburg Way20BrandenburgWayBrandenburg Way20BrandenburgWayBrandenburg Way20BrandenburgWayBrandenburg Way20Brandenbu</td>	BellingrathStBellingrath St25BlissStBliss St100BrandenburgWayBrandenburg Way20BrandenburgWayBrandenburg Way55BrandenburgWayFreese Ln135BrandenburgWayFreese Ln25BrandenburgWayBrandenburg Way25BrandenburgWayBrandenburg Way67BrandenburgWayBrandenburg Way67BrandenburgWayBrandenburg Way25BrandenburgWayBrandenburg Way50BrandenburgWayBrandenburg Way25BrandenburgWayBrandenburg Way25BrandenburgWayBrandenburg Way25BrandenburgWayBrandenburg Way25BrandenburgWayBrandenburg Way25BrandenburgWayBrandenburg Way25BrandenburgWayBrandenburg Way20BrandenburgWayBrandenburg Way31BrandenburgWayBrandenburg Way20BrandenburgWayBrandenburg Way20BrandenburgWayBrandenburg Way20BrandenburgWayBrandenburg Way20BrandenburgWayBrandenburg Way20BrandenburgWayBrandenburg Way20BrandenburgWayBrandenburg Way20BrandenburgWayBrandenburg Way20Bran	BellingrathStBellingrath St25BlissStBliss St100BrandenburgWayBrandenburg Way20BrandenburgWayBrandenburg Way55BrandenburgWayFreese Ln135BrandenburgWayFreese Ln135BrandenburgWayFreese Ln25BrandenburgWayBrandenburg Way25BrandenburgWayBrandenburg Way67BrandenburgWayBrandenburg Way25BrandenburgWayBrandenburg Way50BrandenburgWayBrandenburg Way25BrandenburgWayBrandenburg Way25BrandenburgWayBrandenburg Way25BrandenburgWayBrandenburg Way25BrandenburgWayBrandenburg Way25BrandenburgWayBrandenburg Way25BrandenburgWayBrandenburg Way25BrandenburgWayBrandenburg Way20BrandenburgWayBrandenburg Way20BrandenburgWayBrandenburg Way20BrandenburgWayBrandenburg Way20BrandenburgWayBrandenburg Way20BrandenburgWayBrandenburg Way20BrandenburgWayBrandenburg Way20BrandenburgWayBrandenburg Way20BrandenburgWayBrandenburg Way20Brandenbu

1				Distr	ict 16 Sidev Contract #	•	5
Ward	Address	5	Frontage	Remove & Replace Sidewalk (SF)	New Sidewalk (SF)	Bus Pads (SF)	Comments
001	5502 Calico	Dr	Dustin Ln	50			Frontage of 4802 Dustin. Siggel Grove Condos.
001	5505 Calico	Dr	Calico Dr	30			At driveway 5523 frontage. Siggel Grove Condos.
001	5505 Calico	Dr	Marsh Rd	132			
001	5518 Calico	Dr	Splint Rd	30		ļ	At driveway, frontage of 4820 Splint. Siggel Grove Condos.
001	5525 Calico	Dr	Marsh Rd	422	24		waterway
001	5525 Calico 5525 Calico	Dr Dr	Marsh Rd Calico Dr	133			
001	5525 Calico	Dr	Calico Dr	64			
001	5602 Calico	Dr ·	Calico Dr	156			
	6001 Canyon	Pkwy	Siggelkow Run	64			
	6001 Canyon	Pkwy	Siggelkow Run	27			keystone
001	6001 Canyon	Pkwy	Siggelkow Run	64			<u> </u>
001	6001 6	<u>_</u>	C				Ramp at frontage of 6059 Canyon at Bautista intersection. Villas at Secret
001	6001 Canyon	Pkwy	Canyon Pkwy	50			Places Condos.
001	6026 Canyon	Pkwy	Bautista Dr	50			Ramp at NW corner of Canyon and Bautista intersection.
001	6026 Canyon	Pkwy	Canyon Pkwy	50			Ramp at NW corner of Canyon and Bautista Intersection.
	6102 Canyon	Pkwy	Canyon Pkwy	64			
	6102 Canyon	Pkwy	Canyon Pkwy	64			
	6102 Canyon	Pkwy	Canyon Pkwy	53			
	6243 Canyon	Pkwy	Catalina Pkwy	25			
	6243 Canyon	Pkwy	Canyon Pkwy	25			
	6301 Canyon 6301 Canyon	Pkwy	Canyon Pkwy	25 25			
	4422 Catalina	Pkwy Pkwy	Canyon Pkwy Catalina Pkwy	100			
	4425 Catalina	Pkwy	Catalina Pkwy	30			רסות סטמסר ווסותage סוד ווסומר זותפי טו כמנמותם שפנשפניו שפנופר שמועפר מחת הפט
	4502 Catalina	Pkwy	Catalina Pkwy	25			<b>Dava</b>
	4502 Catalina	Pkwy	Catalina Pkwy	25			
	4610 Catalina	Pkwy	Eagle Cave Dr		21		Waterway at outlot frontage, across from 6141 Eagle Cave.
	4832 Catalina	Pkwy	Catalina Pkwy	25			
001	4832 Catalina	Pkwy	Canyon Pkwy	25			
001	5401 Day Tripper	Dr	Day Tripper Dr	25			
001	5402 Day Tripper	Dr	Hey Jude Ln	62			At PL 5401 Penny, part of 4 total squares.
	5402 Day Tripper	Dr	Day Tripper Dr	100			
	2 Deschamp	Ct	Star Spangled Trl	50			
	4702 Dream	Ln	Dream Ln	100			
	4710 Dream		Dream Ln	25			- 
	4714 Dream		Dream Ln	25			
	4837 Dream 4838 Dream	 	Rankin Rd Calico Dr	100 156			a a construit a
	4901 Dream	 Ln	Dream Ln	64			
	4901 Dream	Ln	Dream Ln	64			<u> </u>
	4902 Dream	 	Siggelkow Rd	64			
001	4706 Dustin	Ln	Dustin Ln	30			
	6002 Eagle Cave	Dr	Bellingrath St	25			
001	6002 Eagle Cave	Dr	Eagle Cave Dr	25			
	6024 Eagle Cave	Dr	Eagle Cave Dr	50			
	6102 Eagle Cave	Dr	Eagle Cave Dr	50			· · · · · · · · · · · · · · · · · · ·
	6102 Eagle Cave	Dr	Secret Garden Dr	50			
	6121 Eagle Cave	Dr	Eagle Cave Dr	50			
	6121 Eagle Cave	Dr	Bautista Dr	50			
	6122 Eagle Cave	Dr	Bautista Dr	50			
	6122 Eagle Cave 1 Eagle Summit	Dr Ct	Eagle Cave Dr Eagle Summit Ct	50 50		<u></u>	Yesterday Drive Condos.
	1 Eagle Summit	 Ct	Eagle Summit Ct	85			resceruay Drive Cultuus.
	1 Eagle Summit	Ct	Eagle Summit Ct	25	<u> </u>		At commercial driveway.
	5031 Eagles Perch	Dr	Eagles Perch Dr	25			
	4814 Freedom Ring	Rd	Freedom Ring Rd	80			
	4814 Freedom Ring	Rd	Siggelkow Rd	80			
	4814 Freedom Ring	Rd	Freedom Ring Rd	64			
001	4705 Freese	Ln	Freese Ln	12 .			At driveway. At PL 5201 Brandenburg, part of 6 total squares.
	4715 Freese	Ln	Freese Ln	30			Broken water valve in sidewalk.
	4807 Freese	Ln	Freese Ln	25 · ·			At commercial driveway. 1' x 1' asphalt repair. Oak Glen Condos.
	4807 Freese	Ln	Freese Ln	30		/	At commercial driveway. 1' x 5' asphalt repair. Oak Glen Condos.
	1 Glory Ct		Valor Way	25			a de la companya de l A companya de la comp
001			la .a -				
001 001	5015 Great Gray	Dr	Great Gray Dr		21		Waterway.
001 001 001	5015 Great Gray 5126 Great Gray	Dr	Great Gray Dr	55	21		Waterway. At driveway 5130.
001 001 001 001	5015 Great Gray			55 25 50	21		

	1			T	Contract #	1	·
Ward	Address		Frontage	Remove & Replace Sidewalk (SF)	New Sidewalk (SF)	Bus Pads (SF)	Comments
001			Hey Jude Ln	75			
001			Marsh Rd	100	21		Waterway on Marsh behind 4330/4326 Honeypie.
001	4406 Honeypie D 5429 Imagine St		Honeypie Dr magine St	100 30			At driveway.
001	3841 Kipp St		Kipp St	30			
001	3841 Kipp St		<ipp st<="" td=""><td>25</td><td></td><td></td><td>At commercial driveway.</td></ipp>	25			At commercial driveway.
001	3841 Kipp St		<ipp st<="" td=""><td>30</td><td></td><td></td><td>At commercial driveway.</td></ipp>	30			At commercial driveway.
001	3760 Marsh Rd	A N	Marsh Rd	25			Top of ramp.
001	1 Matson Ct	E	Bellingrath St	25			
	1 Matson Ct		Matson Ct	25			· · · · · · · · · · · · · · · · · · ·
001	6334 Millpond R		Villpond Rd	100			
201			Marsh Rd	59			pl@4101, 4 stones total
001 001			Marsh Rd Dwl Creek Dr	59 100			pl@4035
001			Dwl Creek Dr	30			At commercial driveway.
01		1	Dwl Creek Dr	125			
01			Eagle Summit Ct	25			At commercial driveway.
01			Eagle Summit Ct	25			At commercial driveway.
01	6101 Pacific Crest R	Rd F	Pacific Crest Rd	50			
01			Bautista Dr	- 50			
01			Pacific Crest Rd	50			
01			Bautista Dr	50			
001	5401 Penny Ln		Hey Jude Ln Savannah Rd	34 100			At PL 5402 Day Tripper, part of 4 total squares.
001	· · · · · · · · · · · · · · · · · · ·		Savannan Ro Savannah Rd	100			
01	4534 Secret Garden		Catalina Pkwy	25			
01	4534 Secret Garden		Catalina Pkwy	25			
001	4534 Secret Garden		Catalina Pkwy	25			
001	4701 Secret Garden		Eagle Cave Dr	50			
01	4701 Secret Garden	Dr E	Eagle Cave Dr	50			
01	4701 Secret Garden	Dr S	Secret Garden Dr	50			
001	4702 Secret Garden	Dr S	Secret Garden Dr	64			
001	4702 Secret Garden	Dr S	Secret Garden Dr	64			
001	4702 Secret Garden		Secret Garden Dr	27			keystone
001	4751 Secret Garden		Secret Garden Dr	27			keystone
001 001	4751 Secret Garden 4751 Secret Garden		Secret Garden Dr Secret Garden Dr	64 64			
001	4751 Secret Garden		Secret Garden Dr	64			
001	4752 Secret Garden		Secret Garden Dr	64			
001	4752 Secret Garden		Secret Garden Dr	27			keystone
001			Siggelkow Rd	85			
001		₹d S	Siggelkow Rd		24		waterway
			Siggelkow Run	59			
001			Siggelkow Run	80			
001			Siggelkow Run	64			
001			Bautista Dr	50			Ramp to walkway between 4816 Bautista and 6055 Sledding.
001			Sledding Pkwy	50			Ramp at park, west of 6025 Sledding, at Secret Garden intersection.
01 001			Canyon Pkwy Canyon Pkwy	64 64			city park
01			Janyon Pkwy Sledding Pkwy	25			Ramp at park, across from Bellingrath.
01			Sledding Pkwy	25			Ramp at park, across from Bellingrath.
01	· · · · · · · · · · · · · · · · · · ·		Sledding Pkwy	50			
001			Sledding Pkwy	50			
001			Bautista Dr	50			
001	6102 Sledding Pk	kwy S	Sledding Pkwy	50			
001			Bautista Dr	50			
01			Bautista Dr	50			Ramp to walkway between 4807 and 4815 Bautista.
01	4705 Splint Rd		Splint Rd	25			
01			Star Spangled Trl	30	24		webenuev post to 5264 Drost to 5264
01			Brandenburg Way	25	24		waterway, next to 5264 Brandenburg Way
01			Brandenburg Way	25 25			Frontage of outlot next to 5264 Brandenburg. Outlot south of Tradewinds and Dutch Mill corner.
001		i	Fradewinds Pkwy	100			outor south of madewinds and outon Mill corner.
001 001			Fradewinds Pkwy	30			At commercial driveway.
01			Fradewinds Pkwy	75			Vacant lot at SW corner Tradewinds and Galleon.
001			Fradewinds Pkwy	60		(	
001			Fradewinds Pkwy	4			Corner of ramp.
001			Fradewinds Pkwy	125			
001			Fradewinds Pkwy	55			

3 . ·

					Distr	ict 16 Sidev Contract #	-	S .
Vard		Address		Frontage	Remove & Replace Sidewalk (SF)	New Sidewalk (SF)	Bus Pads (SF)	Comments
001	4802 4802	Tradewinds Tradewinds	Pkwy Pkwy	Tradewinds Pkwy Tradewinds Pkwy	25			At commercial driveway.
001		Tradewinds	Pkwy	Tradewinds Pkwy	50			Vacant lot next to FGS Restoration.
001	4846	Tradewinds	Pkwy	Tradewinds Pkwy	85			Vacant lot east of 4802.
001	5002	Tradewinds	Pkwy	Tradewinds Pkwy	55	·		Vacant lot.
001	5026	Tradewinds	Pkwy	Tradewinds Pkwy	25			Vacant lot.
001	5027 5027	Tradewinds Tradewinds	Pkwy Pkwy	Tradewinds Pkwy Tradewinds Pkwy	75	21		Vacant lot.
001		Tradewinds	Pkwy	Tradewinds Pkwy	·····	21	<u> </u>	Waterway,
001	5128	Tradewinds	Pkwy	Agriculture Dr	25			By 12 & 18 bridge, east side.
001		Tradewinds	Pkwy	Agriculture Dr	225			By 12/18 bridge deck, west side
001		Tradewinds	Pkwy	Agriculture Dr	225			By 12/18 bridge deck, East side
001		Tradewinds Tradewinds	Pkwy Pkwy	Agriculture Dr Agriculture Dr	27 27			east side of Agriculture east side of agriculture
001		Tradewinds		Agriculture Dr	27			
001	5152	Tradewinds	Pkwy	Tradewinds Pkwy	50			Vacant lot.
001		Tradewinds	Pkwy	Tradewinds Pkwy	25			Vacant lot.
001		Treichel	St	Brandenburg Way	100			At drivouov
001	·	Treichel Treichel	St	Treichel St Treichel St	25 25			At drivewayAt driveway.
001		Treichel	St	Treichel St	100			
001	4652	Treichel	St	Treichel St	12			Private walk behind sidewqalk being removed
001		Unity	Way	Unity Way	176			@dw
001	5135		Way	Unity Way	25			
001	1 Val 1 Val			Valor Way Valor Way	25 25			
	1 Val	······		Valor Cir	25			
001	2 Val			Valor Cir	25			
001	4301		Way	Valor Way	75			
001		Valor	Way	Crested Owl Ln	35	21		Waterway.
		Valor Valor	 Way	Valor Way Valor Way	25 50			0.00 m − 1.000 − 1.000 − 1.000 − − − − − − − − − − − − − − − − − −
		Valor	Way Way	Valor Way	25			
		Valor	Way	Valor Way	75			
		Valor	Way	Valor Way	25			
		Valor	Way	Valor Way	50			Frontage across from 4739.
		Valor Valor	Way Way	Valor Way Valor Way	30	21		At alley entrance. Waterway.
	5217			Owl Creek Dr	50			At commercial driveway.
		Voges	Rd	Voges Rd	75			
		Voges	Rd	Owl Creek Dr		21		Waterway.
		Voges	Rd	Voges Rd		21		Waterway.
		Voges Voges	Rd . Rd	Voges Rd Voges Rd	25 100			Possible SAS adjust.
		Voges Voges		Marsh Rd	50			י טאושי שרש מעועבני
		Windmill	Way	Windmill Way	25			
		Windmill	Way	Bautista Dr	50			
		Windmill		Windmill Way	25			M (stanuos)
		Yesterday Yesterday		Hey Jude Ln Yesterday Dr	75	21		Waterway.
		Yesterday	Dr	Honeypie Dr	50			
		Yesterday		Yesterday Dr	169			
		Yesterday	Dr	Marsh Rd	25			
		Yesterday	Dr .	Marsh Rd	150			Width changes from 5' to 6'
		Yesterday Advance		Marsh Rd Advance Rd		21		Waterway. (P4)-E SIDE OF ADVANCE RD, S OF HELGESEN RD-RAMP, CURB, BUS PAD
		Advance		Advance Rd				(P4)-E SIDE OF ADVANCE RD, S OF HELGESEN RD-RAMP, CURB, BUS PAD (P4)-E SIDE OF ADVANCE RD, S OF HELGESEN RD-RAMP, CURB, BUS PAD
		Advance		Helgesen Dr				(P3)-S SIDE OF HELGESEN RD, W OF ADVANCE RD-RAMP, BUS PAD
		Advance		Helgesen Dr			80	(P3)-S SIDE OF HELGESEN RD, W OF ADVANCE RD-RAMP, CURB, BUS PAD
02	2501	Advance	Rd	Pflaum Rd			300	(Q1)-S SIDE OF PFLAUM RD, E OF ADVANCE RD-RAMP, CURB, SIDEWALK,BUS PAD
		Advance		Pflaum Rd			80	(Q1)-S SIDE OF PFLAUM RD, E OF ADVANCE RD-RAMP, CURB, SIDEWALK,BUS PAD (P2)-W SIDE OF AGRICULTURE DR. S OF PELALIM RD- BUS BAD ONLY
		Agriculture Agriculture		Agriculture Dr Pflaum Rd		21		(R2)-W SIDE OF AGRICULTURE DR, S OF PFLAUM RD- BUS PAD ONLY Waterway. State property non assess.
		Agriculture		Agriculture Dr	50			Utility manhole. State property non assess.
102 I		Agriculture		Agriculture Dr		21		Waterway.
		8	Dr	Pflaum Rd	135		/	At commercial driveway. State property non assess.
002 002	2601 /	Agriculture		Agriculture Dr			100 (	(R1)- E SIDE OF AGRICULTURE DR, N OF DAIRY DR- BUS PAD ONLY

District 16 Sidewalk Repairs Contract #8074										
Ward		Addres	s	Frontage	Remove & Replace Sidewalk (SF)	New Sidewalk (SF)	Bus Pads (SF)	Comments		
002	2601	Agriculture	Dr	Pflaum Rd	30			State property non assess.		
002		Agriculture	Dr	Agriculture Dr	160			· ·		
002		Agriculture	Dr	Dairy Dr		24	L	waterway		
002	2702	Agriculture	Dr	Agriculture Dr	59			@dw 7"		
002	2702	Agriculture	Dr	Dairy Dr		24	ļ	waterway		
002	2702	Agriculture	Dr	Agriculture Dr	169	'	. 			
002	2742	Agriculture	Dr	Agriculture Dr	130			· · · · · · · · · · · · · · · · · · ·		
002		Agriculture	Dr	World Dairy Dr	27	'				
002		Agriculture	Dr	World Dairy Dr	27	'	'	@dw 7"		
002	2830 2902	Agriculture Agriculture	Dr Dr	World Dairy Dr World Dairy Dr	135 160	<u>+</u>		fill in terrace with 7" concrete next to ramp		
002		Agriculture	Dr	World Dairy Dr	27	───┘	<sup>1</sup>			
002		Agriculture	Dr	World Dairy Dr	27	<u>├</u> ────┘	<sup>1</sup>	@dw 7"		
002		Agriculture	Dr	Agriculture Dr			300	(S2)-W SIDE OF AGRICULTURE DR, S OF FEMRITE DR-RAMP, CURB, SIDEWALK, BUS PAD		
002	3322	Agriculture	Dr	Agriculture Dr	225	+		By 12/18 bridge deck		
002	3322	Agriculture	Dr	Agriculture Dr	130	+		At commercial driveway.		
002	3322	Agriculture	Dr	Agriculture Dr	105			At commercial driveway.		
002		Agriculture	Dr	Agriculture Dr				(S2)-W SIDE OF AGRICULTURE DR, S OF FEMRITE DR-RAMP, CURB, SIDEWALK, BUS PAD		
002	3331	Agriculture	Dr	Agriculture Dr	107	<u>├</u> ───┦		@dw 7" Dupont		
002		Agriculture	Dr	Agriculture Dr	225	1		By 12/18 bridge deck		
002		Agriculture	Dr	Agriculture Dr	27			by 12/18 bridge		
002		Blazing Star	Dr	Blazing Star Dr	32	1+		@dw 7"		
002	5018	Blazing Star	Dr	Blazing Star Dr	107					
002	5034	Blazing Star	Dr	Dairy Dr	27	1				
002	4702 E	Broadway		E Broadway		24		waterway		
002	5301	Camden	Rd	Pflaum Rd	156					
002	5301	Camden	Rd	Camden Rd	25	ļ7	ļ			
002	5502	Camden	Rd	Camden Rd	25	ļ	ļ			
02		Dairy	Dr	Dairy Dr	27	ļ	ļ'	@dw 7"		
02		Dairy	Dr	Dairy Dr	160	<u> </u> ]	<b>├</b> ────'	@dw 7"		
02		Dairy	Dr	Dairy Dr	85	Į]	<u>├</u> '			
02	2802 2802	Dairy Dairy	Dr Dr	Dairy Dr	80	Įl	└──── <sup>」</sup>			
002 002	2802	Dairy Dairy	Dr Dr	Dairy Dr Daniels St		24	/	waterway		
002	ł	Dairy	Dr	Daniels St	53	24	l			
002		Dairy	Dr	Dairy Dr	169	<u>├</u>	[]			
002	2902	Dairy	Dr	Dairy Dr	27	+				
002	2902	Dairy	Dr	Daniels St	53	· · · · · · · · · · · · · · · · · · ·	[]			
002	2902	Dairy	Dr	Daniels St	100	+	1	top half of ramp		
002		Dairy	Dr	Daniels St	160			@dw 7"		
002		Dairy	Dr	Dairy Dr	27					
002		Dairy	Dr	Dairy Dr	169		T			
002		Dairy	Dr	Dairy Dr	25		ļ	At commercial driveway.		
002		Dairy	Dr	Dairy Dr	50	<b></b> ]	ļ			
002		Dairy	Dr	Dairy Dr	25	Į	ا <mark>را</mark>	At commercial driveway.		
002		Dairy	Dr	Blazing Star Dr	27	<u> </u>	J]			
002		Dairy	Dr	Blazing Star Dr	+	24		Waterway		
002		Dairy	Dr .	Prairie Dock Dr	64			Remove ramp & replace with topsoil, +12' Full curb head		
002 002		Dairy Dairy	Dr · Dr	Prairie Dock Dr Blazing Star Dr	53	24	1	waterway,Church @dw 7"		
002		Dairy Dairy	Dr	Blazing Star Dr Blazing Star Dr	27	<b> </b>	I			
002		Dairy	Dr	Dairy Dr	27		ļļ			
002		Dairy	Dr	Dairy Dr Dairy Dr	27	<u>├</u>	·	······································		
02		Dairy	Dr	Femrite Dr		24		waterway		
02		Daniels	St	Daniels St	53		·			
002		Daniels	St	Daniels St	80					
02		Douglas	Trl	Camden Rd	25	<b></b> †	, <del> </del>	·		
02		Douglas	Trl	Camden Rd	25					
002		Dutch Mill	Rd	Dutch Mill Rd			100	(T2)- S SIDE OF DUTCH MILL RD, W OF ELLESTAD DR- RAMP, CURB, SIDEWALK		
002	4621	Dutch Mill	Rd	Dutch Mill Rd				(T2)- S SIDE OF DUTCH MILL RD, W OF ELLESTAD DR- RAMP, CURB, SIDEWALK		
002	4702	Dutch Mill	Rd	Dutch Mill Rd	1	24		waterway		
002		Dutch Mill	Rd	Dutch Mill Rd	1	24		waterway		
002		Dutch Mill	Rd	Femrite Dr	9			corners of ramp		
002	4901	Dutch Mill	Rd	Dutch Mill Rd			80	(T1)-S SIDE OF DUTCH MILL RD, W OF FEMRITE DR- RAMP, CURB, BUS PAD		
002	4901	Dutch Mill	Rd	Dutch Mill Rd	1	1	100	(T1)-S SIDE OF DUTCH MILL RD, W OF FEMRITE DR- RAMP, CURB, BUS PAD		

Ward	Add	lress Dr	Frontage Dairy Dr	Remove & Replace Sidewalk (SF) 27	New Sidewalk (SF)	Bus Pads (SF)	Comments By hydrant
002	5102 Femrite	Dr	Femrite Dr	27			@dw
002	5152 Femrite	Dr	Femrite Dr		27		Waterway, vacant lot.
002	5201 Femrite	Dr	Femrite Dr	80			
002	5201 Femrite	Dr	Agriculture Dr	27			
002	5201 Femrite	Dr	Femrite Dr	25			At commercial driveway.
002	5202 Femrite 5202 Femrite	Dr Dr	Agriculture Dr Femrite Dr	144		300	(S1)-E SIDE OF AGRICULTURE DR, N OF FEMRITE DR- SIDEWALK, BUS PAD
002	5501 Femrite	Dr	Femrite Dr	144	•		pl@5513, 3 stones total,@dw
002	5513 Femrite	Dr	Femrite Dr	69			pl@5501, 3 stones total,@dw
002	5517 Femrite	Dr	Femrite Dr	112			@dw
002	5531 Femrite	Dr	Femrite Dr	30			
002	5701 Femrite	Dr	Femrite Dr	50			
002	5702 Femrite	Dr Dr	Femrite Dr	75	21		
002	5705 Femrite		Femrite Dr		1		Waterway.
002	5718 Femrite	Dr	Femrite Dr	25			Sidewalk near bridge, between 5702 and 5830. State DOT property, non assess
002	5802 Femrite	Dr	Femrite Dr	50			Open space between 5830 and 5702.
002	5201 Fen Oak	Dr	Fen Oak Dr		24		waterway
002	5201 Fen Oak	Dr	Fen Oak Dr	59			
002	5201 Fen Oak 5201 Fen Oak	Dr Dr	Fen Oak Dr Agriculture Dr	32			ramp
002	5201 Fen Oak	Dr	Agriculture Dr	27			nump //
002	5303 Fen Oak	Dr	Fen Oak Dr	169			+8' curb
002	5459 Fen Oak	Dr	Fen Oak Dr	32			
002	5459 Fen Oak	Dr	Fen Oak Dr	133			
002	5459 Fen Oak	Dr	Fen Oak Dr	112			@dw 7"
.002	5459 Fen Oak 5301 Maher	Dr Ave	Fen Oak Dr Pflaum Rd	53			
002	1 Marsh	Ct	Marsh Ct	25			Top of ramp.
	1 Marsh	Ct	Marsh Ct	50			At commercial driveway.
002	1 Marsh	Ct	Marsh Ct	125			Next to driveway.
	1 Marsh	Ct	Marsh Ct	25			Next to driveway.
	1 Marsh	Ct	Marsh Ct	25			
002	1 Marsh 14 Marsh	Ct Ct	Marsh Ct Marsh Ct	75			At commercial driveway. At commercial driveway.
	2 Marsh	Ct	Marsh Ct	27			behind waterway
002	2 Marsh	Ct	Marsh Ct	15			Top of waterway.
002	2 Marsh	_Ct	Marsh Ct	25			At commercial driveway.
002	26 Marsh	Ct	Marsh Ct	25			At commercial driveway.
002	1301 Pflaum 1415 Pflaum	Rd Rd	Pflaum Rd Pflaum Rd	50 125			
	209 Pflaum	Rd	Pflaum Rd	25			
	209 Pflaum	Rd	Pflaum Rd	225			
002	405 Pflaum	Rd	Pflaum Rd		21		Waterway.
	405 Pflaum	Rd	Pflaum Rd	205			
	407 Pflaum	Rd	Pflaum Rd	300			pl@411, 16 stones total
	411 Pflaum 411 Pflaum	Rd Rd	Pflaum Rd Pflaum Rd	85 107			pl@415, 7 stones total pl@407, 16 stones total
	411 Pflaum 415 Pflaum	Rd	Pflaum Rd	107	21		Waterway.
	415 Pflaum	Rd	Pflaum Rd	101			pl@411, 7 stones total
002	419 Pflaum	Rd	Pflaum <sup>®</sup> Rd	16			pl@423, 2 stones
	419 Pflaum	Rd	Pflaum Rd	50			At driveway.
	423 Pflaum 4702 Pflaum	Rd Rd	Pflaum Rd Pflaum Rd	40			pi@419, 2 stones
	4702 Pflaum 4702 Pflaum	Rd Rd	Pflaum Rd	+			(Q2)-N SIDE OF PFLAUM RD, E OF ADVANCE RD-RAMP, CURB, BUS PAD (Q2)-N SIDE OF PFLAUM RD, E OF ADVANCE RD-RAMP, CURB, BUS PAD
	4811 Pflaum	Rd	Pflaum Rd	·   · · · ·			(Q3)-S SIDE OF PFLAUM RD, W OF DANIELS RD-RAMP, CURB, BUS PAD
	4811 Pflaum	Rd	Pflaum Rd				(Q3)-S SIDE OF PFLAUM RD, W OF DANIELS RD-RAMP, CURB, BUS PAD
	4902 Pflaum	Rd	Pflaum Rd	50			
	4902 Pflaum	Rd	Pflaum Rd	50			
	4902 Pflaum 4902 Pflaum	Rd Rd	Pflaum Rd Pflaum Rd				(Q4)-N SIDE OF PFLAUM RD, E OF DANIELS RD-RAMP, CURB, BUS PAD (Q4)-N SIDE OF PFLAUM RD, E OF DANIELS RD-RAMP, CURB, BUS PAD
	5002 Pflaum	Rd	Pflaum Rd	30		100	Jery IN SIDE OF TTERONTIND, E OF DANIELS RUTRAIVIE, CURD, BUS PAD
	5002 Pflaum	Rd	Mustang Way	156			
002	5002 Pflaum	Rd	Pflaum Rd	30			At commercial driveway.
	5018 Pflaum	Rd	Pflaum Rd	75		]	
	505 Pflaum	Rd	Pflaum Rd	<u> </u>	21		Waterway.
	505 Pflaum 505 Pflaum	Rd Rd	Pflaum Rd Pflaum Rd	27 205			pl@509, 6 stones total
002	JJJ (Hauff		p naum nu			I	
					6		

<u> </u>	· · · ·			Distr	ict 16 Sidew		\$
	1		7		Contract #	18074	
Ward	Address	ŝ	Frontage	Remove & Replace Sidewalk (SF)	New Sidewalk (SF)	Bus Pads (SF)	Comments
002	509 Pflaum	Rd	Pflaum Rd	149			pl@505, 6 stones total
002	509 Pflaum	Rd	Pflaum Rd	80			
002	701 Pflaum	Rd	Pflaum Rd	30 .			At driveway.
002	701 Pflaum 709 Pflaum	Rd Rd	Pflaum Rd Pflaum Rd	25 50			
002	725 Pflaum	Rd	Pflaum Rd	50			At driveway.
002	729 Pflaum	Rd	Pflaum Rd	75			
002	729 Pflaum	Rd	Pflaum Rd	25			
002	729 Pflaum	Rd	Pflaum Rd	25			
002	809 Pflaum	Rd	Pflaum Rd	75			
002 002	809 Pflaum 901 Pflaum	Rd Rd	Pflaum Rd Pflaum Rd	100 25	ļ		
				25			(P1)-E SIDE OF S STOUGHTON SERVICE RD, N OF HELGESEN DR-
002	2117 S Stoughton	Rd	Service Rd			300	(P1)-E SIDE OF S STOUGHTON SERVICE RD, N OF HELGESEN DR-
002	2117 S Stoughton	Rd	Service Rd			80	SIDEWALK,CURB,RAMP,BUS PAD (P2)-S SIDE OF HELGESEN RD, E OF S STOUGHTON RD-RAMP, CURB, SIDEWALK,
002	2201 S Stoughton	Rd	Service Rd			80	BUS PAD
002	2201 S Stoughton	Rd	Service Rd			300	(P2)-S SIDE OF HELGENSEN RD, E OF S STOUGHTON RD-SIDEWALK, CURB, RAMP, BUS PAD
	2508 S Stoughton 2512 S Stoughton	Rd Rd	S Stoughton Rd S Stoughton Rd	213 27			pl@2512, 9 stones total pl@2508, 9 stones total
	2512 S Stoughton	Rd Rd	S Stoughton Rd	50			
002	2520 S Stoughton	Rd	S Stoughton Rd	55			Frontage of 2664.
002	2520 S Stoughton	Rd	Tompkins Dr	80			Frontage of 1306.
002	2520 S Stoughton	Rd	Tompkins Dr		21		Waterway.
002	2520 S Stoughton	Rd	S Stoughton Rd	75			
002	2520 S Stoughton	Rd	S Stoughton Rd	75 55			Frontage of 2666.
002	2520 S Stoughton 2520 S Stoughton	Rd Rd	S Stoughton Rd S Stoughton Rd	105			Frontage of 2660.
	2520 S Stoughton	Rd	S Stoughton Rd	105			
002	2520 S Stoughton	Rd	S Stoughton Rd	125			
002	2520 S Stoughton	Rd	S Stoughton Rd	50			
002	2520 S Stoughton	Rd	S Stoughton Rd	25			At commercial driveway.
002	2520 S Stoughton 1305 Tompkins	Rd Dr	S Stoughton Rd Tompkins Dr	150	21		Waterway.
002	200 Tompkins	Dr	Tompkins Dr	27			WARRANTY WORK
002	305 Tompkins	Dr	Tompkins Dr	27			WARRANTY WORK
002	2399 Vondron	Rd	Vondron Rd	133			@dw
002	2499 Vondron	Rd	Vondron Rd	_53			
002	2802 Walton Commo		Walton Commons Ln	156			+10' curb
	2802 Walton Commo		Walton Commons Ln Fen Oak Dr	30 50			
	2820 Walton Commo 2820 Walton Commo		Walton Commons Ln		21		Waterway.
002	2820 Walton Commo		Walton Commons Ln		21		Waterway. Fen Oak corner.
002	2820 Walton Commo	ons Ln	Walton Commons Ln		21		Waterway.
002	5001 World Dairy	Dr	World Dairy Dr	9			corner of ramp
002	5001 World Dairy	Dr	World Dairy Dr	133			Courses of some
002	5001 World Dairy 5002 World Dairy	Dr Dr	World Dairy Dr Dairy Dr	4 37			Corner of ramp. @dw 7"
	5002 World Dairy	Dr	Dairy Dr	80			C 447.
	2009 Anvil	Ln	Anvil Ln	80			
	2017 Anvil	Ln	Anvil Ln	32			
	2025 Anvil	Ln	Anvil Ln	32			
	2102 Anvil		Anvil Ln	27			@dw
	2110 Anvil 2113 Anvil	Ln Ln	Anvil Ln Anvil Ln	<u>107</u> 80			@dw
	2113 Anvil	Ln	Anvil-Ln	27			e un
	2118 Anvil	Ln	Anvil Ln	35			
	2121 Anvil	Ln	Forge Dr	160			
	2121 Anvil	Ln	Anvil Ln	27			
	2121 Anvil	<u>Ln</u>	Forge Dr	133 9			top corpor of ramp
	2121 Anvil 5701 Bellows	Ln Cir	Anvil Ln S Thompson Dr	27			top corner of ramp
	5702 Bellows	Cir	S Thompson Dr	59			
	5701 Blacksmith	Ln	Blacksmith Ln	32			
	5705 Blacksmith	Ln ·	Blacksmith Ln	32			
	5709 Blacksmith	Ln	Blacksmith Ln	27			
003	5709 Blacksmith	Ln	Blacksmith Ln	27			@dw

				0130	rict 16 Sidew Contract #		<b>9</b>
Ward	Add	ress	Frontage	Remove & Replace Sidewalk (SF)	New Sidewalk (SF)	Bus Pads (SF)	Comments
003	5714 Blacksmith		Blacksmith Ln	16			PL@5722, 3 STONES
003	5717 Blacksmith		Blacksmith Ln	53			
003	5722 Blacksmith 5723 Blacksmith		Blacksmith Ln Blacksmith Ln	69 80			PL@5714, 3 STONES
003	5729 Blacksmith		Blacksmith Ln	169			
003	5729 Blacksmith	Ln	Blacksmith Ln	.32			
003	5729 Blacksmith		Oxbow Bnd	16			PL@5813, 4 STONES TOTAL
003	5501 E Buckeye	Rd	E Buckeye Rd	133			
	5501 E Buckeye 5509 E Buckeye	Rd Rd	E Buckeye Rd	27	<u> </u>		@dw City Greenway
003	5609 E Buckeye	Rd	E Buckeye Rd	53			
	5617 E Buckeye	Rd	E Buckeye Rd	27			@dw
	5617 E Buckeye	Rd	E Buckeye Rd	27			
003	5641 E Buckeye	Rd	E Buckeye Rd	27			@dw
003	1905 Ellen 1917 Ellen	Ave	Ellen Ave	107			pl@1929, 4 stones total
003	1929 Ellen	Ave	Ellen Ave	27			
003	1929 Ellen	Ave .	Ellen Ave	96			pl@1917, 4 stones total
003	1929 Ellen	Ave	Ellen Ave	27			
003 003	1941 Ellen 1945 Ellen	Ave Ave	Ellen Ave Ellen Ave	27			
003	1945 Ellen	Ave	Ellen Ave	30			
003	1945 Ellen	Ave	Ellen Ave	75			
003	2001 Ellen	Ave	Ellen Ave	27			@dw
003 003	2001 Ellen 2001 Ellen	Ave Ave	Ellen Ave Ellen Ave	107 59			pl@2009, 4 stones
003	2001 Ellen	Ave	Ellen Ave	187	·		pre-2002, + 3101103
003	2009 Ellen	Ave	Ellen Ave	48			pl@2001, 4 stones total
003	2017 Ellen	Ave	Ellen Ave	80			
	2017 Ellen 2021 Ellen	Ave	Ellen Ave	100			
003 003	2021 Ellen 2025 Ellen	Ave Ave	Ellen Ave Ellen Ave	50 25			
003	2025 Ellen	Ave	Ellen Ave	25			
003	2029 Ellen	Ave	Ellen Ave	100			At driveway.
003	2033 Ellen	Ave	Ellen Ave	125			
003	1 Forge 1 Forge	Ct Ct	S Thompson Dr	133 107			
003	1 Forge	Ct	S Thompson Dr	85			
	2 Forge	Ct	S Thompson Dr	70			+12' curb & 1 sidewalk stone
	2 Forge	Ct	S Thompson Dr S Thompson Dr	27			+12' curb & 1 sidewalk stone. Sidewalk stone behind ramp.
	5201 Forge 5201 Forge	Dr Dr	S Thompson Dr	2 160			corner of ramp
	5202 Forge	Dr	S Thompson Dr	100			
003	5202 Forge	Dr	Forge Dr	133			
	5202 Forge	Dr	S Thompson Dr	187			
	5206 Forge 5210 Forge	Dr	Forge Dr Forge Dr	107 133			
	5213 Forge	Dr	Forge Dr	27			
003	5213 Forge	Dr	Forge Dr	107			
	5214 Forge	Dr	Forge Dr	53			Q1
	5218 Forge 5222 Forge	Dr Dr	Forge Dr Forge Dr	32 53			@dw
	5301 Forge	Dr	Forge Dr	80			
003	5309 Forge	Dr	Forge Dr	27			
	5321 Forge	Dr	Forge Dr	- 133			
	5401 Forge 5406 Forge	Dr Dr	Woodglen Trl Forge Dr	53 53			
	5406 Forge	Dr	Forge Dr	27			
003	5410 Forge	Dr	Forge Dr	27			
	5410 Forge	Dr	Forge Dr	27			@dw
	5505 Forge 5506 Forge	Dr Dr	Forge Dr Forge Dr	27 59		ł	pl@5509, 5 stones
	5509 Forge	Dr	Forge Dr	112		———	ol@5505, 5 stones
003	5509 Forge	Dr	Forge Dr	107			@dw
	5509 Forge	Dr	Forge Dr	27			
	5509 Forge	Dr	Forge Dr	53			adur
	5510 Forge 5510 Forge	Dr Dr	Forge Dr Forge Dr	107 107			@dw
	5510 Forge	Dr	Forge Dr	32			@dw
	<u> </u>		<u> </u>	•	I		

[					Distr	ict 16 Sidew		5
	1			T		Contract #	18074	
Ward		Address	i	Frontage	Remove & Replace Sidewalk (SF)	New Sidewalk (SF)	Bus Pads (SF)	Comments
003	5521	Forge	Dr	Forge Dr	85			
003	1801	Grafton	Rd	E Buckeye Rd	27			
003	1801	Grafton	Rd	E Buckeye Rd	53	ļ		
003	1801	Grafton	Rd	E Buckeye Rd	27			
003	1802 1802	Grafton Grafton	Rd Rd	E Buckeye Rd Grafton Rd	27			
003	1802	Grafton	Rd	E Buckeye Rd	27			
003	1802	Grafton	Rd	E Buckeye Rd	53			
003	1802	Grafton	Rd	E Buckeye Rd	53			
003	1806	Grafton	Rd	Grafton Rd	16			pl@1810, 3 stones
003	1806	Grafton	Rd	Grafton Rd	53			@dw
003	1810	Grafton	Rd	Grafton Rd	80			
003	1810	Grafton	Rd	Grafton Rd	69			pl@1806, 3 stones
003	1813 1817	Grafton Grafton	Rd Rd	Grafton Rd Grafton Rd	<u>32</u> 27			pl@1817, 2 stones total pl@1813, 2 stones total
003	1817	Grafton	Rd	Grafton Rd	53			
003	5602	Irongate	Dr	Irongate Dr	53			Church
003	5602	Irongate	Dr	Rustic Woods Dr	133			
003	5602	Irongate	Dr	Rustic Woods Dr	107			
003	5602	Irongate	Dr	Rustic Woods Dr	107			
003	5605	Irongate	Dr	Irongate Dr	27			
003	5605	Irongate	Dr	Irongate Dr	80			·
003	5614 5614	Irongate	Dr Dr	Irongate Dr Irongate Dr	80 32			
003		Irongate Irongate	Dr	Irongate Dr	- 59			
003		Irongate	Dr	Irongate Dr	107			@dw
003	5621	Irongate	Dr	Irongate Dr	27			@dw
003	5622	Irongate	Dr	Irongate Dr	32	·		
003	5622	Irongate	Dr	Irongate Dr	53			
003	5625	Irongate	Dr	Irongate Dr	27			
003	5626	Irongate	Dr	Irongate Dr	139			
003		Irongate	Dr	Irongate Dr	32			
003 003	5630 5634	Irongate Irongate	Dr Dr	Irongate Dr Irongate Dr	27			
003	5634	Irongate	Dr	Irongate Dr	43			pl@5638, 5 stones total
003		Irongate	Dr	Irongate Dr	107			
003		Irongate	Dr	Irongate Dr	96			pl@5634, 5 stones
003	5641	Irongate	Dr	S Thompson Dr	133			
003	5641	Irongate	Dr	S Thompson Dr	32			pl@5630, 2 stones
003		Irongate	Dr	Irongate Dr	133			@dw
		Irongate	Dr	Irongate Dr		24		waterway
		Crescenta	Cir	La Crescenta Cir	37			PL@14, 5 STONES TOTAL
		Crescenta Crescenta	Cir	La Crescenta Cir La Crescenta Cir	160 53			
		Crescenta	Cir	La Crescenta Cir	96			PL@10, 5 STONES TOTAL
		Crescenta	Cir	S Thompson Dr	112			
		Crescenta	Cir	La Crescenta Cir	53			PL@2292, 5 STONES TOTAL
		Crescenta	Cir	La Crescenta Cir	53			
		Crescenta	Cir	La Crescenta Cir	59			
		Crescenta	Cir	La Crescenta Cir	112			public walkway between 33 & 37
		Crescenta	Cir	La Crescenta Cir	32			
		Crescenta Crescenta	Cir Cir	La Crescenta Cir S Thompson Dr	169 27			
		Crescenta	Cir	S Thompson Dr	27			2x1 private walk behind 1 stone r&r
		Crescenta	Cir	La Crescenta Cir	80			
		Crescenta	Cir	La Crescenta Cir	107			
		La Sierra	Way	La Sierra Way	53			
		La Sierra	Way	La Sierra Way	27			
		La Sierra	Way	La Sierra Way	53			
		La Sierra	Way	La Sierra Way	16			pl@1934, 2 stones total
	1934	La Sierra	Way	La Sierra Way	43			pl@1930, 2 stones total
		La Sierra La Sierra	Way Way	La Sierra Way La Sierra Way	53 59			
-		La Sierra	Way	La Sierra Way	139			
		La Sierra	Way	La Sierra Way	27			· · · · · · · · · · · · · · · · · · ·
		Oxbow	Bnd	S Thompson Dr	169			
		Oxbow	Bnd	S Thompson Dr	107			
		Oxbow	Bnd	Oxbow Bnd	27			
003	5702	Oxbow	Bnd	S Thompson Dr		24		waterway

		······································	Distr	ict 16 Sidev Contract #	-	S
Ward	Address	Frontage	Remove & Replace Sidewalk (SF)	New Sidewalk (SF)	Bus Pads (SF)	Comments
003	5702 Oxbow Br		169			
003	5702 Oxbow Br		107			
003	5706 Oxbow Br		32			
003	5706 Oxbow Br 5710 Oxbow Br		53	·		
003	5714 Oxbow Br		80			
003	5718 Oxbow Br		80			@dw
003	5722 Oxbow Br	····	53			
003	5726 Oxbow Br		21			PL@5630, 2 STONES
003	5730 Oxbow Br		43			PL@5726, 2 STONES
003	5734 Oxbow Br		53			
003	5737 Oxbow Br		85			
003	5737 Oxbow Br 5813 Oxbow Br		80 93			PL@5729, 4 STONES TOTAL
003	5830 Oxbow Br		27			FL@3729,43TONESTOTAL
003	5833 Oxbow Br		160			@dw
	5833 Oxbow Br		53			
003	5842 Oxbow Bn		27			
003	5854 Oxbow Bn		27			
003	5858 Oxbow Br		32			@dw
003	5861 Oxbow Bn		80			
003	5866 Oxbow Bn 5870 Oxbow Bn		53			
003	5870 Oxbow Bri 5870 Oxbow Bri	······································	240			
003	1 Oxbow Ct	Wagon Trl	107			
003	1 Oxbow Ct	Wagon Trl	80			
003	1 Oxbow Ct	Wagon Trl	64			
003	1 Oxbow Ct	Wagon Trl	27			
003	1 Oxbow Ct	Wagon Trl	160			
003	2 Oxbow Ct	Wagon Trl	187			
003	2 Oxbow Ct	Wagon Tri	27			
003		Yay Paso Roble Way Yay Paso Roble Way	32			pl@1805, 2 stones pl@1803, 2 stones
		ay Paso Roble Way	5			pl@1813, 2 stones
		ay Paso Roble Way	27			@dw
003	1813 Paso Roble W	ay Paso Roble Way	48			pl@1809, 2 stones
003	1901 Paso Roble W	ay Paso Roble Way	53			
		ay Paso Roble Way	53			
		ay Paso Roble Way	5			pl@1921, 1 stone
		'ay Paso Roble Way 'ay Paso Roble Way	21 69			pl@1917, 1 stone pl@1925, 3 stones total
		ay Paso Roble Way	80			
		ay Paso Roble Way	133			
		ay Paso Roble Way	13			pl@1921, 3 stones total
003		ay Paso Roble Way	133			
		ay Paso Roble Way	27			@dw
		ay Paso Roble Way	27			······································
		ay Paso Roble Way	64			
		ay Paso Roble Way	27			·
		ay Paso Roble Way ay Paso Roble Way	80			@dw
		ay Paso Roble Way	53			
		ay Paso Roble Way	80			
	1 Ranch House Ln	S Thompson Dr	293			
003	1 Ranch House Ln	S Thompson Dr	27			
	2 Ranch House Ln	S Thompson Dr	27			SIDEWALK STONE BEHIND RAMP
	2 Ranch House Ln	S Thompson Dr	64			
	2 Ranch House Ln	S Thompson Dr	53			
	2 Ranch House Ln 5601 Rustic Woods I	S Thompson Dr Dr Rustic Woods Dr	80			
		Dr Rustic Woods Dr	27			
		Dr Anvil Ln	27		———	
		Dr Rustic Woods Dr	53		F	ol@5618, 3 stones
		Dr Rustic Woods Dr	27	·		ol@5614, 3 stones total
003	ECO1 Bustin Manda E	)r Anvil Ln	27			
	5621 Rustic Woods [					
003 003	5621 Rustic Woods [	or Rustic Woods Dr	53			
003 003 003	5621Rustic WoodsI5621Rustic WoodsI					

				Distr	ict 16 Sidew	-	
	1		1		Contract #	8074	
Ward	Address		Frontage	Remove & Replace Sidewalk (SF)	New Sidewalk (SF)	Bus Pads (SF)	Comments
003	5622 Rustic Woods	Dr	Rustic Woods Dr	43	(0.7)		pl@5626, 3 stones total
003	5625 Rustic Woods	Dr	Rustic Woods Dr	27			
003	5626 Rustic Woods	Dr	Rustic Woods Dr	40			pl@5622, 3 stones total
003	5626 Rustic Woods 5630 Rustic Woods	Dr Dr	Rustic Woods Dr S Thompson Dr	67			pl@5641, 2 stones
003	5630 Rustic Woods	Dr	S Thompson Dr	80			
003	5630 Rustic Woods	Dr	S Thompson Dr		24		waterway
003	5630 Rustic Woods	Dr	Rustic Woods Dr	93			pl@5626, 6 stones total
	5630 Rustic Woods	Dr	S Thompson Dr	27			
003	5630 Rustic Woods 5630 Rustic Woods	Dr Dr	S Thompson Dr S Thompson Dr	133	24		waterway
_	5605 Sandpiper	Ln	Sandpiper Ln	27			· · · · · · · · · · · · · · · · · · ·
	5610 Sandpiper	Ln	Sandpiper Ln	50			
003	5618 Sandpiper	Ln	Sandpiper Ln	27			· · · · · · · · · · · · · · · · · · ·
	5622 Sandpiper	Ln	Sandpiper Ln	80			
	5638 Sandpiper	Ln	Sandpiper Ln	27			
~~~~	1801 S Thompson 1801 S Thompson	Dr Dr	S Thompson Dr S Thompson Dr	107 107			
	1801 S Thompson	Dr	S Thompson Dr	133			
_	1806 S Thompson	Dr	S Thompson Dr	59			pl@1810, 4 stones
003	1809 S Thompson	Dr	S Thompson Dr	133			
	1809 S Thompson	Dr	S Thompson Dr	48			pl@1813, 4 stones
	1809 S Thompson 1810 S Thompson	Dr Dr	S Thompson Dr S Thompson Dr	48	· · · · · · · · · · · · · · · · · · ·		pl@1806, 4 stones
	1813 S Thompson	Dr	S Thompson Dr	59		·····	pl@1813, 4 stones
003	1826 S Thompson	Dr	Sandpiper	27			
	1826 S Thompson	Dr	Sandpiper		24		waterway
003	1902 S Thompson	Dr	S Thompson Dr	80			· · · · · · · · · · · · · · · · · · ·
003	2001 S Thompson 2010 S Thompson	Dr Dr	S Thompson Dr S Thompson Dr	27 80			
	2010 S Thompson	Dr	S Thompson Dr	69			PL@2018, 5 STONES
	2014 S Thompson	Dr	S Thompson Dr	80			
	2018 S Thompson	Dr	S Thompson Dr	107			•
	2018 S Thompson	Dr	S Thompson Dr	75			PL@2014, 5 STONES TOTAL
003	2022 S Thompson 2022 S Thompson	Dr Dr	S Thompson Dr S Thompson Dr	133 85			PL@2102, 6 STONES TOTAL
	2102 S Thompson	Dr	S Thompson Dr	64			
	2102 S Thompson	Dr	S Thompson Dr	75			PL@2022, 6 STONES TOTAL
	2102 S Thompson	Dr	S Thompson Dr	53			
003	2106 S Thompson	Dr	S Thompson Dr	53			
	2106 S Thompson 2110 S Thompson	Dr Dr	S Thompson Dr S Thompson Dr	43 69			PL@2110, 4 STONES
	2110 S Thompson	Dr	S Thompson Dr	107			FL@2100, 4 510 NE5
	2110 S Thompson	Dr	S Thompson Dr	32			
003	2118 S Thompson	Dr	S Thompson Dr	85			@dw
	2118 S Thompson	Dr	S Thompson Dr	107			PL@2122, 5 STONES TOTAL
	2122 S Thompson	Dr Dr	S Thompson Dr	27 133			PL@2118, 5 STONES
	2122 S Thompson 2134 S Thompson	Dr Dr	S Thompson Dr S Thompson Dr	85			
	2134 S Thompson	Dr	S Thompson Dr	53			
	2138 S Thompson	Dr	S Thompson Dr	27			
	2138 S Thompson	Dr	S Thompson Dr	107			
	2138 S Thompson	Dr	S Thompson Dr	80			Top corpers of romp
	2202 S Thompson 2202 S Thompson	Dr Dr	Rustic Woods Dr S Thompson Dr	49 133			Top corners of rampnear Rustic Woods Dr
	2202 S Thompson	Dr	Rustic Woods Dr	80			City Greenway
	2251 S Thompson	Dr	S Thompson Dr	80			
	2251 S Thompson	Dr	S Thompson Dr	27			pl@2202, 3 stones total
	2251 S Thompson	Dr Dr	S Thompson Dr	80			Pond Side
	2251 S Thompson 2262 S Thompson	Dr Dr	S Thompson Dr S Thompson Dr	27			Medain Ramp @ Forge Dr park
	2262 S Thompson	Dr Dr	S Thompson Dr	107			park
	2262 S Thompson	Dr	S Thompson Dr	107			park
	2270 S Thompson	Dr	S Thompson Dr		24		waterway
	2270 S Thompson	Dr	S Thompson Dr	107			
	2270 S Thompson	Dr	S Thompson Dr	27			Watanay
	2270 S Thompson	Dr	S Thompson Dr		24		waterway
	2281 S Thompson	Dr	S Thompson Dr	27	1	1	@dw

				Distr	ict 16 Sidew Contract #	•	s
Ward	Addres	ŝS	Frontage	Remove & Replace Sidewalk (SF)	New Sidewalk (SF)	Bus Pads (SF)	Comments
003	2281 S Thompson	Dr	S Thompson Dr	133			
003	2285 S Thompson 2285 S Thompson	Dr Dr	S Thompson Dr S Thompson Dr	64 80	·····		
003	2285 S Thompson	Dr	S Thompson Dr	80			· · · · · · · · · · · · · · · · · · ·
003	2289 S Thompson	Dr	S Thompson Dr	187			
003	2289 S Thompson	Dr	S Thompson Dr	187		•	@dw
003	2289 S Thompson	Dr	S Thompson Dr		24		waterway
003	2292 S Thompson	Dr	S Thompson Dr	160			
003	2292 S Thompson 2293 S Thompson	Dr Dr	S Thompson Dr S Thompson Dr	80			PL@2, 5 STONES TOTAL
003	2296 S Thompson	Dr	Vondron Rd	1dL		100	(N2)-E SIDE OF VONDRON RD, N OF S THOMPSON DR-BUS PAD ONLY
003	2296 S Thompson	Dr	S Thompson Dr	50			
003	2296 S Thompson	Dr	S Thompson Dr	53			
	2296 S Thompson	Dr	S Thompson Dr	133			
003	2297 S Thompson 2297 S Thompson	Dr Dr	S Thompson Dr	50 107			
003	2297 S Thompson	Dr	S Thompson Dr	53			
	2105 Vondron	Rd	Vondron Rd	75			
003	2201 Wagon	Trl	S Thompson Dr		24		waterway
	2201 Wagon	Trl	S Thompson Dr	160			
	2201 Wagon 2202 Wagon	Trl Trl	Wagon Trl Wagon Trl	37 107			PL@2205, 2 STONES
	2202 Wagon 2202 Wagon	Trl	S Thompson Dr	107			· · · · · · · · · · · · · · · · · · ·
	2202 Wagon	Trl	Wagon Trl	133			······································
003	2202 Wagon	Trl	S Thompson Dr	53			pl@2251 thompson, 3 stones total
	2205 Wagon	Trl	Wagon Trl	21			PL@2201, 2 STONES
	2209 Wagon	Trl	Wagon Trl	32			PL@2213, 4 STONES TOTAL
	2213 Wagon 2213 Wagon	<u>Trl</u> Trl	Wagon Trl Wagon Tri	80 80			PL@2209, 4 STONES TOTAL
	2217 Wagon	Trl	Wagon Tri	59			······································
	2217 Wagon	Trl	Oxbow Bnd	107			
003.	2217 Wagon	Trl	Oxbow Bnd	112			
003	2217 Wagon	Trl	Wagon Tri	80			
003 003	1 Woodglen 1 Woodglen	Ct	Woodglen Trl Woodglen Trl	80 107			,,,,,,,,,,,,,,,,,,,,,,,,,,,,,,,,,,,,,,
003	2 Woodglen	Ct	Woodglen Trl	80			
	2 Woodglen	Ct	Woodglen Trl	160			
	5511 Woodglen	Trl	Forge Dr	27			
	5511 Woodglen		Woodglen Trl	160			
	5511 Woodglen 5511 Woodglen	<u> </u>	Woodglen Trl Woodglen Trl	53 32			
	5518 Woodglen	Trl	Woodglen Trl	187			
003	5518 Woodglen	Trl	Woodglen Trl	53			
	5519 Woodglen	Trl	Woodglen Trl	85			
	5519 Woodglen	Trl	Woodglen Trl	160			PL@5523, 9 STONES TOTAL
	5523 Woodglen 5523 Woodglen	Trl Trl	Woodglen Trl Woodglen Trl	27 85			@dw
	5526 Woodglen	Trl	Woodglen Trl	27			@dw
	5526 Woodglen	Trl	Woodglen Trl	133			
	5527 Woodglen	Trl	Woodglen Trl	53			
	5531 Woodglen	Trl	Woodglen Trl	139			
	5535 Woodglen	Trl Trl	Woodgien Tri Woodgien Tri	165 80			
	5535 Woodglen 5601 Woodglen	Trl	Woodgien Tri Woodgien Tri	80			
	5601 Woodglen	Trl	Woodglen Trl	80			
	5610 Woodglen	Trl	Woodglen Trl	80			
	5613 Woodglen	Trl	Woodglen Trl	32			
	5613 Woodglen	Trl	Anvil	53			@dw
	5613 Woodglen 5613 Woodglen	<u>Trl</u> Trl	Anvil Ln Woodglen Trl	- 85			
	5614 Woodglen	Trl	Woodglen Trl	107			
	5614 Woodglen	Trl	Woodglen Trl	112			
	4499 E Buckeye	Rd	E Buckeye Rd	27			NEAR R.R. ON BUCKEYE@STOUGHTON SERVICE ROAD
	4529 E Buckeye	Rd	E Buckeye Rd	53			@dw
004	4529 E Buckeye	Rd	E Buckeye Rd	25			bl@4537, 3 stones total
004	4537 E Buckeye	Rd	E Buckeye Rd	48			pl@4529, 3 stones total
	4901 E Buckeye	84	F Buckeve Rd	1 25 1			At commercial driveway.
004	4901 E Buckeye 4901 E Buckeye	Rd Rd	E Buckeye Rd E Buckeye Rd	25 80			At commercial driveway. Possible SAS adjust.

[				Distr	ict 16 Sidew		5
	r		1	1	Contract #	8074	
Ward	Addres	s	Frontage	Remove & Replace Sidewalk (SF)	New Sidewalk (SF)	Bus Pads (SF)	Comments
	4901 E Buckeye	Rđ	E Buckeye Rd	160			6 squares at commercial driveway, part of 12 total squares.
	5029 E Buckeye	Rd	E Buckeye Rd	25			
	5109 E Buckeye	Rd	Vondron Rd	112		100	(N1)-W SIDE OF VONDRON RD, S OF E BUCKEYE RD-BUS PAD ONLY
	5109 E Buckeye 5109 E Buckeye	Rd Rd	Vondron Rd E Buckeye Rd	53			church, @dw-7"
	5109 E Buckeye	Rd	E Buckeye Rd	64			
	5109 E Buckeye	Rd	Camilla Rd	27			
	5109 E Buckeye	Rd	Camilla Rd	53			@dw-7"
004	5109 E Buckeye	Rd	Vondron Rd	27			
004	5109 E Buckeye	Rd	Vondron Rd	100			
	5205 E Buckeye	Rd	E Buckeye Rd	25			At driveway.
	5209 E Buckeye	Rd	E Buckeye Rd	25			At driveway.
	5313 E Buckeye	Rd	Ellen Ave	27			
004	5409 E Buckeye 5421 E Buckeye	Rd Rd	E Buckeye Rd Paso Roble Way	<u>32</u> 27			
	4934 Camilla	Rđ	Camilla Rd	16			pl@4938, 2 stones
	4938 Camilla	Rd	Camilla Rd	40			pl@4934, 2 stones
	5001 Camilla	Rd	Camilla Rd	53			
004	5001 Camilla	Rd	Camilla Rd	27			
	5018 Camilla	Rd	Camilla Rd	27			
	5109 Camilla	Rd	Camilla Rd	80			@dw
	5109 Camilla	Rd	Camilla Rd	27			
	5121 Camilla 5205 Camilla	Rd	Vondron Rd Camilla Rd	27 80			pl@1906, 4 stones
	5205 Camilla	Rd	Camilla Rd	107			
	5205 Camilla	Rd	Camilla Rd	107			pl@5210, 5 stones total
	5209 Camilla	Rd	Camilla Rd	160			
	5210 Camilla	Rd	Camilla Rd	53			
004	5210 Camilla	Rd	Camilla Rd	27			pl@5206, 5 stones
004	5213 Camilla	Rd	Camilla Rd	27			
	5213 Camilla	Rd	Camilla Rd	80			@dw
	5214 Camilla	Rd	Camilla Rd	27			
	5218 Camilla	Rd	Camilla Rd	27			
	5218 Camilla 5301 Camilla	Rd Rd	Camilla Rd Camilla Rd	53 80			
	5301 Camilla	Rd	Camilla Rd	27			
	5302 Camilia	Rd	Camilla Rd	133			@dw
	5302 Camilla	Rd	Camilla Rd	85			
004	5302 Camilla	Rd	Camilla Rd	32			
004	5306 Camilla	Rd	Camilla Rd	59			
	5306 Camilla	Rd	Camilla Rd	64			@dw
	5306 Camilla	Rd	Camilla Rd	27			
	5309 Camilla	Rd	Camilla Rd	53			
	5309 Camilla 1913 Christine	Rd 	Camilla Rd Christine Ln	27	24		waterway
	1914 Christine	Ln	Christine Ln	27			@dw
	1914 Christine	Ln	Christine Ln	27			
	1917 Christine	Ln	Christine Ln	53			@dw
	1917 Christine	Ln	Christine Ln	27			
	1921 Christine	Ln	Christine Ln	85			
	1925 Christine	Ln	Christine Ln	80			@dw
	1902 Dolores	Dr	Dolores Dr	16			pl@1906, 1 stone
	1902 Dolores	Dr	Dolores Dr	27			
	1906 Dolores	Dr	Dolores Dr	27			@dw
	1906 Dolores 1906 Dolores	Dr Dr	Dolores Dr Dolores Dr	<u>11</u> 27			pl@1902, 1 stone
	1906 Dolores	Dr Dr	Dolores Dr Dolores Dr	27			
	1910 Dolores	Dr	Dolores Dr	27			
	1913 Dolores	Dr	Dolores Dr	80			
	1925 Dolores	Dr	Dolores Dr	53			
	1925 Dolores	Dr	Dolores Dr	53			
	1930 Dolores	Dr	Dolores Dr	27			· · · · · · · · · · · · · · · · · · ·
	1933 Dolores	Dr	Dolores Dr	160			
	1934 Dolores	Dr	Dolores Dr	27			
	1937 Dolores	Dr	Dolores Dr	69			pl@1941, 7 stones
	1938 Dolores	Dr	Dolores Dr	37			
	1938 Dolores	Dr Dr	Dolores Dr	133			nl@1027_7_stones
	1941 Dolores 1941 Dolores	Dr .	Dolores Dr	<u>123</u> 37			pl@1937, 7 stones
004	*2.47 DOIOL62	Dr	Dolores Dr	<u> </u>			אווארא לארבד אווארא

				<u> </u>	District 16 Sidewalk Repairs Contract #8074									
Ward	Address			Frontage	Remove & Replace Sidewalk (SF)	New Sidewalk (SF)	Bus Pads (SF)	Comments						
004	1942	Dolores	Dr	Dolores Dr	37	-								
004	1945	Dolores	Dr	Dolores Dr	19			pl@1941, 2 stones						
004	1946	Dolores	Dr	Dolores Dr	64									
004	1946	Dolores	Dr	Dolores Dr	27			[@dw						
004	1949 1953	Dolores Dolores	Dr Dr	Dolores Dr Dolores Dr	80			pl@1957, 4 stones						
004	1953	Dolores	Dr	Dolores Dr	133			pi@1357, 4 stones						
004	1953	Dolores	Dr	Dolores Dr		24		waterway						
004	1954	Dolores	Dr	Dolores Dr	59			@dw						
004	1957	Dolores	Dr	Dolores Dr	32	-		pl@1953, 4 stones						
004	1958	Dolores	Dr	Dolores Dr	117			pl@1962, 6 stones total						
004		Dolores	Dr	Dolores Dr	53			pl@1958, 6 stones total						
004	1962	Dolores	Dr	Dolores Dr	53									
004		Dolores	Dr	Dolores Dr	160									
004	1970 1973	Dolores Dolores	Dr Dr	Dolores Dr Dolores Dr	53									
004	1974	Dolores	Dr	Dolores Dr	139			@dw						
004		Dolores	Dr	Dolores Dr	53			<u> </u>						
004		Dolores	Dr	Dolores Dr	27									
004	1801	Dondee	Rd	Dondee Rd	53			@1821						
004		Dondee	Rd	Dondee Rd	27			@1926						
004		Dondee	Rd	Dondee Rd	27									
004		Dondee	Rd	Dondee Rd	53			@dw, @1903						
004	·	Dondee Dondee	Rd Rd	Dondee Rd	64 53									
004		Dondee	Rd	Buckeye Rd Dondee Rd	53			@1821						
004	<u> </u>	Dondee	Rd	Dondee Rd	64									
004		Dondee	Rd	Dondee Rd	107			@1804						
004	1802	Dondee	Rd	Dondee Rd	27			@dw, @1824						
004	1802	Dondee	Rd	Dondee Rd	64									
004		Ellen	Ave	Ellen Ave	53									
004		Ellen	Ave	Ellen Ave	80									
004		Ellen	Ave	Ellen Ave	53									
004		Ellen Ellen	Ave Ave	Ellen Ave	53 27									
004		Ellen	Ave	Ellen Ave	13			pl@1914, 1 stone						
		Ellen	Ave	Ellen Ave	160			pl@1918, 7 stones, sas adjust						
004	1914	Ellen	Ave	Ellen Ave	32			@dw						
004	1914	Ellen	Ave	Ellen Ave	13			pl@1910, 1 stone						
		Ellen	Ave	Ellen Ave	27			pl@1914, 1 stone						
نى		Ellen	Ave	Ellen Ave	27									
		Ellen	Ave	Ellen Ave	59			pl@1930, 4 stones total						
		Ellen Ellen	Ave Ave	Ellen Ave Ellen Ave	59 107			pl@1926, 4 stones@dw						
		Ellen	Ave	Ellen Ave	27									
		Ellen	Ave	Ellen Ave	27									
		Ellen	Ave	Ellen Ave	32									
		Ellen	Ave	Ellen Ave	53									
		Ellen	Ave	Ellen Ave	59			pl@1950, 4 stones						
		Ellen	Ave	Ellen Ave	53									
		Ellen	Ave	Ellen Ave	59			pl@1946, 4 stones						
		Ellen	Ave	Ellen Ave	16			pl@2002, 2 stones						
		Ellen Ellen	Ave Ave	Ellen Ave Ellen Ave	107 43			pl@2006, 6 stones total pl@1950, 2 stones						
		Ellen	Ave	Ellen Ave	53		<u> </u>	PIGE 1990 2 STORES						
	2002		Ave	Ellen Ave	69	{		pl@2002, 6 stones total						
		Ellen	Ave	Ellen Ave	107									
		Ellen	Ave	Ellen Ave	16		ļ	pl@2014, 4 stones						
		Ellen	Ave	Ellen Ave	112									
		Ellen	Ave	Ellen Ave	93			pl@2010, 4 stones						
		Ellen	Ave	Ellen Ave	160		(	@dw						
		Ellen	Ave	Ellen Ave	133									
	2026 I		Ave	Ellen Ave	107									
	1 Holl 2 Holl	·	Ct	Pebblebrook Dr Pebblebrook Dr	133 80									
		a Sierra	Way	Ellen Ave	32									
		a Sierra	Way	La Sierra Way	53									
004				-termine from -										
		a Sierra	Way	La Sierra Way	59	ļ	ļ	,,						

<u> </u>				Distr	ict 16 Sidew	valk Repairs	· · · · · · · · · · · · · · · · · · ·
1					Contract #	-	
Ward	Addre	55	Frontage	Remove & Replace Sidewalk (SF)	New Sidewalk (SF)	Bus Pads (SF)	Comments
004	1909 La Sierra	Way	La Sierra Way	160			@dw
004	1913 La Sierra	Way	La Sierra Way	27			
004	1921 La Sierra	Way	La Sierra Way	53			
004	1925 La Sierra	Way	La Sierra Way	53			
004	1929 La Sierra 1929 La Sierra	Way Way	La Sierra Way La Sierra Way	53			
004	1929 La Sierra	Way	La Sierra Way	27			
004	1937 La Sierra	Way	La Sierra Way	27			· · · · · · · · · · · · · · · · · · ·
004	1937 La Sierra	Way	La Sierra Way	27			
004	1 Leona	Ct	Tarragon Dr	68			pl@1925, 4 stones total
004		Ct	Leona Ct	64			
004		Ct	Loretta Ct	27			·
004		Ct Ct	Loretta Ct	53			
004	2 Loretta 1905 Loretta	Ln	Loretta Ct Loretta Ln	53			
004	1909 Loretta	Ln	Loretta Ln	27			
004	1909 Loretta	Ln	Loretta Ln	64			
004	1913 Loretta	Ln	Loretta Ln	53			
004	1913 Loretta	Ln	Loretta Ln	80			
004	1914 loretta	Ln	Loretta Ln	80			
004	1918 Loretta	Ln	Loretta Ln	187			
004	1922 Loretta	Ln	Loretta Ln	80			@dw
004	1925 Loretta 1925 Loretta	Ln	Christine Ln Loretta Ln	32 107			
004	1925 Loretta 1925 Loretta	Ln	Christine Ln	53			
004	1925 Loretta	Ln	Loretta Ln	187			
004	1925 Loretta	Ln	Loretta Ln	107			
004	1926 Loretta	Ln	Loretta Ln	112			
004	1926 Loretta	Ln	Christine Ln	107			
004	1818 Paso Roble	Way	Paso Roble Way	107			
004	1906 Paso Roble	Way	Paso Roble Way	53			@dw
004	1910 Paso Roble	Way	Paso Roble Way Paso Roble Way	69 16			pl@1914, 3 stones
004 004	1914 Paso Roble 1914 Paso Roble	Way Way	Paso Roble Way	10	24		pl@1910, 3 stoneswaterway
004	1914 Paso Roble	Way	Paso Roble Way	53	2.7		with with a second s
004	1922 Paso Roble	Way	Paso Roble Way	53			
004	1922 Paso Roble	Way	Paso Roble Way	80			pl@1926, 7 stones
004	1926 Paso Roble	Way	Paso Roble Way	123			pl@1922, 7 stones
004	1934 Paso Roble	Way	Paso Roble Way	80			
004	1938 Paso Roble	Way	Paso Roble Way	27			
004 004	5006 Pebblebrook	Dr Dr	Pebblebrook Dr Pebblebrook Dr	53 160			
	5006 Pebblebrook 5006 Pebblebrook		Pebblebrook Dr	180			
004	5010 Pebblebrook	Dr	Pebblebrook Dr	80			@dw
004	5010 Pebblebrook	Dr	Pebblebrook Dr	32			
004	5013 Pebblebrook	Dr	Pebblebrook Dr	27			
004	5013 Pebblebrook	Dr	Pebblebrook Dr	53			
004	5017 Pebblebrook	Dr	Pebblebrook Dr	69			pl@5021, 4 stones
004	5021 Pebblebrook	Dr	Pebblebrook Dr	40			pl@5017, 4 stones
004	5021 Pebblebrook	Dr	Pebblebrook Dr	96			pl@5025, 7 stones total
004	5021 Pebblebrook 5022 Pebblebrook	Dr Dr	Pebblebrook Dr Pebblebrook Dr	27 53			
004	5022 Pebblebrook	Dr Dr	Pebblebrook Dr	53			
004	5025 Pebblebrook	Dr	Pebblebrook Dr	96			pl@5021, 7 stones total
004	5029 Pebblebrook	Dr	Pebblebrook Dr	27			
004	5101 Pebblebrook	Dr	Pebblebrook Dr	53			
004	5105 Pebblebrook	Dr	Pebblebrook Dr	13			pl@5109, 3 stones
	5106 Pebblebrook	Dr	Pebblebrook Dr	80			
	5109 Pebblebrook	Dr	Pebblebrook Dr	69			pl@5105, 3 stones
	5109 Pebblebrook	Dr	Pebblebrook Dr	27			
	5110 Pebblebrook 5110 Pebblebrook	Dr Dr	Pebblebrook Dr Pebblebrook Dr	27			
004	5110 Pebblebrook	Dr	Pebblebrook Dr	85			
	5110 Pebblebrook	Dr	Pebblebrook Dr	32			
004	5110 Pebblebrook	Dr	Pebblebrook Dr		24		waterway
	5113 Pebblebrook	Dr	Pebblebrook Dr	80			
004	13 Sandlewood	Cir	Sandlewood Cir	53			park
004	14 Sandlewood	Cir	Sandlewood Cir	80			
004	14 Sandlewood	Cir	Sandlewood Cir	123			pl@18, 5 stones

				Disti	ict 16 Sidev Contract #	-	
Ward	Address		Frontage	Remove & Replace Sidewalk (SF)	New Sidewalk (SF)	Bus Pads (SF)	Comments
004	18 Sandlewood	Cir	Sandlewood Cir	16	<u> </u>		pi@14, 5 stones
004	2 Sandlewood	Cir	Sandlewood Cir	133		1	
004	2 Sandlewood	Cir	Sandlewood Cir	80			
004	2 Sandlewood	Cir	Sandlewood Cir	9			top corners of ramp
004	5 Sandlewood	Cir	Sandlewood Cir	80	[		
004	5 Sandlewood	Cir	Sandlewood Cir	59	L		pl@9, 4 stones total
004	6 Sandlewood	Cir	Sandlewood Cir	165			
	6 Sandlewood	Cir	Sandlewood Cir	112			
	9 Sandlewood	Cir	Sandlewood Cir	80			
	9 Sandlewood	Cir	Sandlewood Cir	53			pl@5, 4 stones total
	5021 Stonehaven	Dr	Stonehaven Dr	59			
004	5025 Stonehaven 5026 Stonehaven	Dr Dr	Stonehaven Dr Stonehaven Dr	75 112			pl@5029, 7 stones total @dw
004	5026 Stonehaven 5029 Stonehaven	Dr	Stonehaven Dr	112			leuw
	5101 Stonehaven	Dr	Stonehaven Dr	80			
	5102 Stonehaven	Dr	Stonehaven Dr	16			pl@5106, 3 stones -
	5102 Stonehaven	Dr	Stonehaven Dr	32			
	5105 Stonehaven	Dr	Stonehaven Dr	59			· · · · · · · · · · · · · · · · · · ·
	5106 Stonehaven	Dr	Stonehaven Dr	69			pl@5102, 3 stones total
	5106 Stonehaven	Dr	Stonehaven Dr	32			
	5109 Stonehaven	Dr	Stonehaven Dr	85			· · · · · · · · · · · · · · · · · · ·
	5110 Stonehaven	Dr	Stonehaven Dr	27			·
004	5110 Stonehaven	Dr	Stonehaven Dr	27			
004	5110 Stonehaven	Dr	Stonehaven Dr	27			
004	5113 Stonehaven	Dr	Stonehaven Dr	59			
004	5114 Stonehaven	Dr	Stonehaven Dr	27			pl@5118, 2 stones
004	5117 Stonehaven	Dr	Vondron Rd	25			
004	5117 Stonehaven	Dr	Stonehaven Dr	27			
	5117 Stonehaven	Dr	Stonehaven Dr	53			
	5118 Stonehaven	Dr	Stonehaven Dr	27			pl@5114, 2 stones
004	1801 Tarragon	Dr	Tarragon Dr	53			
004	1801 Tarragon	Dr	Tarragon Dr	27			@dw
	1806 Tarragon	Dr	Tarragon Dr	27			
	1806 Tarragon	Dr	Tarragon Dr	53			@dw
	1809 Tarragon	Dr	Tarragon Dr	27			@dw
	1818 Tarragon 1902 Tarragon	Dr Dr	Tarragon Dr	53			@dw
		Dr	Tarragon Dr Tarragon Dr	27			
	1906 Tarragon 1910 Tarragon	Dr	Tarragon Dr	27			@dw
	1918 Tarragon	Dr	Tarragon Dr	- 112			<u>euw</u>
	1918 Tarragon	Dr	Tarragon Dr	59			@dw
	1925 Tarragon	Dr	Tarragon Dr	55			pl@1. 4 stones total
	1801 Vondron	Rd	Buckeye Rd	75			
	1801 Vondron	Rd	Buckeye Rd	75			
	1809 Vondron	Rd	Vondron Rd	59			
	1809 Vondron	Rd	Camilla		24		waterway
	1901 Vondron	Rd	Camilla	53			
	1901 Vondron	Rd	Camilla	80			
	1901 Vondron	Rd	Vondron Rd	5			pl@1905, 1 stone
	1905 Vondron	Rd	Vondron Rd	21			pl@1901, 1 stone
004	1906 Vondron	Rd	Vondron Rd	80			pl@5121, 4 stones
004	1906 Vondron	Rd	Vondron Rd	53			
	1913 Vondron	Rd	Vondron Rd	160			
	1914 Vondron	Rd	Vondron Rd	80			
	1921 Vondron	Rd	Vondron Rd	27		[	·
	2009 Vondron	Rd	Vondron Rd	25			
	2017 Vondron	Rd	Vondron Rd	55			
	2025 Vondron	Rd	Vondron Rd	25			
	2026 Vondron	Rd	Vondron Rd	25			
	2029 Vondron	Rd	Vondron Rd	133			
	2029 Vondron	Rd	Ellen Ave	80			
	2029 Vondron	Rd	Vondron Rd	25			
	2029 Vondron	Rd	Vondron Rd	80			
	2034 Vondron	Rd	Vondron Rd	50			Top of ramp.
	1110 Acewood	Bivd	Acewood Blvd	25			Torrace walk/ramp no curb cut no d wf
	1114 Acewood	Blvd	Acewood Blvd	40			Terrace walk/ramp, no curb cut, no d.w.f.
	1130 Acewood 1210 Acewood	Blvd	Acewood Bivd Acewood Bivd	30		<del></del>	@dw
	LAND ALEWOOD	Blvd	INCEMOOD DIVU	1 30		10	m un

				Distr	ict 16 Sidew	valk Repairs	6
	T			1	Contract #	18074	Y
Ward	Address		Frontage	Remove & Replace Sidewalk (SF)	New Sidewalk (SF)	Bus Pads (SF)	Comments
005	1318 Acewood	Blvd	Acewood Blvd	100	<u> </u>		
005	1326 Acewood	Blvd	Acewood Blvd	25			@dw
	1406 Acewood	Blvd	Acewood Blvd	25			
	1406 Acewood	Blvd	Acewood Blvd	25			
	1514 Angel Crest	Way	Angel Crest Way Angel Crest Way	107 59		) 	
	1601 Angel Crest 1602 Angel Crest	Way Way	Angel Crest Way	53			@dw
	1602 Angel Crest	Way	Angel Crest Way	53	····		
	1605 Angel Crest	Way	Angel Crest Way	44			pl@1613, 3 stones total
005	1605 Angel Crest	Way	Angel Crest Way	27			
	1610 Angel Crest	Way	Angel Crest Way	107			
	1613 Angel Crest	Way	Angel Crest Way	36			pl@1605, 3 stones total
005	1614 Angel Crest 1618 Angel Crest	Way Way	Angel Crest Way Angel Crest Way	80			
	1621 Angel Crest	Way	Angel Crest Way	32			
	1622 Angel Crest	Way	Angel Crest Way	53			
	1625 Angel Crest	Way	Angel Crest Way	53			
005	1626 Angel Crest	Way	Angel Crest Way	53			
	1626 Angel Crest	Way	Angel Crest Way	16			pl@1630, 3 stones total
	1630 Angel Crest	Way	Angel Crest Way	64		<u> </u>	pl@1626, 3 stones total
	1630 Angel Crest	Way	Angel Crest Way	59 27			
	1633 Angel Crest 1633 Angel Crest	Way Way	Halo Ln Halo Ln	59			
	4920 E Buckeye	Rd	E Buckeye Rd	27			pl@4924, 2 stones
	4924 E Buckeye	Rd	E Buckeye Rd	30			
005	4924 E Buckeye	Rd	E Buckeye Rd	27			pl@4920, 2 stones
005	5102 E Buckeye	Rd	E Buckeye Rd	53			
	5114 E Buckeye	Rd	E Buckeye Rd	27			
	5118 E Buckeye	Rd	E Buckeye Rd	80			·
	5202 E Buckeye 5202 E Buckeye	Rd Rd	Vondron Rd E Buckeye Rd	245			
	5202 E Buckeye	Rd	E Buckeye Rd	100			Median Ramp
	5202 E Buckeye	Rd	Vondron Rd	240			
005	5410 E Buckeye	Rd	E Buckeye Rd	27			
	4401 Cottage Grove	Rd	Lumberman's Trl	25			
	4407 Cottage Grove	Rd	Cottage Grove Rd			100	(J1)-S SIDE OF COTTAGE GROVE RD, E OF LUMBERMANS TR-BUS PAD ONLY
	4515 Cottage Grove	Rd Rd	Cottage Grove Rd	75 25			
	4521 Cottage Grove 4521 Cottage Grove	Rd	Acewood Blvd Acewood Blvd	25			@dw, 7"
	4521 Cottage Grove	Rd	Acewood Blvd	25			
005	4521 Cottage Grove	Rđ	Cottage Grove Rd	107			BEHIND RAMP
005	4521 Cottage Grove	Rd	Cottage Grove Rd	144			
	1506 Dondee	Rd	Dondee Rd	80			
	1605 Dondee	Rd	Dondee Rd	21			pl@1609, 3 stones total
	1609 Dondee 1609 Dondee	Rd Rd	Dondee Rd Dondee Rd	85 60			pl@1605, 3 stones total
	1613 Dondee	Rd	Dondee Rd	27			@dw
	1614 Dondee	Rd	Dondee Rd	10			pl@1618, 2 stones total
	1617 Dondee	Rd	Dondee Rd	80			
	1618 Dondee	Rd	Dondee Rd	44			pl@1614, 2 stones total
	1622 Dondee	Rd	Dondee Rd	53			
	1709 Dondee	Rd	Dondee Rd	27			@dw
	1717 Dondee 1717 Dondee	Rd Rd	Dondee Rd Buckeye Rd	80 187			
	1717 Dondee	Rd	Dondee Rd	53			
	1718 Dondee	Rd	Dondee Rd	27			
	1718 Dondee	Rđ	E Buckeye Rd			100	(01)-N SIDE OF E BUCKEYE RD, W OF DONDEE RD-BUS PAD ONLY
}	1718 Dondee	Rd	E Buckeye Rd	32			@dw
		Ave	E Buckeye Rd	27			
	4801 Halo	Ln	Halo Ln	62			pl@4805, 4 stones total
005	4805 Halo	Ln	Halo Ln	42 F0			pl@4801, 4 stones total
0.07	4805 Halo	Ln Ln	Halo Ln Halo Ln	59 80			pl@1702, 4 stones total
	1917 Halo	шI		53			
005	4817 Halo 4817 Halo	Ln	Halo Ln				
005 005	4817 Halo	Ln Ln .	Halo Ln Halo Ln	85			@dw
005 005 005	4817 Halo				·		@dw
005 005 005 005	4817 Halo 4817 Halo	Ln .	Halo Ln Homberg Ln Homberg Ln	85 53 53			@dw
005 005 005 005 005 005	4817 Halo 4817 Halo 1509 Homberg	Ln . Ln	Halo Ln Homberg Ln	<u>85</u> 53			@dw At PL 5106 Sherven, part of 4 total squares.

				Distr	ict 16 Sidew Contract #	-	S .
Ward	Addı	ress	Frontage	Remove & Replace Sidewalk (SF)	New Sidewalk (SF)	Bus Pads (SF)	Comments
005	1613 Homberg	Ln	Homberg Ln	53			
005	1617 Homberg	Ln	Homberg Ln	80-			
005	1618 Homberg	Ln	Homberg Ln	80			
005	1 Jaarsma	Ct T	Twilight Trl	53			
005	1022 Lumberman 1022 Lumberman		Lumbermans Trl	25			@dw, 7"
005	1025 Lumberman		Lumbermans Trl	50			
005	1102 Lumberman		Lumbermans Trl	50			· · · · · · · · · · · · · · · · · · ·
005	5105 Sherven	Dr	Sherven Dr	85			
005	5106 Sherven	Dr	Sherven Dr	50			At driveway.
005	5106 Sherven	Dr	Sherven Dr	80			At PL 1509 Homberg, part of 4 total squares.
005	5106 Sherven	Dr	Sherven Dr	50			
005	5109 Sherven	Dr	Sherven Dr	55			
005	5110 Sherven	Dr	Sherven Dr	25			
005	5114 Sherven 5114 Sherven	Dr Dr	Sherven Dr Sherven Dr	75 50			At driveway.
005	4609 Starker	Ave	Dondee Rd	53			
005	4701 Starker	Ave	Starker Ave	25			
	4701 Starker	Ave	Starker Ave	27			
·	4701 Starker	Ave	Dondee Rd	80			
005	4805 Starker	Ave	Starker Ave	50			@dw
005	4817 Starker	Ave	Starker Ave	35			
005	1501 Tarragon	Dr	Tarragon Dr	27			pl@1505, 2 stones total
005	1502 Tarragon	Dr	Starker Ave	100			
005	1505 Tarragon 1505 Tarragon	Dr Dr	Tarragon Dr Tarragon Dr	27 80			pl@1501, 2 stones total
	1510 Tarragon	Dr	Tarragon Dr	53			
005	1513 Tarragon	Dr	Tarragon Dr	37			
	1513 Tarragon	Dr	Tarragon Dr	18			pl@1601, 1 stone total
005	1601 Tarragon	Dr	Tarragon Dr	80			
	1601 Tarragon	Dr	Tarragon Dr	11			pl@1513, 1 stone total
	1601 Tarragon	Dr	Tarragon Dr	141			@dw, pl@1605, 10 stones total
	1602 Tarragon	Dr	Tarragon Dr	85			@dw
	1602 Tarragon 1605 Tarragon	Dr Dr	Tarragon Dr	80 131			n/@1601_10_ctops_ctotal_@duy
005	1609 Tarragon	Dr	Tarragon Dr Tarragon Dr	131			pl@1601, 10 stone stotal, @dwpl@1613, 5 stones total
	1610 Tarragon	Dr	Tarragon Dr	59			
	1613 Tarragon	Dr	Tarragon Dr	4			pl@1613, 5 stones total
005	1613 Tarragon	Dr	Tarragon Dr	80			
005	1614 Tarragon	Dr	Tarragon Dr	85			
	1618 Tarragon	Dr	Tarragon Dr	133			
	1625 Tarragon	Dr .	Tarragon Dr	27			
	1701 Tarragon	Dr	Tarragon Dr	27			@dw
	1714 Tarragon 1718 Tarragon	Dr Dr	Tarragon Dr Tarragon Dr	112 80			
	1501 Twilight		Starker Ave	32			
	1501 Twilight	Trl	Starker Ave	55			
	1501 Twilight	Trl	Twilight Trl	55			
	1501 Twilight	Trl	Starker Ave	59			
	1505 Twilight	Trl	Twilight Trl	53	]		
	1506 Twilight	Trl	Twilight Trl	80			
	1513 Twilight	Tri	Twilight Trl	32			· · · · · · · · · · · · · · · · · · ·
	1521 Twilight	Trl	Twilight Trl	107			
	1528 Twilight 1529 Twilight	Trl Trl	Twilight Trl Twilight Trl	27 59			
	1537 Twilight	Trl	Twilight Trl	39			
	1601 Twilight	Trl	Twilight Trl	85			
	1602 Twilight	Trl	Twilight Trl	27			
	1609 Twilight	Trl	Twilight Trl	85			· · · · · · · · · · · · · · · · · · ·
	1609 Twilight	Trl	Twilight Trl	7		1	pl@1613, 1 stone total
	1610 Twilight	Trl	Twilight Trl	27			
	1613 Twilight		Twilight Trl	27		[F	pl@1609, 1 stone total
	1613 Twilight	Trl	Twilight Tri	53	-		······································
	1613 Twilight 1614 Twilight	Trl Trl	Twilight Trl Halo Ln	107	24		waterway
	1614 Twilight	Trl	Twilight Tri	27	- 24	<u></u>	
	1702 Twilight	Trl	Twilight Trl	41		r	pl@1706, 3 stones total
	1702 Twilight	Trl	Halo Ln		24		waterway
	1702 Twilight		Halo Ln	28			pl@4817, 4 stones total

	3 (t <del>a</del>			16 J. J	Distr	ict 16 Sidew Contract #	-	5
Ward		Address		Frontage	Remove & Replace Sidewalk (SF)	New Sidewalk (SF)	Bus Pads (SF)	Comments
005	1706	Twilight	Trl	Twilight Trl	64			pl@1710, 6 stones total, @dw
	1706	Twilight	Trl	Twilight Trl	41			pl@1702, 3 stones total
	~~~~	Twilight	Tri	Twilight Trl	107			
		Twilight Twilight	Trl Trl	Twilight Trl Twilight Trl	80			pl@1710, 6 stones total
	1501	Vondron	Rd	Vondron Rd	27	- <u>-</u>		
	1502	Vondron	Rđ	Vondron Rd	53			
	1513	Vondron	Rd	Vondron Rd	53			
	1609	Vondron	Rd	Vondron Rd	59			
	1609 1613	Vondron Vondron	Rd Rd	Vondron Rd	187 32			pl@1609, 3 stones total
	1614	Vondron	Rd	Vondron Rd	53			
		Vondron	Rd	Vondron Rd	107			
005	1617	Vondron	Rd	Vondron Rd	59			
		Vondron	Rd	Vondron Rd	53			@dw
	1618 1709	Vondron Vondron	Rd Rd	Vondron Rd Vondron Rd	27			
	1709	Vondron Vondron	Rd Rd	Vondron Rd	107			
	1709	Vondron	Rd	Vondron Rd	80		-	
005	1710	Vondron	Rd	Vondron Rd	160			
		Academy	Dr	Academy Dr	55			
	4617	Academy	Dr	Academy Dr	75 25			
		Academy Academy	Dr Dr	Academy Dr Academy Dr	25			pl@4621, 1 stone total
	4621	Academy	Dr	Academy Dr	25			
	4621	Academy	Dr	Academy Dr	35			
		Academy	Dr	Academy Dr	5			pl@4617, 1 stone total
		Academy	Dr	Academy Dr	50			
	4714 4726	Academy Academy	Dr Dr	Academy Dr Academy Dr	100 64			+12' curb
		Academy	Dr	Academy Dr	60			@dw
		Academy	Dr	Academy Dr	55			
006	4805	Academy	Dr	Academy Dr	75			
		Academy	Dr	Academy Dr	100			
		Academy Academy	Dr Dr	Academy Dr Academy Dr	25 25			@dw
		Academy	Dr	Academy Dr	25			
	5021	Academy	Dr	Academy Dr	50			
006	5021	Academy	Dr	Academy Dr	25			
	5029	Academy	Dr	Academy Dr	50			
		Academy	Dr Dr	Academy Dr	55 125			
		Academy Academy	Dr	Academy Dr Academy Dr	123			
		Academy	Dr	Painted Post Dr	53			Elvehjem School
006	5106	Academy	Dr	Painted Post Dr	24			REMOVE DRAINAGE FLUME
006	5106	Academy	Dr	Painted Post Dr	117			Elvehjem School
		Academy	Dr	Painted Post Dr	133			SIDEWALK TO LOWER RAMP,RUN OF 10, 5-ASSESS, 5-NONASSESS, ALSO ELIMINATE DRAINAGE FLUME
		Academy Academy	Dr Dr	Painted Post Dr Painted Post Dr	27			Elvehjem School SIDEWALK TO LOWER RAMP, RUN OF 10, 5-ASSESS, 5-NONASSESS, ALSO
				Painted Post Dr	<u>133</u> 64			ELIMINATE DRAINAGE FLUME
		Academy Academy	Dr Dr	Academy Dr	80			
		Academy	Dr	Academy Dr	80			
		Academy	Dr	Academy Dr	25			
		Academy	Dr	Academy Dr	25			
		Academy	Dr	Academy Dr	25 112			
		Academy Academy	Dr Dr	Academy Dr Academy Dr	53			
		Academy	Dr	Academy Dr	112			
	5214	Academy	Dr	Academy Dr	80			
006	5222	Academy	Dr	Academy Dr	53			
		Academy	Dr	Academy Dr	80			
		Acewood	Blvd	Acewood Blvd	25 64			
		Acewood Acewood	Blvd Blvd	Acewood Blvd Acewood Blvd	75			
	*****	Acewood	Blvd	Acewood Bivd	62			pl@1325, 4 stones total
		Acewood	Blvd	Academy Dr	40			pl@1317, 4 stones total
006	1409	Acewood	Blvd	Starker Ave	25			

[				Distr	ict 16 Sidev	-	S
	· · · · · · · · · · · · · · · · · · ·			1	Contract #	<sup>#8074</sup>	
Ward	. Addres	S	Frontage	Remove & Replace Sidewalk (SF)	New Sidewalk (SF)	Bus Pads (SF)	Comments
006	1 Ammerman	Cir	Kalas St	53			
006	10 Ammerman	Cir	Ammerman Cir	17			pl@14, 1 stone total
006	10 Ammerman	Cir	Ammerman Cir	27		·	
006	14 Ammerman	Cir	Ammerman Cir	139			
006	14 Ammerman 14 Ammerman	Cir	Ammerman Cir Ammerman Cir	53			
006	14 Ammerman 18 Ammerman	<u>Cir</u> Cir	Ammerman Cir	133			pl@10, 1 stone total @dw
006	21 Ammerman	Cir	Ammerman Cir	80-			@dw
	22 Ammerman	Cir	Ammerman Cir	27			,,,,,,,,
	6 Ammerman	Cir	Ammerman Cir	85			
006	9 Ammerman	Cir	Ammerman Cir	85			
006	1005 Amsterdam	Ave	Amsterdam Ave		24		Waterway
006	1005 Amsterdam	Ave	Amsterdam Ave	53			
	1005 Amsterdam	Ave	Ellen Ave	27			
	1005 Amsterdam	Ave	Amsterdam Ave	133			
	1009 Amsterdam 1014 Amsterdam	Ave Ave	Amsterdam Ave	107 27			
	1014 Amsterdam	Ave	Amsterdam Ave	139			· · · · · · · · · · · · · · · · · · ·
	1117 Amsterdam	Ave	Amsterdam Ave	64			
	1202 Amsterdam	Ave	Amsterdam Ave	53			
006	1205 Amsterdam	Ave	Amsterdam Ave	27			
	1213 Amsterdam	Ave	Amsterdam Ave	64			
	1214 Amsterdam	Ave	Amsterdam Ave	27			
	1221 Amsterdam	Ave	Amsterdam Ave	67			pl@1225, 4 stones total
	1222 Amsterdam	Ave	Amsterdam Ave	73			pl@1226, 4 stones total
	1222 Amsterdam 1225 Amsterdam	Ave	Amsterdam Ave	80			pl@1221, 4 stones total
	1226 Amsterdam	Ave Ave	Amsterdam Ave Amsterdam Ave	27			
	1226 Amsterdam	Ave	Amsterdam Ave	27			@dw
	1226 Amsterdam	Ave	Amsterdam Ave	34			pl@1222, 4 stones total
006	1301 Amsterdam	Ave	Amsterdam Ave	80			
006	1309 Amsterdam	Ave	Amsterdam Ave	107			
	1401 Angel Crest	Way	Angel Crest Way	2.5			
	1401 Angel Crest	Way	Angel Crest Way	25			@dw
	1414 Angel Crest 1005 Bay Ridge	Way Rd	Angel Crest Way	50 27			city snow route
	1005 Bay Ridge 1005 Bay Ridge	Rd	Cottage Grove Rd Cottage Grove Rd	85			city snow route
	1009 Bay Ridge	Rd	Cottage Grove Rd	107			city snow route
	1010 Bay Ridge	Rd	Bay Ridge Rd	50			@dw
006	1011 Bay Ridge	Rd	Cottage Grove Rd	53			city snow route
006	1017 Bay Ridge	Rd	Bay Ridge Rd	32			
	1017 Bay Ridge	Rd	Bay Ridge Rd	27			
	1021 Bay Ridge	Rd	Bay Ridge Rd	80			water box adjust
	1025 Bay Ridge	Rd	Bay Ridge Rd	27			
	1026 Bay Ridge 1029 Bay Ridge	Rd Rd	Bay Ridge Rd Bay Ridge Rd	32 32			@dw
	1029 Bay Ridge	Rd	Bay Ridge Rd	53			
	1033 Bay Ridge	Rd	Bay Ridge Rd	27			
	1102 Bay Ridge	Rd	Bay Ridge Rd	53			
	1106 Bay Ridge	Rd	Bay Ridge Rd	27			
	1109 Bay Ridge	Rd	Bay Ridge Rd	27			
	1110 Bay Ridge	Rd	Bay Ridge Rd	59			@dw
	1114 Bay Ridge	Rd	Bay Ridge Rd	27			
	1117 Bay Ridge	Rd	Bay Ridge Rd	32			
	1202 Bay Ridge	Rd	Bay Ridge Rd	27			
	1205 Bay Ridge 1209 Bay Ridge	Rd Rd	Bay Ridge Rd Bay Ridge Rd	37 16			pl@1213, 6 stones total
	1209 Bay Ridge	Rd Rd	Bay Ridge Rd	27			-
	1213 Bay Ridge	Rd	Bay Ridge Rd	147			pl@1209, 6 stones total
·	1221 Bay Ridge	Rd	Bay Ridge Rd	48			ol@1225, 3 stones total
006	1225 Bay Ridge	Rd	Bay Ridge Rd	37			ol@1221, 3 stones total
	1226 Bay Ridge	Rd	Bay Ridge Rd	80			
006	1301 Bay Ridge	Rd	Bay Ridge Rd	27		(	@dw
	1305 Bay Ridge	Rd	Bay Ridge Rd	27			and the second
	1309 Bay Ridge	Rd	Bay Ridge Rd	85			
	1310 Bay Ridge	Rd	Bay Ridge Rd	32			@dw
	1314 Bay Ridge	Rd	Bay Ridge Rd	91			
	1317 Bay Ridge	Rd	Bay Ridge Rd	53		ŀ	
006 1	1 Bea Cir		Kalas St	27			

Ward       Address       Frontage       Remove & Replace Sidewalk (SF)       New Sidewalk (SF)       Bus Pads (SF)       Comments         006       1       Bea       Cir       Kalas St       53           Comments         006       1       Bea       Cir       Bea Cir       133        pl@5606, 6 stones total           006       1       Brokins       Ct       S Thompson Dr       105	S
WardAddressFrontageReplace Sidewalk (SF)Sidewalk (SF)Bus Pads (SF)Bus Pads (SF)Comments Comments0061BeaCirKalas St53 <th>5</th>	5
O06         1         Bea         Cir         Kalas St         53         Plant           006         1         Bea         Cir         Bea Cir         133         pl@5606, 6 stones total           006         1         Brookins         Ct         S Thompson Dr         105         SThompson Dr	
006 1 Brookins Ct S Thompson Dr 105	
006         1         Brookins         Ct         S Thompson Dr         50           006         2         Brookins         Ct         S Thompson Dr         53         6 stones behind ramp, 4-NA, 2-A	······································
O06         2         Brookins         Ct         S Thompson Dr         53         6 stones behind ramp, 4-NA, 2-A           O06         2         Brookins         Ct         S Thompson Dr         107         6 stones behind ramp, 4-NA, 2-A	· · · · · · · · · · · · · · · · · · ·
Odd     2     Diokins     Ct     S Thompson Dr     100       006     2     Brookins     Ct     S Thompson Dr     100	······································
006 2 Brookins Ct S Thompson Dr 25	
006 2 Brookins Ct S Thompson Dr 50	
006 G Brookins Ct S Thompson Dr 25	
OO6         6 Brookins         Ct         S Thompson Dr         53	
006         5602 E         Buckeye         Rd         E         Buckeye Rd         133           006         5606 E         Buckeye         Rd         E         Buckeye Rd         107	· · · · · · · · · · · · · · · · · · ·
006         5606 E         Buckeye         Rd         E         Buckeye Rd         107           006         5610 E         Buckeye         Rd         E         Buckeye Rd         27         @dw	
OOG         S610 E         S610 E <td>·········</td>	·········
OOG         S618 E         Buckeye         Rd         E         Buckeye Rd         107	
006   5618 E. Buckeye   Rd   E. Buckeye Rd   59   pl@5614, 4 stones total	
006 1 Coffey Cir Grafton Rd 93 pl@1, 4 stones total	· · · · · · · · · · · · · · · · · · ·
006         1         Coffey         Cir         Grafton Rd         133	
006 2 Coffey Cir Grafton 53	
006 2 Coffey Cir Grafton 133	
006         4601         Cottage Grove         Rd         Acewood Blvd         25         @dw           006         4901         Cottage Grove         Rd         Stacy Ln         25	
OOG         4901         Cottage Grove         Rd         Stacy Ln         2.5           OO6         4901         Cottage Grove         Rd         Stacy Ln         50         @dw, 7"	
006     1     Dinauer     Ct     S Thompson Dr     107	······
OOG         1         Dinauer         Ct         E         Buckeye Rd         27	
006 1 Dinauer Ct S Thompson Dr 107	
006         1         Dinauer         Ct         S         Thompson Dr         53	
006   2   Dinauer   Ct   S   Thompson Dr   213	
006 2 Dinauer Ct S Thompson Dr 133	
O06     2 Dinauer     Ct     S Thompson Dr     27     pl@1, 5 stones total	
006         1109         Droster         Rd         Droster Rd         32         @dw           006         1301         Droster         Rd         Droster Rd         27	
OOG     ISOI DISER     Nu     Dister Nu     27       O06     1309 Droster     Rd     Droster Rd     133	
006 1313 Droster Rd Droster Rd 107	
006 1313 Droster Rd Droster Rd 53	
006 1314 Droster Rd Painted Post Dr 27	
006 1401 Droster Rd Droster Rd 100 LOWERING RAMP	
006 1401 Droster Rd Droster Rd 80 SIDEWALK TO LOWER RAMP	
006         1405         Droster         Rd         Droster Rd         59           006         1405         Droster         Rd         Droster Rd         53	
006         1405         Droster         Rd         Droster Rd         53           006         1413         Droster         Rd         Droster Rd         27	
OOG     1413     Droster     Rd     Droster     Rd     Grafton     85     pl@1602, 4 stones total, park	•
Odd     1429     Droster     Rd     Droster Rd     80     park	
O06     1429     Droster     Rd     Droster Rd     165     park	······································
006 1429 Droster Rd Kalas 53	
006 1429 Droster Rd Kalas 107	
006 1429 Droster Rd Kalas 24 waterway	
006 1429 Droster Rd Kalas 80	
006         1429         Droster         Rd         Grafton         107           006         11501         Droster         Rd         E Buckeye Rd         24         City Groonway waterway	
006         1501         Droster         Rd         E Buckeye Rd         24         City Greenway, waterway           006         1501         Droster         Rd         E Buckeye Rd         469         pl@1730, 20 stones total	
OOG     ISOI     Dioster     Rd     Pice 1750, 20 stories total       006     1509     Droster     Rd     Droster Rd     27	
Odd     1509     Droster     Rd     Droster Rd     27	
006 1513 Droster Rd Droster Rd 80	
006         1513         Droster         Rd         Droster Rd         30         pl@1517, 3 stones total	
006         1517         Droster         Rd         Droster Rd         51         @dw	
006 1517 Droster Rd Droster Rd 80	
006         1601         Droster         Rd         Droster Rd         21         pl@1605, 3 stones total           006         1605         Droster         Rd         Droster Rd         34         pl@1601, 3 stones total	
006         1605         Droster         Rd         Droster Rd         34         pl@1601, 3 stones total           006         1605         Droster         Rd         Droster Rd         133	
OOG     LEUS     Droster     Rd     Droster Rd     133       O06     1609     Droster     Rd     Droster Rd     52     pl@1613, 5 stones total	· · · · ·
OOG         LOGS         Disser         Nu	
006     1613     Droster     Rd     Droster Rd     53	
006 1613 Droster Rd Droster Rd 83 pl@1609, 5 stones total	
006         1617         Droster         Rd         Droster Rd         80	
006         1617         Droster         Rd         Droster Rd         87         pl@1621, 5 stones total	
006 1621 Droster Rd Droster Rd 44 @dw,pl@1617, 5 stones total	
006     1621     Droster     Rd     Droster Rd     72     pl@1701, 4 stones total	

				Distr	ict 16 Sidev	-	S
	1				Contract #	#8074	T
Ward	Add	ress	Frontage	Remove & Replace Sidewalk (SF)	New Sidewalk (SF)	Bus Pads (SF)	Comments
006	1701 Droster	Rd	Droster Rd	35			pl@1621, 4 stones total
006	1701 Droster	Rd	Droster Rd	80			
006	1705 Droster	Rd	Droster Rd	112			
006	1705 Droster	Rd	Droster Rd	14	L		pl@1709, 5 stones total
006	1709 Droster 1709 Droster	Rd Rd	Droster Rd Droster Rd	80			pl@1705, 5 stones total
008	1713 Droster	Rď	Droster Rd	80			
006	1713 Droster	Rd	Droster Rd	84			pl@1717, 6 stones total, @dw
006	1717 Droster	Rd	Droster Rd	78			pl@1713, 6 stones total, @dw
006	1721 Droster	Rd	Droster Rd	133			
006	1721 Droster	Rd	E Buckeye Rd	53			
006	1721 Droster	Rd	E Buckeye Rd	80			·
006	1721 Droster	Rd	E Buckeye Rd	80			
006	1 Eastridge 1 Eastridge	Ct Ct	S Thompson Dr S Thompson Dr	160 53			
006	1 Eastridge	Ct	S Thompson Dr	107			pl@2, 5 stones total
	2 Eastridge	Ct	S Thompson Dr	50			
	2 Eastridge	Ct	S Thompson Dr	53			
	105 Edna	Ct	Edna Ct	32			
	106 Edna	Ct	Edna Ct	80			
	109 Edna	Ct	Edna Ct	27			
	4617 Eldorado	<u> </u>	Eldorado Ln	25			@dw
	4618 Eldorado	Ln	Eldorado Ln	50 55			/
	4702 Eldorado 4706 Eldorado	Ln Ln	Eldorado Ln Eldorado Ln	50			
	4706 Eldorado	Ln	Eldorado Ln	25			
	4709 Eldorado	Ln	Eldorado Ln	50			@dw
	4713 Eldorado	Ln	Eldorado Ln	150			
	4714 Eldorado	Ĺn	Eldorado Ln	30			
	4717 Eldorado	Ln	Eldorado Ln	44			pl@4721, 2 stones total
	4721 Eldorado	Ln	Eldorado Ln	16			
	4725 Eldorado	Ln	Eldorado Ln	25 55			
	4725 Eldorado 4801 Eldorado	Ln	Eldorado Ln Eldorado Ln	30			
	4802 Eldorado	Ln	Eldorado Ln	25			pl@4806, 3 stones total
	4806 Eldorado	Ln	Eldorado Ln	50			pl@4802, 3 stones total
006	4809 Eldorado	Ln	Eldorado Ln	80			
006	4821 Eldorado	Ln	Eldorado Ln	25			
	4833 Eldorado	Ln	Eldorado Ln	50			@dw
	1001 Ellen	Ave	Cottage Grove Rd	53			city snow route
	1001 Ellen 1013 Ellen	Ave	Cottage Grove Rd	27		100	(11)-S SIDE OF COTTAGE GROVE RD, E OF ELLEN AVE- BUS PAD ONLY
	1013 Ellen	Ave Ave	Ellen Ave Ellen Ave	27 32			
	1101 Ellen	Ave	Ellen Ave	27			
	1101 Ellen	Ave	Ellen Ave	27			
	1105 Ellen	Ave	Ellen Ave	42			pl@1109, 4 stones total
	1105 Ellen	Ave	Éllen Ave	80		、	· · · · · · · · · · · · · · · · · · ·
	1109 Ellen	Ave	Ellen Ave	64			pl@1113, 5 stones total
	1109 Ellen	Ave	Ellen Ave	66			pl@1105, 4 stones total
	1110 Ellen	Ave	Ellen Ave	27			n/01100 Estancetatal
	1113 Ellen 1113 Ellen	Ave	Ellen Ave Ellen Ave	70 9			pl@1109, 5 stones total pl@1117, 4 stones total
	1113 Ellen	Ave Ave	Ellen Ave	9 100			pl@1117, 4 stones total
	1117 Ellen	Ave	Cornwall PI	27			
	1122 Ellen	Ave	Ellen Ave	59			
	1206 Ellen	Äve	Ellen Ave	27			
	1210 Ellen	Ave	Ellen Ave	53			
	1214 Ellen	Ave	Ellen Ave	80			· · · · · · · · · · · · · · · · · · ·
	1218 Ellen	Ave	Ellen Ave	27			
	1218 Ellen	Ave	Ellen Ave	107			· · · · · · · · · · · · · · · · · · ·
	1222 Ellen 1222 Ellen	Ave	Ellen Ave	53 53			
	1222 Ellen	Ave	Ellen Ave	27 .			@dw
	1302 Ellen	Ave	Ellen Ave	80			
	1306 Ellen	Ave	Ellen Ave	107			
	1310 Ellen	Ave	Ellen Ave	53	·		
006	1402 Ellen	Ave	Ellen Ave	27		·	
	L402 Ellen	Ave	Painted Post Dr	107			
006 :	L402 Ellen	Ave	Ellen Ave	53			

				Distr	ict 16 Sidev	valk Repairs	S
	1			1	Contract #	\$8074	· · · · · · · · · · · · · · · · · · ·
Ward	Addr	ess	Frontage	Remove & Replace Sidewalk (SF)	New Sidewalk (SF)	Bus Pads (SF)	Comments
006	1414 Ellen	Ave	Academy Dr	107			
006	1421 Ellen	Ave	Ellen Ave	112			
006	1422 Ellen	Ave	Ellen Ave	27			
006	1422 Ellen 1429 Ellen	Ave Ave	Ellen Ave	107 80			@dw
006	1429 Ellen	Ave	Ellen Ave	59			
006	1441 Ellen	Ave	Ellen Ave	53			
006	1441 Ellen	Ave	Ellen Ave	53			
006	1444 Ellen	Ave	Ellen Ave	59			
006	1444 Ellen	Ave	Ellen Ave	27			
006	105 Emma	<u>Ct</u>	Emma Ct	80			pl@109, 6 stones total
006	106 Emma 109 Emma	Ct Ct	Emma Ct Emma Ct	122 80			pl@1005, 5 stones total pl@105, 6 stones total
006	109 Emma	Ct	Emma Ct	53			
006	110 Emma	Ct	Emma Ct	80			by 112
	113 Emma	Ct	Emma Ct	27			@dw
006	113 Emma	Ct	Emma Ct	107			
006	113 Emma	Ct	Emma Ct	219			
006	114 Emma	Ct	Emma Ct	80			by 116
006	114 Emma	Ct	Emma Ct	80.			@dw
006	114 Emma 117 Emma	Ct Ct	Emma Ct Emma Ct	80 64			@dw
006	117 Emma	Ct	Emma Ct	107			
006	117 Emma	Ct	Emma Ct	107			
006	117 Emma	Ct	Emma Ct	52			pl@118, 2 stones total
006	118 Emma	Ct	Emma Ct	18			pl@117, 2 stones total
006	4605 Ferris	Ave	Ferris Ave	25			
006	4606 Ferris	Ave	Ferris Ave	50			· · · · · · · · · · · · · · · · · · ·
006	4609 Ferris 4613 Ferris	Ave	Ferris Ave	25 25			
006	4701 Ferris	Ave Ave	Ferris Ave Ferris Ave	25			
006	4702 Ferris	Ave	Ferris Ave	50			
006	4705 Ferris	Ave	Ferris Ave	25			
006	4714 Ferris	Ave	Ferris Ave	75			
006	4801 Ferris	Ave	Ferris Ave	25			
006	4802 Ferris	Ave	Ferris Ave	25			O.t.
006	4817 Ferris 4828 Ferris	Ave Ave	Ferris Ave Cottage Grove Rd	30		100	@dw (K1)-S SIDE OF COTTAGE GROVE RD, E OF FLORA LN-BUS PAD ONLY
006	1163 Fleetwood	Ave	Fleetwood Ave	25		100	INTERPOSE OF COTTAGE GROVE RD, E OF FLORA EN-BOS FAD ONET
	105 Georgiana	Cir	Georgiana Cir	80			
006	105 Georgiana	Cir	Georgiana Cir	80			
006	106 Georgiana	Cir	Georgiana Cir	107			
	106 Georgiana	Cir	Georgiana Cir	133			
	109 Georgiana	Cir	Georgiana Cir	107			
	109 Georgiana 110 Georgiana	Cir	Georgiana Cir Georgiana Cir	<u>80</u> 53			
	110 Georgiana 113 Georgiana	Cir	Georgiana Cir	133			
	1 Grafton	Cir	Grafton Cir	64			
	2 Grafton	Cir	Grafton Cir	13			pl@1, 4 stones total
	2 Grafton	Cir	Grafton Cir	27			
	1501 Grafton	Rd	Grafton Rd	11			pl@1501, 2 stones total
	1501 Grafton	Rd	S Thompson Dr	27			
	1501 Grafton	Rd	S Thompson Dr	53			
006	1501 Grafton 1502 Grafton	Rd Rd	S Thompson Dr Grafton Rd	53 27			
	1502 Grafton	Rd	Grafton Rd	27			
	1502 Grafton	Rd	Grafton Rd	27			@dw
	1502 Grafton	Rd	Grafton Rd	56			pl@1506, 4 stones total
	1505 Grafton	Rd	Grafton Rd	43			pl@1501, 2 stones total
	1505 Grafton	Rd	Grafton Rd	11			pl@1513, 5 stones total
	1506 Grafton	Rd	Grafton Rd	44			pl@1502, 4 stones total
	1513 Grafton 1513 Grafton	Rd Rd	Grafton Rd Grafton Rd	91 123			pl@1505, 5 stones total
	1513 Graπon 1517 Grafton	Rd	Grafton Rd	53			
	1521 Grafton	Rd	Grafton Rd	80			
	1525 Grafton	Rd	Grafton Rd	27			
	TTTT OLULION						
006	1529 Grafton	Rd	Grafton Rd	213			@dw
006 006 006		Rd Rd Rd	Grafton Rd Grafton Rd Grafton Rd	213 80 133			@dw

					Distr	ict 16 Sidew Contract #		5
Ward		Addre	SS	Frontage	Remove & Replace Sidewalk (SF)	New Sidewalk (SF)	Bus Pads (SF)	Comments
006	1529	Grafton	Rd	Grafton Rd	160			
006	1602	Grafton	Rd	Grafton Rd	107			
006	1602	Grafton	Rd	Grafton Rd	26			pl@1429(park), 4 stones total
006	1606 1606	Grafton Grafton	Rd Rd	Grafton Rd Grafton Rd	80			@dwpl@1610, 5 stones total
006	1610	Grafton	Rd	Grafton Rd	59			pl@1614, 4 stones total
006	1610	Grafton	Rd	Grafton Rd	133			
006	1610	Grafton	Rd	Grafton Rd	114			@dw, pl@1606, 5 stones total
006	1613	Grafton	Rd	Grafton Rd	160			@dw
006	1614	Grafton	Rd	Grafton Rd	. 54			@dw, pl@1610, 4 stones total
006	1614	Grafton	Rd	Grafton Rd	160			
006	1617	Grafton	Rd	Grafton Rd	133			@dw
006	1618 1622	Grafton Grafton	Rd Rd	Grafton Rd Grafton Rd	107 59			
006	1622	Grafton	Rd	Grafton Rd	32			
006	1626	Grafton	Rd	Grafton Rd	27			@dw
006	1626	Grafton	Rd	Grafton Rd	85			~
006	1702	Grafton	Rd	Grafton Rd	32			
006	1706	Grafton	Rd	Grafton Rd	40			pl@1710, 2 stones total
006		Grafton	Rd	Grafton Rd	53			@dw
006	1710	Grafton	Rd	Grafton Rd	13			pl@1706, 2 stones total
006	1714	Grafton	Rd	Grafton Rd	59			
006		Grafton Grafton	Rd Rd	Grafton Rd Grafton Rd	53 32			@dw
006		Grafton	Rd	E Buckeye Rd	69			pl@1501, 20 stones total
006		Grafton	Rd	E Buckeye Rd	80			
006	5 Iro		Cir	Ironwood Cir	50			
006	9 Iro	nwood	Cir	Ironwood Cir	25			
006	5001	Ironwood	Dr	Ironwood Dr	25			
006		Ironwood	Dr	Ironwood Dr	25			
		Ironwood	Dr	Ironwood Dr	100			
006		Ironwood	Dr Dr	Ironwood Dr Ironwood Dr	75 30			@dw
		Ironwood Ironwood	Dr	Ironwood Dr	27			@dw
		Ironwood	Dr	Ironwood Dr	35			
		Ironwood	Dr	Ironwood Dr	35			
006	5025	Ironwood	Dr	Ironwood Dr	125			
006		lronwood	Dr	Ironwood Dr	25			
		Ironwood	Dr	Ironwood Dr	50			
		Ironwood	Dr	Ironwood Dr	50			
		Ironwood	Dr Dr	Meadowlark Dr	25 25			
	5505	Ironwood Kalas	St	Meadowlark Dr Kalas St	112			· · · · · · · · · · · · · · · · · · ·
	5513		St	Ammerman Cir	59			
	5606		St	Kalas St	28			pl@1 Bea, 6 stones total
	5609	Kalas	St	Kalas St	27			
006	5610	Kalas	St	Kalas St	53			
		Kalas	St	Kalas St	53			
		Kalas	St	Kalas St	27			
		Kalas	St St	Kalas St	59			@dw
		Kalas Kalas	St	Kalas St	102			pl@5622, 4 stones total
		Kalas Kalas	StSt	Kalas St Kalas St	27 27			
		Kalas	St	Kalas St	80			@dw
		Kalas	St	Kalas St	160			<u> </u>
		Kalas	St	Kalas St	29			pl@5618, 5 stones total
006	5625	Kalas	St	Kalas St	107,			
		Kalas	St	Kalas St	107			
		Kalas	St	Kalas St	133			· · · · · · · · · · · · · · · · · · ·
		Kalas	St	Kalas St	80		i	
		Kalas		Kalas St	53	24		
		Kalas Kalas	StSt	Kalas St Kalas St	53	24		waterway
		Kalas Kalas	St St	Kalas St	53			
		Kalas	St	Kalas St	27	+		
		Leo	Dr .	Leo Dr	25			@dw
		Leo	Dr	Leo Dr	25			
		Leo	Dr	Fleetwood Ave	25			
006	1002							

					Distr		valk Repairs	5
	r					Contract #	#8074	
Ward		Addres	S	Frontage	Remove & Replace Sidewalk (SF)	New Sidewalk (SF)	Bus Pads (SF)	Comments
006	4802	Leo	Dr	Leo Dr	75			
006	4809	Leo	Dr	Leo Dr	30			@dw
006	4813	Leo	Dr	Leo Dr	25			@dw
006	1113	Marg	St	Timothy Ave	25			
006 006	1114 1114	Marg	StSt	Marg St	25	ļ		@dw
006	1114	Marg Meadowlark	Dr	Marg St Meadowlark Dr	75			
006	1205	Meadowlark	Dr	Meadowlark Dr	50			
006	1205	Meadowlark	Dr	Meadowlark Dr	25			
006	1210	Meadowlark	Dr	Meadowlark Dr	25			
006	1213	Meadowlark	Dr	Meadowlark Dr	28			pl@1217, 2 stones total
006	1217	Meadowlark	Dr	Meadowlark Dr	50			
006 006	1217 1218	Meadowlark Meadowlark	Dr Dr	Meadowlark Dr Meadowlark Dr	22 16			pl@1213, 2 stones total
006	1218	Meadowlark	Dr	Meadowlark Dr	50			pl@1222, 1 stone total
006	1222	Meadowlark	Dr	Meadowlark Dr	5			pl@1226, 3 stones total
006	1222	Meadowlark	Dr	Meadowlark Dr	9			pl@1218, 1 stone
006	1222	Meadowlark	Dr	Meadowlark Dr	50			
006	1225	Meadowlark	Dr	Meadowlark Dr	75			
006	1226	Meadowlark	Dr	Meadowlark Dr	72			pl@1222, 3 stones total
006	1226	Meadowlark	Dr	Meadowlark Dr	55			@dw
006	1229	Meadowlark	Dr	Meadowlark Dr	50			
006 006	1229 1230	Meadowlark Meadowlark	Dr Dr	Meadowlark Dr Meadowlark Dr	25			
006	1230	Meadowlark	Dr	Meadowlark Dr	75			
	1238	Meadowlark	Dr	Meadowlark Dr	50			
	1238	Meadowlark	Dr	Meadowlark Dr	75			
006	1241	Meadowlark	Dr	Meadowlark Dr	125			
006	1242	Meadowlark	Dr	Meadowlark Dr	75			
	1242	Meadowlark	Dr	Meadowlark Dr	50			
	1245	Meadowlark	Dr	Meadowlark Dr	50			
006	1249 1253	Meadowlark	Dr Dr	Meadowlark Dr	50			
	1255	Meadowlark Meadowlark	Dr	Woodvale Dr Meadowlark Dr	25			
006	1302	Meadowlark	Dr	Meadowlark Dr	25			· · · · · · · · · · · · · · · · · · ·
006	1314	Meadowlark	Dr	Meadowlark Dr	25			@dw
006	1314	Meadowlark	Dr	Timothy Ave	50			
006	4802	Meredithe	Ave	Meredithe Ave	6			pl@4806, 4 stones total
006	4806	Meredithe	Ave	Meredithe Ave	101			pl@4802, 4 stones total
006	4813	Meredithe	Ave	Meredithe Ave	40 53			Terrace walk/ramp, no curb cut, no d.w.f.
	1005	Painted Post Painted Post	Dr Dr	Painted Post Dr Painted Post Dr	27			
		Painted Post	Dr	Painted Post Dr	27			
		Painted Post	Dr	Painted Post Dr	27			
		Painted Post	Dr	Cottage Grove Rd	32			city snow route
		Painted Post	Dr	Painted Post Dr	27			
		Painted Post	Dr	Cottage Grove Rd	27			city snow route
		Painted Post	Dr	Painted Post Dr	133			
		Painted Post	Dr	Painted Post Dr	107			
	1021 1022	Painted Post Painted Post	Dr Dr	Painted Post Dr	133 112			L
	1022	Painted Post	Dr	Painted Post Dr Painted Post Dr	112	24		waterway
		Painted Post	Dr	Painted Post Dr	107	<u></u>		
		Painted Post	Dr	Painted Post Dr	69		·	pl@1029, 4 stones total
		Painted Post	Dr	Painted Post Dr	53			@dw
006		Painted Post	Dr	Painted Post Dr	133			
		Painted Post	Dr	Painted Post Dr	53			
		Painted Post	Dr	Painted Post Dr	37			pl@1025, 4 stones
		Painted Post	Dr	Painted Post Dr	27			
		Painted Post Painted Post	Dr Dr	Painted Post Dr Painted Post Dr	53			۰ ــــــــــــــــــــــــــــــــــــ
	11041	Painted Post	Dr	Painted Post Dr	27			
	1109	Painted Post	Dr	Painted Post Dr	5			pl@1113, 2 stones total
		Painted Post	Dr	Painted Post Dr	54			pl@1109, 2 stones total
		Painted Post	Dr	Painted Post Dr	59			
	-	Painted Post	Dr	Painted Post Dr	53			Path between 1117 &1201 Painted Post
		Painted Post	Dr	Painted Post Dr	160			Path between 1117 & 1201 Painted Post
		Painted Post	Dr	Painted Post Dr	53			Path between 1117 & 1201 Painted Post
006	1201	Painted Post	Dr	Painted Post Dr	16			pl@1205, 2 stones total

	<u></u>			Distr	ict 16 Sidew	-	s	1
			· · · · · · · · · · · · · · · · · · ·	D	Contract #	8074	r	
Ward	Address		Frontage	Remove & Replace Sidewalk (SF)	New Sidewalk (SF)	Bus Pads (SF)	Comments	
006	1202 Painted Post Dr	Painte	d Post Dr	80			across from 1117	1
006	1202 Painted Post Dr		d Post Dr	80			@dw, 7"	1
006	1205 Painted Post Dr		d Post Dr	43			pl@1201, 2 stones total	]
006	1205 Painted Post Dr		d Post Dr	53				4
006	1209 Painted Post Dr		d Post Dr	85			@dw	4
006	1210 Painted Post Dr		d Post Dr	53			······	-
006	1210 Painted Post Dr 1213 Painted Post Dr		d Post Dr d Post Dr	80 27				1
006	1213 Painted Post Dr 1213 Painted Post Dr		d Post Dr	27			@dw	1
006	1213 Painted Post Dr		d Post Dr	32				1
006	1218 Painted Post Dr		d Þost Dr	53				1
006	1221 Painted Post Dr	Painteo	d Post Dr	27			pl@1225, 2 stones total	]
006	1221 Painted Post Dr		d Post Dr	133				1
	1222 Painted Post Dr		d Post Dr	47			pl@1226, 3 stones total	1
006	1222 Painted Post Dr		d Post Dr	53				-
	1225 Painted Post Dr 1226 Painted Post Dr		d Post Dr d Post Dr	27 47			pl@1221, 2 stones total pl@1222, 3 stones total	{
	1226 Painted Post Dr		d Post Dr	133			@dw	i
	1309 Painted Post Dr		rdam Ave	80			<u>eun</u>	1
	1309 Painted Post Dr		d Post Dr	133			SIDEWALK TO LOWER RAMP	1
006	1309 Painted Post Dr		rdam Ave	80				
006	1309 Painted Post Dr	Painteo	d Post Dr	27				l
006	1309 Painted Post Dr		rdam Ave	80				1
006	1309 Painted Post Dr		rdam Ave	53				ļ
	1309 Painted Post Dr		d Post Dr	422	24		waterway	ł
	1309Painted PostDr1309Painted PostDr		d Post Dr d Post Dr	133 64				ł
	1309 Painted Post Dr		d Post Dr	59			· · · · · · · · · · · · · · · · · · ·	1
	1309 Painted Post Dr		d Post Dr	144			+24' curb	
	1309 Painted Post Dr		d Post Dr	219				
006	5202 Painted Post Dr	Amster	rdam Ave	133				
006	5202 Painted Post Dr	Painted	d Post Dr	144			+30' CURB, Lowering ramp	
	5202 Painted Post Dr		l Post Dr	133			SIDEWALK TO LOWER RAMP	
	5310 Painted Post Dr		d Post Dr	27				
	5310 Painted Post Dr 5402 Painted Post Dr		d Post Dr	27 85			@dw	
	5402 Painted Post Dr 5413 Painted Post Dr		d Post Dr d Post Dr	53			······	
	5413 Painted Post Dr		d Post Dr	27				ı L
	5418 Painted Post Dr		d Post Dr	80		~		
006	5421 Painted Post Dr	Painted	d Post Dr	32				
006	1 Stacy Ln	<ul> <li>Stacy Lt</li> </ul>	n	53				
	1 Stacy Ln	Cottage	e Grove Rd			100	(K2) S SIDE OF COTTAGE GROVE RD, E OF STACY LN-BUS PAD ONLY	
	14 Stacy Ln	Stacy Lr		27				
	14 Stacy Ln	Stacy Lr		64			+ 15' curb	
	17 Stacy Ln 17 Stacy Ln	Stacy Lr Stacy Lr		64 75			+12' curb	
	6 Stacy Ln	Stacy Lr		32			· · · · · · · · · · · · · · · · · · ·	
	6 Stacy Ln	Stacy L		27				
	9 Stacy Ln	Stacy Lr		53				
	9 Stacy Ln	Stacy Lr		80				
	4610 Starker Ave	Starker	Ave	30				
	4622 Starker Ave	Starker		25				
	4718 Starker Ave	Starker		50			e lu	
	4718 Starker Ave	Starker		30			@dw	
	4802 Starker Ave 4802 Starker Ave	Starker	Ave Crest Way	100 25				
	4810 Starker Ave	Starker		25			e un	
	4814 Starker Ave	Starker		25				
	4818 Starker Ave	Starker		50		-		
006	4822 Starker Ave	Starker		25				
	4826 Starker Ave	Starker		25				
	4826 Starker Ave	Starker		25				
	4826 Starker Ave	Starker		25		(	@dw -	
	4918 Starker Ave	Starker		50		<del>[</del>	Martin and a state of the state	
	4918 Starker Ave 5402 Starker Ave	Starker Ellen Av		25 53			@dw	
	4721 Steinhauer Trl	Steinha		25	<del> </del>		@dw	
	4722 Steinhauer Trl	Steinha		50		f		

				Distr	ict 16 Sidew Contract #	•	5
Ward	Address		Frontage	Remove & Replace Sidewalk (SF)	New Sidewalk (SF)	Bus Pads (SF)	Comments
006	4725 Steinhauer	Trl	Steinhauer Trl	25			
006	4801 Steinhauer	Tri	Steinhauer Trl	25			
006	4805 Steinhauer 4810 Steinhauer	Trl Trl	Steinhauer Trl Steinhauer Trl	25			@dw
006	4821 Steinhauer	Trl	Timothy Ave	50			
006	4822 Steinhauer	Trl	Steinhauer Trl	75			
006	1001 S Thompson	Dr	S Thompson Dr	64			
006	1001 S Thompson	Dr	S Thompson Dr	100			Median ramps
006	1001 S Thompson 1001 S Thompson	Dr Dr	S Thompson Dr S Thompson Dr	64 53			@dw
006	1001 S Thompson	Dr	S Thompson Dr			300	(L2)-S SIDE OF COTTAGE GROVE RD, E OF S THOMPSON DR-SIDEWALK,BUS PAD
006	1002 S Thompson	Dr	Cottage Grove Rd	27		300	city snow route
006	1002 S Thompson	Dr	S Thompson Dr			300	(L3)-W SIDE OF S THOMPSON DR, S OF COTTAGE GROVE RD-SIDEWALK, BUS PAD
006	1005 S Thompson	Dr	Emma Ct	13			pl@106, 5 stones total
_	1005 S Thompson	Dr	Emma Ct	133			
006	1005 S Thompson 1005 S Thompson	Dr Dr	Emma Ct	107 53			Ødw
006	1009 S Thompson	Dr Dr	S Thompson Dr S Thompson Dr	53		. ,,	
	1013 S Thompson	Dr	S Thompson Dr	112			
006	1013 S Thompson	Dr	S Thompson Dr	112			
006	1013 S Thompson	Dr	S Thompson Dr			100	(L4)-E SIDE OF S THOMPSON DR, N OF DROSTER RD-BUS PAD ONLY
	1101 S Thompson 1101 S Thompson	Dr Dr	S Thompson Dr S Thompson Dr	53			·
	1109 S Thompson	Dr	Georgiana Cir	53			
	1109 S Thompson	Dr	Georgiana Cir	133			
006	1113 S Thompson	Dr	Georgiana Cir	107			
006	1113 S Thompson	Dr	S Thompson Dr	53			
006	1117 S Thompson 1118 S Thompson	Dr Dr	S Thompson Dr S Thompson Dr	107 192			
	1118 S Thompson	Dr	S Thompson Dr	83	·····		pl@1112, 7 stones total
	1122 S Thompson	Dr	S Thompson Dr	160			
	1122 S Thompson	Dr	S Thompson Dr	101			pl@1118, 7 stones total
006 006	1201 S Thompson 1201 S Thompson	Dr Dr	S Thompson Dr Edna Ct	27 32			
006	1201 S Thompson	Dr	S Thompson Dr	80			
006	1202 S Thompson	Dr	S Thompson Dr	27			
006	1205 S Thompson	Dr	S Thompson Dr	139			
006	1209 S Thompson 1210 S Thompson	Dr Dr	S Thompson Dr S Thompson Dr	107 27			
	1213 S Thompson	Dr	S Thompson Dr	60			pl@1217, 3 stones total
006	1214 S Thompson	Dr	S Thompson Dr	27			
	1214 S Thompson	Dr	S Thompson Dr	29			pl@1218, 3 stones total
	1214 S Thompson	Dr	S Thompson Dr	64			@dw
006 006	1217 S Thompson 1217 S Thompson	Dr Dr	S Thompson Dr S Thompson Dr	107 25			pl@1213, 3 stones total
	1218 S Thompson	Dr	S Thompson Dr	. 59			pl@1214, 3 stones total
	1222 S Thompson	Dr	S Thompson Dr	27			
	1229 S Thompson	Dr	S Thompson Dr	53			
006	1230 S Thompson 1302 S Thompson	Dr Dr	S Thompson Dr S Thompson Dr	28			pl@1230, 2 stones total
006	1302 S Thompson	Dr	S Thompson Dr	80			
	1305 S Thompson	Dr	S Thompson Dr	107			
006	1306 S Thompson	Dr	S Thompson Dr	53			·
	1306 S Thompson	Dr Dr	S Thompson Dr	80			
	1310 S Thompson 1310 S Thompson	Dr Dr	S Thompson Dr S Thompson Dr	53			pl@1314, 4 stones total
	1313 S Thompson	Dr	S Thompson Dr	160			pl@1317, 10 stones total
006	1314 S Thompson	Dr	S Thompson Dr	69			pl@1310, 4 stones total
	1317 S Thompson	Dr	S Thompson Dr	117			pl@1313, 10 stones total
	1318 S Thompson 1322 S Thompson	Dr Dr	S Thompson Dr	<u>107</u> 160			
	1326 \$ Thompson	Dr	S Thompson Dr	53			· · · · · · · · · · · · · · · · · · ·
	1326 S Thompson	Dr	S Thompson Dr	107			
006							
006	1330 S Thompson	Dr	S Thompson Dr	98			pl@1334, 5 stones total
006 006	1330 S Thompson 1333 S Thompson 1334 S Thompson	Dr Dr Dr	S Thompson Dr S Thompson Dr S Thompson Dr	98 160 36			pl@1334, 5 stones total

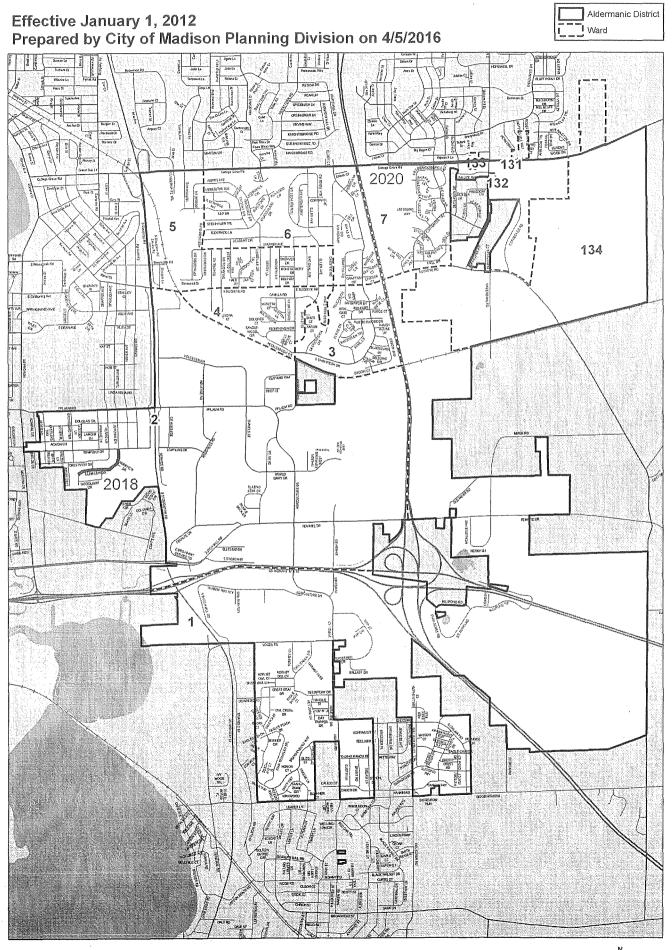
					ict 16 Sidev Contract #		-
Ward	Addre	ss	Frontage	Remove & Replace Sidewalk (SF)	New Sidewalk (SF)	Bus Pads (SF)	Comments
006	1337 S Thompson	Dr	S Thompson Dr	64			LOWERING RAMP
006	1337 S Thompson	Dr	S Thompson Dr	53			PART OF RUN OF 7 STONES
006	1401 S Thompson	Dr	S Thompson Dr	107			· · · · · · · · · · · · · · · · · · ·
006	1402 S Thompson	Dr	S Thompson Dr	80			
006	1402 S Thompson 1405 S Thompson	Dr Dr	Kalas St . S Thompson Dr	53			
006	1406 S Thompson	Dr	S Thompson Dr	80			
006	1409 S Thompson	Dr	S Thompson Dr	133			
006	1502 S Thompson	Dr	S Thompson Dr	133			n na anna ann ann ann ann ann ann ann a
006	1505 S Thompson	Dr	S Thompson Dr	27			
006	1509 S Thompson	Dr.	S Thompson Dr			100	(M1)- E SIDE OF S THOMPSON DR, N OF GRAFTON RD-BUS PAD ONLY
006	1610 S Thompson	Dr	S Thompson Dr	80			@dw
006	1614 S Thompson	Dr	S Thompson Dr	32			
006	1626 S Thompson	Dr	S Thompson Dr	80			+3 stones To lower ramp
006	1626 S Thompson 1702 S Thompson	Dr Dr	S Thompson Dr	64 53			+ 3 stones to lower ramp pl@1706, 4 stones total
006	1702 S Thompson	Dr	S Thompson Dr	80			pre ar ou, + stories total
	1706 S Thompson	Dr	S Thompson Dr	107			
006	1706 S Thompson	Dr	S Thompson Dr	53			pl@1702, 4 stones total
006	1710 S Thompson	Dr	S Thompson Dr	107			
006	1710 S Thompson	Dr	S Thompson Dr	43			pl@1714, 5 stones total
	1714 S Thompson	Dr	S Thompson Dr	53			
	1714 S Thompson	Dr	S Thompson Dr	96			pl@1710, 5 stones total
	1718 S Thompson	Dr	S Thompson Dr	133			@dw
	1718 S Thompson 1722 S Thompson	Dr	S Thompson Dr	16 43			pl@1722, 2 stones total
	1722 S Thompson 1722 S Thompson	Dr Dr	S Thompson Dr	43			pl@1718, 2 stones total @dw
	1726 S Thompson	Dr	E Buckeye Rd	169			
	1102 Timothy	Ave	Timothy Ave	25			@dw
	1125 Timothy	Ave	Timothy Ave	75			
006	1126 Timothy	Ave	Timothy Ave	25			
006	1126 Timothy	Ave	Timothy Ave	25			
	1201 Timothy	Ave	Timothy Ave	55			
	1205 Timothy	Ave	Timothy Ave	24			pl@1209, @dw, 2 stones total
006	1209 Timothy	Ave	Timothy Ave	25			pl@1205, 2 stones total
006 006	1213 Timothy 1301 Timothy	Ave Ave	Timothy Ave Timothy Ave	50 25			······································
	1313 Timothy	Ave	Timothy Ave	50			
	1422 Vondron	Rd	Vondron Rd	53			
	1422 Vondron	Rd	Vondron Rd	133			
006	1435 Vondron	Rd	Vondron Rd	53			
006	1 Woodvale	Cir	Woodvale Cir	50			
	21 Woodvale	Cir	Woodvale Cir	50			
	1109 Woodvale	Dr	Woodvale Dr	75			
	1113 Woodvale	Dr	Woodvale Dr	50			
	1113 Woodvale 1126 Woodvale	Dr Dr	Woodvale Dr Woodvale Dr	25			@dw
	1126 Woodvale 1130 Woodvale	Dr Dr	Woodvale Dr	55			۳ W W
	1130 Woodvale	Dr	Woodvale Dr	25			@dw
	1206 Woodvale	Dr	Woodvale Dr	25			
	1222 Woodvale	Dr	Woodvale Dr	25			@dw
	1313 Woodvale	Dr	Woodvale Dr	6			pl@1317, 2 stones total
	1317 Woodvale	Dr	Woodvale Dr	45			pl@1313, 2 stones total
	1321 Woodvale	Dr	Woodvale Dr	23			pl@1325, 1 stone total
	1325 Woodvale	Dr	Woodvale Dr	3			pl@1321, 1 stone total
	1326 Woodvale	Dr Dr	Woodvale Dr	55			@dw pl@1330, 3 stones total
	1326 Woodvale 1330 Woodvale	Dr Dr	Woodvale Dr Woodvale Dr	21 56			pl@1330, 3 stones total
	1401 Woodvale	Dr	Woodvale Dr	25			
	1401 Woodvale	Dr	Academy Dr	27			
	1406 Woodvale	Dr	Woodvale Dr	50			
	1414 Woodvale	Dr	Starker Ave	55			
	1414 Woodvale	Dr	Starker Ave	55			
	1414 Woodvale	Dr	Starker Ave	50			
	1202 Alexandria	լո	Fairfax Ln	27			
	1205 Alexandria	Ln	Alexandria Ln	53			
	1209 Alexandria	՝ Լո	Alexandria Ln	53			
	5802 E Buckeye	Rd	E Buckeye Rd	80	1	1.	At Buckeye bridge deck

<u>``</u>	5 K.				Distr	ict 16 Sidew	valk Repairs	}
		~~~~~~~~~~~~~~~~~~~~~~~~~~~~~~~~~~~~~~~		T	r	Contract #	8074	
Ward		Address		Frontage	Remove & Replace Sidewalk (SF)	New Sidewalk (SF)	Bus Pads (SF)	Comments
007	6049	Cottontail	Trl	Cottontail Trl	27			by 6035
	6049	Cottontail	Trl	Cottontail Trl	80			@dw by 6025, 7"
	6049	Cottontail	Trl .	Dell Dr	100			
	6049	Cottontail	Trl	Cottontail Trl	27			by 6047-6025
	6049 6050	Cottontail Cottontail	Trl Trl	Cottontail Trl Cottontail Trl	64 107	}		by 1502
	6102	Cottontail	Trl	Lynchburg Trl	107	24		waterway .
	6117	Cottontail	Trl	Cottontail Trl	64			+12' curb
007	6117	Cottontail	Trl	Cottontail Trl	64			Park
		Culpepper	Ln	Langley Ln	27		<u> </u>	
		Culpepper	Ln .	Culpepper Ln	32			
	6130 6001	Culpepper Dell	Ln Dr	Culpepper Ln Dell Dr	27 50			6019/6023 frontage. Bay Hill Condos.
~~~ ~ ~ ~ ~ ~ ~ ~ ~ ~ ~ ~ ~ ~ ~ ~ ~ ~ ~			Dr	Cottontail Trl	175			Bay Hill Condos.
	6025		Dr	Dell Dr	50			6031 frontage. Richmond Heights Condos.
007	6143	Dell	Dr	Culpepper	53			by 6175
	6160	······	Dr	Dell Dr		24		waterway
	6160		Dr	Dell Dr	32			@dw 7"
	6160		Dr	Culpepper Ln	64			@du: 7"
	6160 6201		Dr Dr	Dell Dr Dell Dr	27 53			@dw, 7"
	6201		Dr	Dell Dr	27			
			Dr	Dell Dr	27			
	6022	Fairfax	Ln	Fairfax Ln		24		waterway
	6022	Fairfax	Ln	Fairfax Ln	107			@dw
	6102	Fairfax	Ln	Fairfax Ln	53			
	6114	Fairfax		Fairfax Ln	169			
	6114 6114	Fairfax Fairfax	Ln Ln	Fairfax Ln Fairfax Ln	16	24		pl@6118, 4 stones
	6114	Fairfax		Fairfax Ln	133			pi@0110, 4 stones
	6117	Fairfax	Ln	Fairfax Ln	125			
	6118	Fairfax	Ln	Fairfax Ln	96			pl@6114, 4 stones
		Fairfax	Ln	Fairfax Ln	107			@dw
		Fairfax	Ln	Fairfax Ln	107			
	6121	Fairfax	Ln	Fairfax Ln	50 80			
	6101 6102	Fredericksburg Fredericksburg	Ln Ln	Fredericksburg Ln Fredericksburg Ln	<u>80</u> 59			
		Fredericksburg	Ln	Fredericksburg Ln		24		waterway
		Fredericksburg	Ln	Fredericksburg Ln	75			
007	6209	Fredericksburg	Ln .	Fredericksburg Ln	27			@dw
		Fredericksburg	Ln	Fredericksburg Ln	107			
		Fredericksburg	Ln	Fredericksburg Ln	101			pl@6213, 4 stones total
		Fredericksburg Fredericksburg	Ln Ln	Fredericksburg Ln Fredericksburg Ln	64 107			
		Fredericksburg	Ln	Fredericksburg Ln	107			pl@6209, 4 stones total
		Fredericksburg	Ln	Fredericksburg Ln	175			r
		Fredericksburg	Ln	Fredericksburg Ln	53			pl@6218, 4 stones
		Fredericksburg	Ln	Fredericksburg Ln	53			pl@6214, 4 stones
		Fredericksburg	Ln	Fredericksburg Ln	100			
		Fredericksburg	Ln	Fredericksburg Ln	133			
		Fredericksburg Fredericksburg	Ln Ln	Fredericksburg Ln Fredericksburg Ln	<u>80</u> 133			pl@6230, 7 stones
		Fredericksburg	Ln	Fredericksburg Ln	53			pl@6226, 7 stones total
		Fredericksburg	Ĺn	Fredericksburg Ln	105			
	_		Cir	Kings Mill Cir	53			7" @dw
		Kings Mill	Way	Cottontail Trl	53			
		Kings Mill	Way	Kings Mill Cir	. 27			
		Kings Mill	Way	Kings Mill Cir	160 107			
		Kings Mill Kings Mill	Way Way	Kings Mill Cir Kings Mill Cir	107:	24		waterway
		Kings Mill	Way	Kings Mill Way	169			······································
		Kings Mill	Way	Kings Mill Cir	160			
007	1610	Kings Mill	Way	Kings Mill Cir	133			
		Kings Mill	Way	Kings Mill Way	80			
007		Kings Mill	Way	Kings Mill Cir		24		waterway
	1629	Kings Mill	Way	Kings Mill Way	75			
007		Kinge Mill	10/201	Kings Mill Most	175	1	1	PUT Condos
007 007	1629	Kings Mill Kings Mill	Way Way	Kings Mill Way Kings Mill Way	175 25			RHT Condos.

				in	Distr	ict 16 Sidev	alk Repairs	<u> </u>	
	.——					Contract #	8074	· · ·	
Ward		Addres		Frontage	Remove & Replace Sidewalk (SF)	New Sidewalk (SF)	Bus Pads (SF)	Comments	
007	1629	Kings Mill	Way	Kings Mill Way	185			+12 curb	
007 007	1629 1629	Kings Mill Kings Mill	Way Way	Cottontail Trl Cottontail Trl	144	<u> </u>			
007	1629	Kings Mill	Way	Kings Mill Way	150			At commercial driveway. 1' x 30' asphalt repair. RHT Condos.	
007	1629	Kings Mill	Way	Kings Mill Way	110			RHT Condos.	
007	1634	Kings Mill	Way	Buckeye rd	64				
007	1501	Langley	Ln	Cottontail Trl	144			+5' curb	
007	1501		Ln	Langley Ln	53				
007	1501	Langley	Ln	Langley Ln	10	24			
007 007	1401 1405	Lynchburg Lynchburg	Trl Trl	Lynchburg Trl Lynchburg Trl	<u> </u>			PL@1405, 3 STONES TOTAL PL@1401, 3 STONES	
007	1405	Lynchburg	Trl	Lynchburg Tri	27			@dw	
	1406	Lynchburg	Trl	Lynchburg Trl	27				
	1501	Lynchburg	Trl	Lynchburg Trl		24		waterway	
007	1514	Lynchburg	Trl	Lynchburg Trl	80				
	1522	Lynchburg	Trl	Culpepper Ln	144				
	1522	Lynchburg	Trl	Culpepper Ln	107				
007 007	1305 1309	Manassas Manassas	Trl Trl	Manassas Trl Manassas Trl	27				
	1310	Manassas	Trl	Manassas Tri	93			PL@1314, 4 STONES TOTAL	
	1310	Manassas	Trl	Manassas Tri	53				
	and the second se	Manassas	Trl	Manassas Trl	27				
007	1314	Manassas	Trl	Manassas Trl	16			PL@1310, 4 STONES	
	1317	Manassas	Trl	Manassas Trl	107				
007	1321	Manassas	Trl	Manassas Tri	64				
	1322 1337	Manassas	<u> </u>	Manassas Tri	2 107			Corner of ramp	
	1357 6301	Manassas Maywick	Dr	Manassas Trl Maywick Dr	30			At driveway of 6333/6335 frontage. Maywick Estates Condos.	
	6301	Maywick	Dr	Maywick Dr	30		·	At driveway of 6303/6301 frontage. Maywick Estates Condos.	
		Maywick	Dr	Maywick Dr	25				
007	6326	Maywick	Dr	Maywick Dr	100			At commercial driveway.	
	6402	Maywick	Dr	Maywick Dr	25			At driveway.	
	6418	Maywick	Dr	Maywick Dr		21		Waterway near corner of Maywick and Sprecher.	
		Maywick	Dr	S Sprecher Rd	25 53			Possible SAS adjust. Maywick Estates Townhomes Condos.	
		McLean McLean	Dr Dr	McLean Dr McLean Dr	100			bottom of ramp	
	1105	McLean	Dr	McLean Dr	100			@dw	
		McLean	Dr	McLean Dr	27				
		McLean	Dr	Fairfax Ln	27				
		McLean	Dr	Fairfax Ln		24		waterway	
		McLean	Dr	McLean Dr	100			bottom half ramp	
		McLean	Dr	McLean Dr		24		waterway	
		McLean McLean	Dr Dr	McLean Dr Fairfax Ln	27				
		McLean McLean	Dr Dr	Fairfax Ln	27				
		McLean	Dr	Fairfax Ln	4			corner of ramp	
		McLean	Dr	McLean Dr	53				
	1213	McLean	Dr	McLean Dr	133				
		McLean	Dr	McLean Dr	53				
		Severson	Dr	Maywick Dr	32			by 1017/1019	
		Severson	Dr	Severson Dr	32			@dw, by1009/1011	
		Severson Severson	Dr Dr	Severson Dr Severson Dr	27			@dw, by1009/1011 by 1017/1019	
		Severson	Dr	Maywick Dr	80			by 1017/1019	
		Severson	Dr	Severson Dr	53			by 1009/1011	
		Vienna	Ln	Vienna Ln	80			· · · · · · · · · · · · · · · · · · ·	
007	1301	Vienna	Ln	Vienna Ln	107				
	1317	Vienna	Ln	Vienna Ln	80				

FUTURE CONSTRUCTION

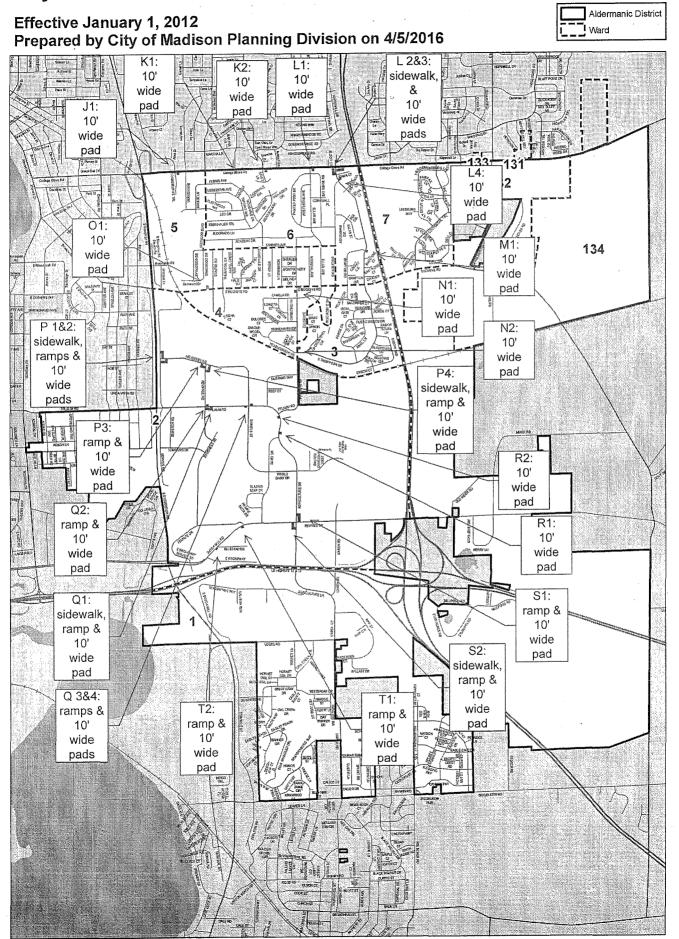
# **City of Madison Aldermanic District 16 and Wards**



0.25 0.125 0 0.25 0.5 0.75 1 1.25 1.5 1.75

Å.

# **City of Madison Aldermanic District 16 and Wards**



Å

MAP	BLOCK	LOCATION	COMMENTS	DIS
J1	4407 Cottage Grove Rd	S side of Cottage Grove Rd, E of Lumbermans Tr	Bus pad only	16
K1	4828 Ferris Av	S side of Cottage Grove Rd, E of Flora Ln	Bus pad only	16
K2	1 Stacy Ln	S side of Cottage Grove Rd, E of Stacy Ln	Bus pad only	16
L1	1001 Ellen Av	S side of Cottage Grove Rd, E of Ellen Av	Bus pad only	16
L2	1003 S Thompson Dr	S side of Cottage Grove Rd, E of S Thompson Dr	Walkway + bus pad	16
L3	1002 S Thompson Dr	W side of S Thompson Dr, S of Cottage Grove Rd	Walkway + bus pad	16
L4	1013 S Thompson Dr	E side of S Thompson Dr, N of Droster Rd	Bus pad only	16
M1	1509 S Thompson Dr	E side of S Thompson Dr, N of Grafton Rd	Bus pad only	16
N1	5109 E Buckeye Rd	W side of Vondron Rd, S of E Buckeye Rd	Bus pad only	16
N2	2296 S Thompson Dr	E side of Vondron Rd, N of S Thompson Dr	Bus pad only	16
01	1718 Dondee Rd	N side of E Buckeye Rd, W of Dondee Rd	Bus pad only	16
P1	2117 S Stoughton Ft E	E side of S Stoughton Ft E, N of Helgesen Dr	Ramp, walk + bus pad	16
P2	2201 S Stoughton Ft E	S side of Helgesen Rd, E of S Stoughton Ft E	Ramp, walk + bus pad	16
P3	2202 Advance Dr	S side of Helgesen Rd, W of Advance Dr	Ramp + bus pad	16
P4	2201 Advance Dr	E side of Advance Dr, S of Helgesen Rd	Ramp, walk + bus pad	16
Q1	2501 Advance Rd	S side of Pflaum Rd, E of Advance Rd	Ramp, walk + bus pad	16
Q2	4702 Pflaum Rd	N side of Pflaum Rd, E of Advance Rd	Ramp + bus pad	16
Q3	4811 Pflaum Rd	S side of Pflaum Rd, W of Daniels Rd	Ramp + bus pad	16
Q4	4902 Pflaum Rd	N side of Pflaum Rd, E of Daniels Rd	Ramp + bus pad	16
R1	2601 Agriculture Dr	E side of Agriculture Dr, N of Dairy Dr	Bus pad only	16
R2	2530 Agriculture Dr	W side of Agriculture Dr, S of Pflaum Rd	Bus pad only	16
S1	5202 Femrite Dr	E side of Agriculture Dr, N of Femrite Dr	Walkway + bus pad	16
S2	3322 Agriculture Dr	W side of Agriculture Dr, S of Femrite Dr	Ramp, walk + bus pad	16
T1	4901 Dutch Mill Rd	S side of Dutch Mill Rd, W of Femrite Dr	Ramp + bus pad	16
T2	4621 Dutch Mill Rd	S side of Dutch Mill Rd, W of Ellestad Dr	Ramp + bus pad	16

### SECTION E: BIDDERS ACKNOWLEDGEMENT

## CONTRACT TITLE ANNUAL CONSTRUCTION AND RECONSTRUCTION OF CONCRETE SIDEWALK-DISTRICT 16

### CONTRACT NO. 8074

Bidder must state a Unit Price and Total Bid for each item. The Total Bid for each item must be the product of quantity, by Unit Price. The Grand Total must be the sum of the Total Bids for the various items. In case of multiplication errors or addition errors, the Grand Total with corrected multiplication and/or addition shall determine the Grand Total bid for each contract. The Unit Price and Total Bid must be entered numerically in the spaces provided. All words and numbers shall be written in ink.

1. The undersigned having familiarized himself/herself with the Contract documents, including Advertisement for Bids, Instructions to Bidders, Form of Proposal, City of Madison Standard Specifications for Public Works Construction - 2018 Edition thereto, Form of Agreement, Form of Bond, and Addenda issued and attached to the plans and specifications on file in the office of the City Engineer, hereby proposes to provide and furnish all the labor, materials, tools, and expendable equipment necessary to perform and complete in a workmanlike manner the specified construction on this project for the City of Madison; all in accordance with the plans and specifications as prepared by the City Engineer, including Addenda to the Contract Nos.

through \_\_\_\_\_ issued thereto, at the prices for said work as contained in this proposal. (Electronic bids submittals shall acknowledge addendum under Section E and shall not acknowledge here)

- 2. If awarded the Contract, we will initiate action within seven (7) days after notification or in accordance with the date specified in the contract to begin work and will proceed with diligence to bring the project to full completion within the number of work days allowed in the Contract or by the calendar date stated in the Contract.
- 3. The undersigned Bidder or Contractor certifies that he/she is not a party to any contract, combination in form of trust or otherwise, or conspiracy in restraint of trade or commerce or any other violation of the anti-trust laws of the State of Wisconsin or of the United States, with respect to this bid or contract or otherwise.
- 4. I hereby certify that I have met the Bid Bond Requirements as specified in Section 102.5. (IF BID BOND IS USED, IT SHALL BE SUBMITTED ON THE FORMS PROVIDED BY THE CITY. FAILURE TO DO SO MAY RESULT IN REJECTION OF THE BID).
- I hereby certify that all statements herein are made on behalf of Raymond P. Cattell Inc. 5. (name of corporation, partnership, or person submitting bid) a corporation organized and existing öf under the laws of the State Wisconsin a partnership consisting of individual an trading 28 ; of the City of Madison State of Wisconsin; that I have examined and carefully prepared this Proposal, from the plans and specifications and have checked the same in detail before submitting this Proposal; that I have fully authority to make such statements and submit this Proposal in (its, their) behalf; and that the said statements are true and correct.

SIGNATURE Treasure TITLE, IF ANY 15 74 day of Mar Sworn and subscribed to before me this (Notary Public or other officer authorized to administer oaths) -r ( My Commission Expires 3/11/2022 Bidders shall not add any conditions or qualifying statements to this Proposal.

Contract 8074 – Raymond P Cattell, Inc.

Section F: Best Value Contracting (BVC)

This section is a required document for the bid to be considered complete. There are two methods for completing the Best Value Contracting (BVC) form. Method one: The form can be filled out online and submitted to this site to be included with your electronic bid. Method two: The form can be downloaded from the site and submitted by hand to the City of Madison.

Method of Submittal for BVC (click in box below to choose) \*

I will submit Bid Express fillable online form (BVC).

### **Best Value Contracting**

1. The Contractor shall indicate the non-apprenticeable trades used on this contract.

2. Madison General Ordinance (M.G.O.), 33.07(7), does provide for some exemptions from the active apprentice requirement. Apprenticeable trades are those trades considered apprenticeable by the State of Wisconsin. Please check applicable box if you are seeking an exemption.

Contractor has a total skilled workforce of four or less individuals in all apprenticeable trades combined.

No available trade training program; The Contractor has been rejected by the only available trade training program, or there is no trade training program within 90 miles.

Contractor is not using an apprentice due to having a journey worker on layoff status, provided the journey worker was employed by the contractor in the past six months.

First time contractor on City of Madison Public Works contract requests a onetime exemption but intends to comply on all future contracts and is taking steps typical of a "good faith" effort.

Contractor has been in business less than one year.

Contractor doesn't have enough journeyman trade workers to qualify for a trade training program in that respective trade.

An exemption is granted in accordance with a time period of a "Documented Depression" as defined by the State of Wisconsin.

3. The Contractor shall indicate on the following section which apprenticeable trades are to be used on this contract. Compliance with active apprenticeship, to the extent required by M.G.O. 33.07(7), shall be satisfied by documentation from an applicable trade training body; an apprenticeship contract with the Wisconsin Department of Workforce Development or a similar agency in another state; or the U.S Department of Labor. This documentation is required prior to the Contractor beginning work on the project site.

The Contractor has reviewed the list and shall not use any apprenticeable trades on this project.

LIST APPRENTICABLE TRADES (check all that apply to your work to be performed on this contract)

□ BRICKLAYER

CARPENTER

- CEMENT MASON / CONCRETE FINISHER
- CEMENT MASON (HEAVY HIGHWAY)
- CONSTRUCTION CRAFT LABORER
- DATA COMMUNICATION INSTALLER

ENVIRONMENTAL SYSTEMS TECHNICIAN / HVAC SERVICE TECH/HVAC INSTALL / SERVICE

- GLAZIER
- HEAVY EQUIPMENT OPERATOR / OPERATING ENGINEER

□ INSULATION WORKER (HEAT and FROST)

□ IRON WORKER

□ IRON WORKER (ASSEMBLER, METAL BLDGS)

PAINTER and DECORATOR

PLASTERER

PLUMBER

ROOFER and WATER PROOFER

SHEET METAL WORKER

- SPRINKLER FITTER
- □ STEAMFITTER
- □ STEAMFITTER (REFRIGERATION)
- STEAMFITTER (SERVICE)
- TAPER and FINISHER

TELECOMMUNICATIONS (VOICE, DATA and VIDEO) INSTALLER-TECHNICIAN

TILE SETTER

# CONTRACT NO. 8074

# **Small Business Enterprise Compliance Report**

This information may be submitted electronically through Bid Express or submitted with bid in sealed envelope.

## **Cover Sheet**

### Prime Bidder Information

Company:	Raymond P. Cattell Inc.
Address:	2401 Vondron Rd., Madison, WI 53718
Telephone Number:	(608)-222-3180
Fax Number:	(608)-222-2753
Contact Person/Title:	Joe Culek / Treasurer

Prime Bidder Certification

Name:	Joe Culek
Title:	Treasurer
Company:	Raymond P. Cattell Inc.

I certify that the information contained in this SBE Compliance Report is true and correct to the best of my knowledge and belief.

Witness' Signature

2018 3/15

Date

Bidder's Signature

C-6

# CONTRACT NO. 8074

# **Small Business Enterprise Compliance Report**

# **Summary Sheet**

# SBE Subcontractors Who Are NOT Suppliers

Name(s) of SBEs Utilized	Type of Work		% of Total Bid Amount	
Nell Schlough Trucking	Dump Truck Hauling	3.5	%	
JR's Landscape	Restoration / Landscape	3.5	%	
			%	
·····			%	
			%	
·			%	
			%	
<u></u>		· · · · · · · ·	%	
•	•		%	
	·		%	
			%	
······································			%	
· · · · · · · · · · · · · · · · · · ·		- 	%	
Subtotal SBE who are NOT s	uppliers:	7	%	

## SBE Subcontractors Who Are Suppliers

Name(s) of SBEs Utilized	Type of Work	% of Total Bid Amount
		%
1		%
		0%
		%
		Ö/ö
		%
Subtotal Contractors who are suppliers:	% x 0.6 =	% (discounted to 60%)
Total Percentage of SBE Utilization	7 %	· .

#### ANNUAL CONSTRUCTION AND RECONSTRUCTION OF CONCRETE SIDEWALK AND INCIDENTAL CONCRETE CURB & GUTTER WORK ORDERED (DISTRICT 16) BY THE COMMON COUNCIL CONTRACT NO. 8074 DATE: 3/15/18

		Raymond P. Cattell, Inc.	
ltem	Quantity	Price	Extension
Section B: Proposal Page			
10802 - ROOT CUTTING - SIDEWALK - L.F.	500.00	\$3.00	\$1,500.00
20101 - EXCAVATION CUT - C.Y.	30.00	\$25.00	\$750.00
20218 - CRUSHED STONE - TON	40.00	\$10.00	\$400.00
20221 - TOPSOIL - S.Y.	110.00	\$12.50	\$1,375.00
20302 - SAWCUT CONCRETE FULL DEPTH - L.F.	100.00	\$2.50	\$250.00
20303 - SAWCUT ASPHALT PAVEMENT - L.F.	50.00	\$2.50	\$125.00
20323 - REMOVE CONCRETE SIDEWALK & DRIVE - S.F.	75.00	\$5.00	\$375.00
20401 - CLEARING - I.D.	10.00	\$5.00	\$50.00
20403 - GRUBBING - I.D.	10.00	\$5.00	\$50.00
20501 - ADJUST SEWER ACCESS STRUCTURE - EACH	8.00	\$500.00	\$4,000.00
20502 - ADJUST CATCH BASIN - EACH	1.00	\$600.00	\$600.00
20701 - TERRACE SEEDING - S.Y.	110.00	\$3.00	\$330.00
21061 - EROSION MATTING, CLASS I, URBAN TYPE A - S.Y.	110.00	\$4.00	\$440.00
30101 - #4 EPOXY COATED PAVEMENT TIE - EACH	5.00	\$5.00	\$25.00
30301 - 5 INCH CONCRETE SIDEWALK - S.F.	1700.00	\$8.50	\$14,450.00
30302 - 7 INCH CONCRETE SIDEWALK & DRIVE - S.F.	1000.00	\$9.20	\$9,200.00
30330 - PROFILE SAWCUT - L.F.	50.00	\$30.00	\$1,500.00
30340 - CURB RAMP DETECTABLE WARNING FIELDS - S.F.	1688.00	\$6.00	\$10,128.00
30501 - REMOVE AND REPLACE 5 INCH CONCRETE SIDEWALK -			
SIDEWALK REPLACEMENT PROGRAM - S.F.	109150.00	\$9.26	\$1,010,729.00
30502 - REMOVE AND REPLACE 7 INCH CONCRETE SIDEWALK -			
SIDEWALK REPLACEMENT PROGRAM - S.F.	17800.00	\$9.85	\$175,330.00
30503 - REMOVE AND REPLACE CONCRETE STEPS - SIDEWALK			
REPLACEMENT PROGRAM - S.F.	25.00	\$50.00	\$1,250.00
30504 - REMOVE EXISTING ASPHALT SIDEWALK & DRIVEWAY -	,		
SIDEWALK REPLACEMENT PROGRAM - S.F.	150.00	\$5.00	\$750.00
30505 - REMOVE AND REPLACE CONCRETE CURB & GUTTER -			
SIDEWALK REPLACEMENT PROGRAM - L.F.	400.00	\$40.00	\$16,000.00
30506 - RESET BRICK PAVERS - SIDEWALK REPLACEMENT			
PROGRAM - S.F.	75.00	\$30.00	\$2,250.00
40202 - HMA PAVEMENT 4 LT 58-28 S - SY	260.00	\$50.00	\$13,000.00
40364 - ADJUST INLET CASTING, TYPE "H" - RESURFACING - EACH	1.00	\$250.00	\$250.00
90001 - HES CONCRETE, REMOVE AND REPLACE 7 INCH			
CONCRETE SIDEWALK - SIDEWALK REPLACEMENT PROGRAM -			
S.F.	100.00	\$12.00	\$1,200.00
90002 - BUS PAD - S.F.	4100.00	\$12.00	\$49,200.00
28 Items	Totals		\$1,315,507.00



# Department of Public Works Engineering Division

Robert F. Phillips, P.E., City Engineer

Clty-County Building, Room 115 210 Martin Luther King, Jr. Boulevard Madison, Wisconsin 53703 Phone: (608) 266-4751 Fax: (608) 264-9275 engineering@cityofmadison.com www.cltyofmadison.com/engineering Assistant City Engineer Gregory T. Fries, P.E. Kathleen M. Cryan

Principal Engineer 2 Christopher J. Petykowski, P.E. John S. Fahrney, P.E.

Principal Engineer 1 Christina M. Bachmann, P.E. Mark D. Moder, P.E. Janet Schmidt, P.E.

Facilities & Sustainability Jeanne E. Hoffman, Manager

Mapping Section Manager Eric T. Pederson, P.S. Financial Manager Steven B. Danner-Rivers

### BIENNIAL BID BOND

Raymond P. Cattell, Inc.

(a corporation of the State of <u>Wisconsin</u> (individual), (partnership), (hereinafter referred to as the "Principal") and The Ohio Casualty Insurance Company

a corporation of the State of <u>New Hampshire</u> (hereinafter referred to as the "Surety") and licensed to do business in the State of Wisconsin, are held and firmly bound unto the City of Madison, Wisconsin (hereinafter referred to as the "City"), in the sum equal to the individual proposal guaranty amounts of the total bid or bids of the Principal herein accepted by the City, for the payment of which the Principal and the Surety hereby jointly and severally bind ourselves, our heirs, executors, administrators, successors and assigns.

The condition of this obligation is that the Principal has submitted to the City certain bids for projects from the time period of February 1, 2018 through February 1, 2020

If the Principal is awarded the contract(s) by the City and, within the time and manner required by law after the prescribed forms are presented for its signature, the Principal enters into (a) written contract(s) in accordance with the bid(s), and files with the City its bond(s) guaranteeing faithful performance and payment for all labor and materials, as required by law, or if the City rejects all bids for the work described, then this obligation shall be null and void; otherwise, it shall remain in full force and effect.

In the event the Principal shall fail to execute and deliver the contract(s) or the performance and payment bond(s), all within the time specified or any extension thereof, the Principal and Surety agree jointly and severally to pay to the City within ten (10) calendar days of written demand a total equal to the sum of the individual proposal guaranty amounts of the total bid(s) as liquidated damages.

The Surety, for value received, hereby agrees that the obligations of it and its bond shall be in no way impaired or affected by any extension of time within which the City may accept a bid, and the Surety does hereby waive notice of any such extension.

This bond may be terminated by the Surety upon giving thirty (30) days written notice to the City of its intent to terminate this bond and to be released and discharged therefrom, but such termination shall not operate to relieve or discharge the Surety from any liability already accrued or which shall accrue before tlle expiration of such thirty (30) day period.

IN WITNESS WHEREOF, the Principal and the Surety have hereunto set their hands and seals, and such of them as are corporations have caused their corporate seals to be hereto affixed and these presents to be signed by their proper officers, on the day and year set forth below.

DATE

#### PRINCIPAL

Raymond P. Cattell COMPANY NAME AFFIX SEAL

Bν AND TITLE

#### SURETY

The Ohio Casualty Insurance Company COMPANY NAME AFFIX SEAL

February 1, 2018

February 1, 2018 DATE

Attorney-In-Fact By SIGNATURE AND TITLE

This certifies that I have been duly licensed as an agent for the Surety in Wisconsin under National Provider No. 14840439 for the year 2018 and appointed as attorney in fact with authority to execute this bid bond, which power of attorney has not been revoked.

February 1, 2018 DATE

AGENT SIGNATURE

828 John Nolen Drive ADDRESS

Madison, WI 53713 CITY, STATE AND ZIP CODE

608-288-2893 TELEPHONE NUMBER

Note to Surety and Principal: Any bid submitted which this bond guarantees may be rejected if the Power of Attorney form showing that the Agent of Surety is currently authorized to execute bonds on behalf of Surety is not attached to this bond.

# CERTIFICATE OF BIENNIAL BID BOND

TIME PERIOD- VALID (FROM/TO) February 1, 2018 - February 1, 2020 NAME OF SURETY The Ohio Casualty Insurance Company NAME OF CONTRACTOR Raymond P. Cattell, Inc. CERTIFICATE HOLDER City of Madison, Wisconsin

This is to certify that a biennial bid bond issued by the above-named Surety is currently on file with the City of Madison.

This certificate is issued as a matter of information and conveys no rights upon the certificate holder and does not amend, extend or alter the coverage of the biennial bid bond.

Cancellation: Should the above policy be cancelled before the expiration date, the issuing Surety will give thirty (30) days written notice to the certificate holder indicated above.

SIGNATURE OF AUTHORIZED CONTRACTOR REPRESENTATIVE

February 1, 2018 DATE THIS POWER OF ATTORNEY IS NOT VALID UNLESS IT IS PRINTED ON RED BACKGROUND. This Power of Attorney limits the acts of those named herein, and they have no authority to bind the Company except in the manner and to the extent herein stated.

Certificate No. 7989373

Liberty Mutual Insurance Company

The Ohio Casualty Insurance Company

West American Insurance Company

# POWER OF ATTORNEY

KNOWN ALL PERSONS BY THESE PRESENTS: That The Ohio Casually Insurance Company is a corporation duly organized under the laws of the State of New Hampshire, that Liberty Mutual Insurance Company is a corporation duly organized under the laws of the State of Massachusetts, and West American Insurance Company is a corporation duly organized under the laws of the State of Indiana (herein collectively called the "Companies"), pursuant to and by authority herein set forth, does hereby name, constitute and appoint, Michael J. Moore; Travis Schreiber; Richard F. Kekula; Kim E. Schwenn; Trisha Stark; Michael R. Zahn; Julie Zimmerman

all of the city of <u>Madison</u>, state of <u>W1</u> each individually if there be more than one named, its true and lawful attorney-in-fact to make, execute, seal, acknowledge and deliver, for and on its behalf as surety and as its act and deed, any and all undertakings, bonds, recognizances and other surety obligations, in pursuance of these presents and shall be as binding upon the Companies as if they have been duly signed by the president and attested by the secretary of the Companies in their own proper persons.

IN WITNESS WHEREOF, this Power of Attorney has been subscribed by an authorized officer or official of the Companies and the corporate seals of the Companies have been affixed thereto this 24th day of January 2018

INSU, VING INSI 1919 1991 1912 VOIAN SACHUS

ŝŝ

STATE OF PENNSYLVANIA

COUNTY OF MONTGOMERY

The Ohio Casualty Insurance Company Liberty Mutual Insurance Company West American Insurance Company

David M. Carey, Assistant Secretary

On this 24th day of January \_\_\_\_\_, 2018, before me personally appeared David M. Carey, who acknowledged himself to be the Assistant Secretary of Liberty Mutual Insurance Company, The Ohio Casualty Company, and West American Insurance Company, and that he, as such, being authorized so to do, execute the foregoing instrument for the purposes therein contained by signing on behalf of the corporations by himself as a duly authorized officer.

IN WITNESS WHEREOF, I have hereunto subscribed my name and affixed my notarial seal at King of Prussia, Pennsylvania, on the day and year first above written.

GA PAS ONWe OI ARY PUR

Notarial Seal Teresa Pastella, Notary Public Upper Merion Twp., Montgomery County My Commission Expires March 28, 2021 Member, Pennsylvania Association of Notaries

COMMONWEALTH OF PENNSYLVANIA

Teresa Pastella, Notary Public

This Power of Attorney is made and executed pursuant to and by authority of the following By-laws and Authorizations of The Ohio Casualty Insurance Company, Liberty Mutual Insurance Company, and West American Insurance Company which resolutions are now in full force and effect reading as follows:

ARTICLE IV – OFFICERS – Section 12. Power of Attorney. Any officer or other official of the Corporation authorized for that purpose in writing by the Chairman or the President, and subject to such limitation as the Chairman or the President may prescribe, shall appoint such attorneys-in-fact, as may be necessary to act in behalf of the Corporation to make, execute, seal, acknowledge and deliver as surety any and all undertakings, bonds, recognizances and other surety obligations. Such attorneys-in-fact, subject to the limitations set forth in their respective powers of attorney, shall have full power to bind the Corporation by their signature and execution of any such instruments and to attach thereto the seal of the Corporation. When so executed, such instruments shall be as binding as if signed by the President and attested to by the Secretary. Any power or authority granted to any representative or attorney-in-fact under the provisions of this article may be revoked at any time by the Board, the Chairman, the President or by the officer or officers granting such power or authority.

ARTICLE XIII – Execution of Contracts – SECTION 5. Surety Bonds and Undertakings. Any officer of the Company authorized for that purpose in writing by the chairman or the president, and subject to such limitations as the chairman or the president may prescribe, shall appoint such attorneys-in-fact, as may be necessary to act in behalf of the Company to make, execute, seal, acknowledge and deliver as surety any and all undertakings, bonds, recognizances and other surety obligations. Such attorneys-in-fact subject to the limitations set forth in their respective powers of attorney, shall have full power to bind the Company by their signature and execution of any such instruments and to attach thereto the seal of the Company. When so executed such instruments shall be as binding as if signed by the president and attested by the secretary.

Certificate of Designation – The President of the Company, acting pursuant to the Bylaws of the Company, authorizes David M. Carey, Assistant Secretary to appoint such attorneys-infact as may be necessary to act on behalf of the Company to make, execute, seal, acknowledge and deliver as surely any and all undertakings; bonds, recognizances and other surety obligations.

Authorization – By unanimous consent of the Company's Board of Directors, the Company consents that facsimile or mechanically reproduced signature of any assistant secretary of the Company, wherever appearing upon a certified copy of any power of attorney issued by the Company in connection with surety bonds, shall be valid and binding upon the Company with the same force and effect as though manually affixed.

I, Renee C, Llewellyn, the undersigned, Assistant Secretary, The Ohio Casualty Insurance Company, Liberty Mutual Insurance Company, and West American Insurance Company do hereby certify that the original power of attorney of which the foregoing is a full, true and correct copy of the Power of Attorney executed by said Companies, is in full force and effect and has not been revoked.

IN TESTIMONY WHEREOF, I have hereunto set my hand and affixed the seals of said Companies this 15 day of	February, 2018
SULTY INSURAL SUCCEMENTED SUCCEMENTSURAL SUCCEMENTSURAL	Can Course
$\begin{pmatrix} O \\ 0 \\ H \\ H$	By:

1-610-832-8240 between 9:00 am and 4:30 pm EST on any business day. Ca Power of Attorney S 2 dity of val the the 0

### SECTION H: AGREEMENT

THIS AGREEMENT made this <u>11</u> day of <u>Apri</u> in the year Two Thousand and Eighteen between <u>RAYMOND P. CATTELL, INC.</u> hereinafter called the Contractor, and the City of Madison, Wisconsin, hereinafter called the City.

WHEREAS, the Common Council of the said City of Madison under the provisions of a resolution adopted <u>APRIL 10, 2018</u>, and by virtue of authority vested in the said Council, has awarded to the Contractor the work of performing certain construction.

NOW, THEREFORE, the Contractor and the City, for the consideration hereinafter named, agree as follows:

1. **Scope of Work.** The Contractor shall, perform the construction, execution and completion of the following listed complete work or improvement in full compliance with the Plans, Specifications, Standard Specifications, Supplemental Specifications, Special Provisions and contract; perform all items of work covered or stipulated in the proposal; perform all altered or extra work; and shall furnish, unless otherwise provided in the contract, all materials, implements, machinery, equipment, tools, supplies, transportation, and labor necessary to the prosecution and completion of the work or improvements:

## ANNUAL CONSTRUCTION AND RECONSTRUCTION OF CONCRETE SIDEWALK AND INCIDENTAL CONCRETE CURB & GUTTER WORK ORDERED (DISTRICT 16) BY THE COMMON COUNCIL CONTRACT NO. 8074

- 2. **Completion Date/Contract Time.** Construction work must begin within seven (7) calendar days after the date appearing on mailed written notice to do so shall have been sent to the Contractor and shall be carried on at a rate so as to secure full completion <u>SEE SPECIAL PROVISIONS</u>, the rate of progress and the time of completion being essential conditions of this Agreement.
- 3. **Contract Price.** The City shall pay to the Contractor at the times, in the manner and on the conditions set forth in said specifications, the sum of <u>ONE MILLION THREE HUNDRED</u> <u>FIFTEEN THOUSAND FIVE HUNDRED SEVEN AND NO/100</u> (\$1,315,507.00) Dollars being the amount bid by such Contractor and which was awarded to him/her as provided by law.
- 4. Affirmative Action. In the performance of the services under this Agreement the Contractor agrees not to discriminate against any employee or applicant because of race, religion, marital status, age, color, sex, disability, national origin or ancestry, income level or source of income, arrest record or conviction record, less than honorable discharge, physical appearance, sexual orientation, gender identity, political beliefs, or student status. The Contractor further agrees not to discriminate against any subcontractor or person who offers to subcontract on this contract because of race, religion, color, age, disability, sex, sexual orientation, gender identity or national origin.

The Contractor agrees that within thirty (30) days after the effective date of this agreement, the Contractor will provide to the City Affirmative Action Division certain workforce utilization statistics, using a form to be furnished by the City.

If the contract is still in effect, or if the City enters into a new agreement with the Contractor, within one year after the date on which the form was required to be provided, the Contractor will provide updated workforce information using a second form, also to be furnished by the City. The second form will be submitted to the City Affirmative Action Division no later than one year after the date on which the first form was required to be provided. The Contractor further agrees that, for at least twelve (12) months after the effective date of this contract, it will notify the City Affirmative Action Division of each of its job openings at facilities in Dane County for which applicants not already employees of the Contractor are to be considered. The notice will include a job description, classification, qualifications and application procedures and deadlines. The Contractor agrees to interview and consider candidates referred by the Affirmative Action Division if the candidate meets the minimum qualification standards established by the Contractor, and if the referral is timely. A referral is timely if it is received by the Contractor on or before the date started in the notice.

#### Articles of Agreement Article I

The Contractor shall take affirmative action in accordance with the provisions of this contract to insure that applicants are employed, and that employees are treated during employment without regard to race, religion, color, age, marital status, disability, sex, sexual orientation, gender identity or national original and that the employer shall provide harassment free work environment for the realization of the potential of each employee. Such action shall include, but not be limited to, the following: employment, upgrading, demotion or transfer, recruitment or recruitment advertising, layoff or termination, rates of pay or other forms of compensation and selection for training including apprenticeship insofar as it is within the control of the Contractor. The Contractor agrees to post in conspicuous places available to employees and applicants notices to be provided by the City setting out the provisions of the nondiscrimination clauses in this contract.

#### Article II

The Contractor shall in all solicitations or advertisements for employees placed by or on behalf of the Contractors state that all qualified or qualifiable applicants will be employed without regard to race, religion, color, age, marital status, disability, sex, sexual orientation, gender identity or national origin.

#### Article III

The Contractor shall send to each labor union or representative of workers with which it has a collective bargaining agreement or other contract or understanding a notice to be provided by the City advising the labor union or worker's representative of the Contractor's equal employment opportunity and affirmative action commitments. Such notices shall be posted in conspicuous places available to employees and applicants for employment.

#### Article V

The Contractor agrees that it will comply with all provisions of the Affirmative Action Ordinance of the City of Madison, including the contract compliance requirements. The Contractor agrees to submit the model affirmative action plan for public works contractors in a form approved by the Affirmative Action Division Manager.

#### Article VI

The Contractor will maintain records as required by Section 39.02(9)(f) of the Madison General Ordinances and will provide the City Affirmative Action Division with access to such records and to persons who have relevant and necessary information, as provided in Section 39.02(9)(f). The City agrees to keep all such records confidential, except to the extent that public inspection is required by law.

## Article VII

In the event of the Contractor's or subcontractor's failure to comply with the Equal Employment Opportunity and Affirmative Action Provisions of this contract or Section 39.03 and 39.02 of the Madison General Ordinances, it is agreed that the City at its option may do any or all of the following:

- 1. Cancel, terminate or suspend this Contract in whole or in part.
- 2. Declare the Contractor ineligible for further City contracts until the Affirmative Action requirements are met.
- 3. Recover on behalf of the City from the prime Contractor 0.5 percent of the contract award price for each week that such party fails or refuses to comply, in the nature of liquidated damages, but not to exceed a total of five percent (5%) of the contract price, or five thousand dollars (\$5,000), whichever is less. Under public works contracts, if a subcontractor is in noncompliance, the City may recover liquidated damages from the prime Contractor in the manner described above. The preceding sentence shall not be construed to prohibit a prime Contractor from recovering the amount of such damage from the non-complying subcontractor.

#### Article VIII

The Contractor shall include the above provisions of this contract in every subcontract so that such provisions will be binding upon each subcontractor. The Contractor shall take such action with respect to any subcontractor as necessary to enforce such provisions, including sanctions provided for noncompliance.

#### Article IX

The Contractor shall allow the maximum feasible opportunity to small business enterprises to compete for any subcontracts entered into pursuant to this contract. (In federally funded contracts the terms "DBE, MBE and WBE" shall be substituted for the term "small business" in this Article.)

5. Substance Abuse Prevention Program Required. Prior to commencing work on the Contract, the Contractor, and any Subcontractor, shall have in place a written program for the prevention of substance abuse among its employees as required under Wis. Stat. Sec. 103.503.

## 6. **Contractor Hiring Practices.**

## Ban the Box - Arrest and Criminal Background Checks. (Sec. 39.08, MGO)

This provision applies to all prime contractors on contracts entered into on or after January 1, 2016, and all subcontractors who are required to meet prequalification requirements under MGO 33.07(7)(I), MGO as of the first time they seek or renew pre-qualification status on or after January 1, 2016. The City will monitor compliance of subcontractors through the pre-qualification process.

a. **Definitions.** For purposes of this section, "Arrest and Conviction Record" includes, but is not limited to, information indicating that a person has been questioned, apprehended, taken into custody or detention, held for investigation, arrested, charged with, indicted or tried for any felony, misdemeanor or other offense pursuant to any law enforcement or military authority.

"Conviction record" includes, but is not limited to, information indicating that a person has been convicted of a felony, misdemeanor or other offense, placed on probation, fined, imprisoned or paroled pursuant to any law enforcement or military authority. "Background Check" means the process of checking an applicant's arrest and conviction record, through any means.

- **b. Requirements.** For the duration of this Contract, the Contractor shall:
  - 1. Remove from all job application forms any questions, check boxes, or other inquiries regarding an applicant's arrest and conviction record, as defined herein.
  - 2. Refrain from asking an applicant in any manner about their arrest or conviction record until after conditional offer of employment is made to the applicant in question.
  - 3. Refrain from conducting a formal or informal background check or making any other inquiry using any privately or publicly available means of obtaining the arrest or conviction record of an applicant until after a conditional offer of employment is made to the applicant in question.
  - 4. Make information about this ordinance available to applicants and existing employees, and post notices in prominent locations at the workplace with information about the ordinance and complaint procedure using language provided by the City.
  - 5. Comply with all other provisions of Sec. 39.08, MGO.
- **c. Exemptions:** This section shall not apply when:
  - 1. Hiring for a position where certain convictions or violations are a bar to employment in that position under applicable law, or
  - 2. Hiring a position for which information about criminal or arrest record, or a background check is required by law to be performed at a time or in a manner that would otherwise be prohibited by this ordinance, including a licensed trade or profession where the licensing authority explicitly authorizes or requires the inquiry in question.

To be exempt, Contractor has the burden of demonstrating that there is an applicable law or regulation that requires the hiring practice in question, if so, the contractor is exempt from all of the requirements of this ordinance for the position(s) in question.

## ANNUAL CONSTRUCTION AND RECONSTRUCTION OF CONCRETE SIDEWALK AND INCIDENTAL CONCRETE CURB & GUTTER WORK ORDERED (DISTRICT 16) BY THE COMMON COUNCIL CONTRACT NO. 8074

IN WITNESS WHEREOF, the Contractor has hereunto set his/her hand and seal and the City has caused these presents to be sealed with its corporate seal and to be subscribed by its Mayor and City Clerk the day and year first above written.

Witness Date	Company Name President	Date 4/11/(8
Witness Date	Secretary REA 3	Date
CITY OF MADISON, WISCONSIN Provisions have been made to pay the liability that will accrue under this contract. Finance Director	Approved as to form:	

۰.,

Bond # 354-221-94

## SECTION I: PAYMENT AND PERFORMANCE BOND

KNOW ALL MEN BY THESE PRESENTS, that we <u>RAYMOND P. CATTELL, INC.</u> as principal, and <u>The Ohio casually insurane compage</u>

Company of <u>New Hangshive</u> as surety, are held and firmly bound unto the City of Madison, Wisconsin, in the sum of <u>ONE MILLION THREE HUNDRED FIFTEEN THOUSAND FIVE</u> <u>HUNDRED SEVEN AND NO/100</u> (\$1,315,507.00) Dollars, lawful money of the United

States, for the payment of which sum to the City of Madison, we hereby bind ourselves and our respective executors and administrators firmly by these presents.

The condition of this Bond is such that if the above bounden shall on his/her part fully and faithfully perform all of the terms of the Contract entered into between him/herself and the City of Madison for the construction of:

## ANNUAL CONSTRUCTION AND RECONSTRUCTION OF CONCRETE SIDEWALK AND INCIDENTAL CONCRETE CURB & GUTTER WORK ORDERED (DISTRICT 16) BY THE COMMON COUNCIL CONTRACT NO. 8074

in Madison, Wisconsin, and shall pay all claims for labor performed and material furnished in the prosecution of said work, and save the City harmless from all claims for damages because of negligence in the prosecution of said work, and shall save harmless the said City from all claims for compensation (under Chapter 102, Wisconsin Statutes) of employees and employees of subcontractor, then this Bond is to be void, otherwise of full force, virtue and effect.

۰.

Countersigned:	RAYMOND P. CATTELL, INC.	
<u>Snl</u>	Company Name (Principal)	
Secretary TREASURER	President	Seal
Approved as to form:	The Ohio Casualty Insware Company	
E City Attorney	Surety Salary Employee Commission By <u>Lia L</u> Attorney-in-Fact rideel & Cab	Seal

This certifies that I have been duly licensed as an agent for the above company in Wisconsin under National Producer Number <u>14840439</u> for the year <u>2=18</u>, and appointed as attorney-in-fact with authority to execute this payment and performance bond which power of attorney has not been revoked.

Date

3

12. UL

Agent Signature

THIS POWER OF ATTORNEY IS NOT VALID UNLESS IT IS PRINTED ON RED BACKGROUND. This Power of Attorney limits the acts of those named herein, and they have no authority to bind the Company except in the manner and to the extent herein stated. Certificate No. 7989380 Liberty Mutual Insurance Company The Ohio Casualty Insurance Company West American Insurance Company POWER OF ATTORNEY KNOWN ALL PERSONS BY THESE PRESENTS: That The Ohio Casualty Insurance Company is a corporation duly organized under the laws of the State of New Hampshire, that Liberty Mutual Insurance Company is a corporation duly organized under the laws of the State of Massachusetts, and West American Insurance Company is a corporation duly organized under the laws of the State of Indiana (herein collectively called the "Companies"), pursuant to and by authority herein set forth, does hereby name, constitute and appoint. Michael J. Moore; Travis Schreiber; Richard F. Kekula; Kim E. Schwenn; Trisha Stark; Michael R. Zahn; Julie Zimmerman all of the city of Madison , state of WI each individually if there be more than one named, its true and lawful attorney-in-fact to make, execute, seal, acknowledge and deliver, for and on its behalf as surety and as its act and deed, any and all undertakings, bonds, recognizances and other surety obligations, in pursuance of these presents and shall be as binding upon the Companies as if they have been duly signed by the president and attested by the secretary of the Companies in their own proper persons. IN WITNESS WHEREOF, this Power of Attorney has been subscribed by an authorized officer or official of the Companies and the corporate seals of the Companies have been affixed thereto this 24th day of January 2018 To confirm the validity of this Power of Attorney call 1-610-832-8240 between 9:00 am and 4:30 pm EST on any business day. INSUR The Ohio Casualty Insurance Company Liberty Mutual Insurance Company 1919 1912 1991 West American Insurance Company WOIMU guarantees Bv: David M. Carey, Assistant Secretary STATE OF PENNSYLVANIA SS COUNTY OF MONTGOMERY On this 24th day of January \_2018, before me personally appeared David M. Carey, who acknowledged himself to be the Assistant Secretary of Liberty Mutual Insurance Company, The Ohio Casualty Company, and West American Insurance Company, and that he, as such, being authorized so to do, execute the foregoing instrument for the purposes rate or residual value therein contained by signing on behalf of the corporations by himself as a duly authorized officer. IN WITNESS WHEREOF, I have hereunto subscribed my name and affixed my notarial seal at King of Prussia, Pennsylvania, on the day and year first above written. SA PAS COMMONWEALTH OF PENNSYLVANIA Notarial Seal 11AN Teresa Pastella, Notary Public OF Upper Merion Twp., Montgomery County Teresa Pastella, Notary Public My Commission Expires March 28, 2021 Member, Pennsylvania Association of Notaries AV PI This Power of Attorney is made and executed pursuant to and by authority of the following By-laws and Authorizations of The Ohio Casualty Insurance Company, Liberty Mutual Insurance Company, and West American Insurance Company which resolutions are now in full force and effect reading as follows: Interest ARTICLE IV - OFFICERS - Section 12. Power of Attorney. Any officer or other official of the Corporation authorized for that purpose in writing by the Chairman or the President, and subject to such limitation as the Chairman or the President may prescribe, shall appoint such attorneys-in-fact, as may be necessary to act in behalf of the Corporation to make, execute, seal, acknowledge and deliver as surety any and all undertakings, bonds, recognizances and other surety obligations. Such attorneys-in-fact, subject to the limitations set forth in their respective powers of attorney, shall have full power to bind the Corporation by their signature and execution of any such instruments and to attach thereto the seal of the Corporation, When so rate. executed, such instruments shall be as binding as if signed by the President and attested to by the Secretary. Any power or authority granted to any representative or attorney-in-fact under the provisions of this article may be revoked at any time by the Board, the Chairman, the President or by the officer or officers granting such power or authority. currency ARTICLE XIII - Execution of Contracts - SECTION 5. Surety Bonds and Undertakings. Any officer of the Company authorized for that purpose in writing by the chairman or the president, and subject to such limitations as the chairman or the president may prescribe, shall appoint such attorneys-in-fact, as may be necessary to act in behalf of the Company to make, execute, seal, acknowledge and deliver as surety any and all undertakings, bonds, recognizances and other surety obligations. Such attorneys-in-fact subject to the limitations set forth in their respective powers of attorney, shall have full power to bind the Company by their signature and execution of any such instruments and to attach thereto the seal of the Company. When so executed such instruments shall be as binding as if signed by the president and attested by the secretary. Certificate of Designation - The President of the Company, acting pursuant to the Bylaws of the Company, authorizes David M. Carey, Assistant Secretary to appoint such attorneys-infact as may be necessary to act on behalf of the Company to make, execute, seal, acknowledge and deliver as surety any and all undertakings, bonds, recognizances and other surety obligations. Authorization - By unanimous consent of the Company's Board of Directors, the Company consents that facsimile or mechanically reproduced signature of any assistant secretary of the Company, wherever appearing upon a certified copy of any power of attorney issued by the Company in connection with surety bonds, shall be valid and binding upon the Company with the same force and effect as though manually affixed. I, Renee C. Llewellyn, the undersigned, Assistant Secretary, The Ohio Casualty Insurance Company, Liberty Mutual Insurance Company, and West American Insurance Company do hereby certify that the original power of attorney of which the foregoing is a full, true and correct copy of the Power of Attorney executed by said Companies, is in full force and effect and has not been revoked

IN TESTIMONY WHEREOF, I have hereunto set my hand and affixed the seals of said Companies this 112 day of \_\_\_\_\_

LMS\_12873\_022017

note, loan, letter of credit,

Not valid for mortgage,

Renee C. Llewellyn, Assistant Secretary

Ву

77 of 250

\$1,315,507.00 FILE

## BID OF RAYMOND P. CATTELL, INC.

2018

## PROPOSAL, CONTRACT, BOND AND SPECIFICATIONS

FOR

## ANNUAL CONSTRUCTION AND RECONSTRUCTION OF CONCRETE SIDEWALK AND INCIDENTAL CONCRETE CURB & GUTTER WORK ORDERED (DISTRICT 16) BY THE COMMON COUNCIL

## CONTRACT NO. 8074

## **MUNIS NO. 11770**

IN

## MADISON, DANE COUNTY, WISCONSIN

AWARDED BY THE COMMON COUNCIL MADISON, WISCONSIN ON APRIL 10, 2018

> CITY ENGINEERING DIVISION 1600 EMIL STREET MADISON, WISCONSIN 53713

https://bidexpress.com/login

## ANNUAL CONSTRUCTION AND RECONSTRUCTION OF CONCRETE SIDEWALK AND INCIDENTAL CONCRETE CURB & GUTTER WORK ORDERED (DISTRICT 16) BY THE COMMON COUNCIL CONTRACT NO. 8074

## INDEX

SECTION A: ADVERTISEMENT FOR BIDS AND INSTRUCTIONS TO BIDDERS	.A-1
SECTION B: PROPOSAL SECTION	.B-1
SECTION C: SMALL BUSINESS ENTERPRISE	C-1
SECTION D: SPECIAL PROVISIONS	D-1
ECTION E: BIDDER'S ACKNOWLEDGEMENT	.E-1
ECTION F: BEST VALUE CONTRACTING	.F-1
ECTION G: BID BOND	G-1
ECTION H: AGREEMENT	H-1
ECTION I: PAYMENT AND PERFORMANCE BOND	

This Proposal, and Agreement have been prepared by:

## CITY ENGINEERING DIVISION CITY OF MADISON MADISON, DANE COUNTY, WISCONSIN

i

stat

Robert F. Phillips, P.E., City Engineer

RFP: WJM

## SECTION A: ADVERTISEMENT FOR BIDS AND INSTRUCTIONS TO BIDDERS

## REQUEST FOR BID FOR PUBLIC WORKS CONSTRUCTION CITY OF MADISON, WISCONSIN

## A BEST VALUE CONTRACTING MUNICIPALITY

PROJECT NAME:	ANNUAL CONSTRUCTION AND RECONSTRUCTION OF CONCRETE SIDEWALK AND INCIDENTAL CONCRETE CURB & GUTTER WORK ORDERED (DISTRICT 16) BY THE COMMON COUNCIL
CONTRACT NO.:	8074
SBE GOAL	7%
BID BOND	5%
SBE PRE BID MEETING (1:00 P.M.)	03/09/2018
PREQUALIFICATION APPLICATION DUE (2:00 P.M.)	03/08/2018
BID SUBMISSION (2:00 P.M.)	03/15/2018
BID OPEN (2:30 P.M.)	03/15/2018
PUBLISHED IN WSJ	03/01/2018 & 03/08/2018

SBE PRE BID MEETING: Representatives of the Affirmative Action Department will be present to discuss the Small Business Enterprise requirements at 1600 Emil Street, Madison Wisconsin.

PREQUALIFICATION APPLICATION: Forms are available on our website, <u>www.cityofmadison.com/business/pw/forms.cfm</u>. If not currently prequalified in the categories listed in Section A, an amendment to your Prequalification will need to be submitted prior to the same due date. Postmark is not applicable.

<u>BIDS TO BE SUBMITTED</u> by hand to 1600 EMIL ST., MADISON, WI 53713 or online at <u>www.bidexpress.com</u>.

THE BID OPENING is at 1600 EMIL ST., MADISON, WI 53713.

## STANDARD SPECIFICATIONS

The City of Madison's Standard Specifications for Public Works Construction - 2018 Edition, as supplemented and amended from time to time, forms a part of these contract documents as if attached hereto.

These standard specifications are available on the City of Madison Public Works website, <u>www.cityofmadison.com/Business/PW/specs.cfm</u>.

The Contractor shall review these Specifications prior to preparation of proposals for the work to be done under this contract, with specific attention to Article 102, "BIDDING REQUIREMENTS AND CONDITIONS" and Article 103, "AWARD AND EXECUTION OF THE CONTRACT." For the convenience of the bidder, below are highlights of three subsections of the specifications.

## SECTION 102.1: PRE-QUALIFICATION OF BIDDERS

In accordance with Wisconsin State Statutes 66.0901 (2) and (3), all bidders must submit to the Board of Public Works proof of responsibility on forms furnished by the City. The City requires that all bidders be qualified on a biennial basis.

Bidders must present satisfactory evidence that they have been regularly engaged in the type of work specified herein and they are fully prepared with necessary capital, materials, machinery and supervisory personnel to conduct the work to be contracted for to the satisfaction of the City. All bidders must be pre-

qualified by the Board of Public Works for the type of construction on which they are bidding prior to the opening of the bid.

In accordance with Section 39.02(9)(a)I. of the General Ordinances, all bidders shall submit in writing to the Affirmative Action Division Manager of the City of Madison, a Certificate of Compliance or an Affirmative Action Plan at the same time or prior to the submission of the proof of responsibility forms.

The bidder shall be disqualified if the bidder fails to or refuses to, prior to opening of the bid, submit a Certificate of compliance, Affirmative Action Plan or Affirmative Action Data Update, as applicable, as defined by Section 39.02 of the General Ordinances (entitled Affirmative Action) and as required by Section 102.11 of the Standard Specifications.

## SECTION 102.4 PROPOSAL

No bid will be accepted that does not contain an adequate or reasonable price for each and every item named in the Schedule of Unit Prices.

A lump sum bid for the work in accordance with the plans and specifications is required. The lump sum bid must be the same as the total amounts bid for the various items and it shall be inserted in the space provided.

All papers bound with or attached to the proposal form are considered a part thereof and must not be detached or altered when the proposal is submitted. The plans, specifications and other documents designated in the proposal form will be considered a part of the proposal whether attached or not.

A proposal submitted by an individual shall be signed by the bidder or by a duly authorized agent. A proposal submitted by a partnership shall be signed by a member/partner or by a duly authorized agent thereof. A proposal submitted by a corporation shall be signed by an authorized officer or duly authorized registered agent of such corporation, and the proposal shall show the name of the State under the laws of which such corporation was chartered. The required signatures shall in all cases appear in the space provided thereof on the proposal.

Each proposal shall be placed, together with the proposal guaranty, in a sealed envelope, so marked as to indicate name of project, the contract number or option to which it applies, and the name and address of the Contractor or submitted electronically through Bid Express (<u>www.bidexpress.com</u>). Proposals will be accepted at the location, the time and the date designated in the advertisement. Proposals received after the time and date designated will be returned to the bidder unopened.

#### SECTION 102.5: BID DEPOSIT (PROPOSAL GUARANTY)

All bids, sealed or electronic, must be accompanied with a Bid Bond equal to at least 5% of the bid or a Certificate of Annual/Biennial Bid Bond or certified check, payable to the City Treasurer. Bid deposit of the successful bidders shall be returned within forty-eight (48) hours following execution of the contract and bond as required.

## MINOR DISCREPENCIES

Bidder is responsible for submitting all forms necessary for the City to determine compliance with State and City bidding requirements. Nothwithstanding any language to the contrary contained herein, the City may exercise its discretion to allow bidders to correct or supplement submissions after bid opening, if the minor discrepancy, bid irregularity or omission is insignificant and not one related to price, quality, quantity, time of completion or performance of the contract.

## Bidders for this Contract(s) must be Pre-Qualified for at least one of the following type(s) of construction denoted by an $\boxtimes$

<u>Buil</u> 101 120		<u>g Demolition</u>   Asbestos Removal   House Mover	110		Building Demolition
Stre	et.	Utility and Site Construction			
201		Asphalt Paving	265		Retaining Walls, Precast Modular Units
205		Blasting		_	Retaining Walls, Reinforced Concrete
210		Boring/Pipe Jacking			Sanitary, Storm Sewer and Water Main
215		Concrete Paving			Construction
220	$\boxtimes$	Con: Sidewalk/Curb & Gutter/Misc. Flat Work	276		Sawcutting
221		Concrete Bases and Other Concrete Work	280	$\Box$	Sewer Lateral Drain Cleaning/Internal TV Insp.
222		Concrete Removal	285		Sewer Lining
225		Dredging	290		
230		Fencing			Soil Borings
235		Fiber Optic Cable/Conduit Installation			Soil Nailing
240		Grading and Earthwork			Storm & Sanitary Sewer Laterals & Water Svc.
241		Horizontal Saw Cutting of Sidewalk	310	_	
242		Infrared Seamless Patching			Street Lighting
245		Landscaping, Maintenance			Tennis Court Resurfacing
246		Ecological Restoration	320		Traffic Signals
250		Landscaping, Site and Street	325	Ц	Traffic Signing & Marking
251		Parking Ramp Maintenance			Tree pruning/removal
252		Pavement Marking	333	Ц	Tree, pesticide treatment of
255		Pavement Sealcoating and Crack Sealing			Trucking
260		Petroleum Above/Below Ground Storage	340	Ш	Utility Transmission Lines including Natural Gas,
~~~	_	Tank Removal/Installation			Electrical & Communications
262		Playground Installer	399	L	Other
Brid	ae	Construction			
501		Bridge Construction and/or Repair			
		g Construction		_	
401	$\Box$	Floor Covering (including carpet, ceramic tile installation,			Metals
	_	rubber, VCT	440	_	
402		Building Automation Systems	445		
403	_	Concrete			Pump Repair
404		Doors and Windows		_	Pump Systems
405		Electrical - Power, Lighting & Communications	460		
410		Elevator - Lifts			Tower Crane Operator
412		Fire Suppression	461	Ц	Solar Photovoltaic/Hot Water Systems
413		Furnishings - Furniture and Window Treatments			Soil/Groundwater Remediation
415	Ц	General Building Construction, Equal or Less than \$250,000			Warning Sirens
420	Ц	General Building Construction, \$250,000 to \$1,500,000			Water Supply Elevated Tanks
425		General Building Construction, Over \$1,500,000			Water Supply Wells
428		Glass and/or Glazing	480	Ш	Wood, Plastics & Composites - Structural &
429		Hazardous Material Removal		-	Architectural
430		Heating, Ventilating and Air Conditioning (HVAC)	499	П	Other
433		Insulation - Thermal			
435		Masonry/Tuck pointing			
State	- 0	f Wisconsin Certifications			
1		Class 5 Blaster - Blasting Operations and Activities 2500 feet	and clo	ser	to inhabited buildings for quarries, open pits and
'	L	road cuts.		000	to initialized buildings for quartes, open pits and
2	Π	Class 6 Blaster - Blasting Operations and Activities 2500 feet a	and clo	ser	to inhabited buildings for trenches, site
4	<u> </u>	excavations, basements, underwater demolition, underground			
3		Class 7 Blaster - Blasting Operations and Activities for structure			
Ŭ		the objects or purposes listed as "Class 5 Blaster or Class 6 B			and the inneight, bridges, teners, and any of
4		Petroleum Above/Below Ground Storage Tank Removal and I			(Attach copies of State Certifications )
5	Н	Hazardous Material Removal (Contractor to be certified for ask			
5	ليتيا	of Health Services, Asbestos and Lead Section (A&LS).) See t			
		www.dhs.wisconsin.gov/Asbestos/Cert. State of Wisconsin Pe			
		attached.	anna		er, aboutor abatement optimolite must be
6	П	Certification number as a Certified Arborist or Certified Tree W	lorker :	35 2	dministered by the International Society of
-	اسما	Arboriculture		u	
7		Pesticide application (Certification for Commercial Applicator F	For Hire	e wi	th the certification in the category of turf and
			ATOD		

landscape (3.0) and possess a current license issued by the DATCP)
8 State of Wisconsin Master Plumbers License.

**SECTION B: PROPOSAL** 

# Please refer to the Bid Express Website at <u>https://bidexpress.com</u> look up contract number and go to Section B: Proposal Page

You can access all City of Madison bid solicitations for FREE at www.bidexpress.com

Click on the "Register for Free" button and follow the instructions to register your company and yourself. You will be asked for a payment subscription preference, since you may wish to bid online someday. Simply choose the method to pay on a 'per bid' basis. This requires no payment until / unless you actually bid online. You can also choose the monthly subscription plan at this time. You will, however, be asked to provide payment information. Remember, you can change your preference at anytime. You will then be able to complete your free registration and have full access to the site. Your free access does not require completion of the 'Digital ID' process, so you will have instant access for viewing and downloading. To be prepared in case you ever do wish to bid online, you may wish to establish your digital ID also, since you cannot bid without a Digital ID.

If you have any problems with the free registration process, you can call the bidexpress help team, toll free at 1-888-352-2439 (option 1, option1).

## SECTION C: SMALL BUSINESS ENTERPRISE

## Instructions to Bidders City of Madison SBE Program Information

## 2 Small Business Enterprise (SBE) Program Information

### 2.1 Policy and Goal

The City of Madison reaffirms its policy of nondiscrimination in the conduct of City business by maintaining a procurement process which remains open to all who have the potential and ability to sell goods and services to the City. It is the policy of the City of Madison to allow Small Business Enterprises (SBE) maximum feasible opportunity to participate in City of Madison contracting. The bidder acknowledges that its bid has been submitted in accordance with the SBE program and is for the public's protection and welfare.

Please refer to the "ADVERTISEMENT FOR BIDS" for the goal for the utilization of SBEs on this project. SBEs may participate as subcontractors, vendors and/or suppliers, which provide a commercially useful function. The dollar value for SBE suppliers or 'materials only' vendors shall be discounted to 60% for purposes of meeting SBE goals.

A bidder which achieves or exceeds the SBE goal will be in compliance with the SBE requirements of this project. In the event that the bidder is unable to achieve the SBE goal, the bidder must demonstrate that a good faith effort to do so was made. Failure to either achieve the goal or demonstrate a good faith effort to do so will be grounds for the bidder being deemed a non-responsible contractor ineligible for award of this contract.

A bidder may count towards its attainment of the SBE goal only those expenditures to SBEs that perform a commercially useful function. For purposes of evaluating a bidder's responsiveness to the attainment of the SBE goal, the contract participation by an SBE is based on the percentage of the total base bid proposed by the Contractor. The total base bid price is inclusive of all addenda.

Work performed by an SBE firm in a particular transaction can be counted toward the goal only if it involves a commercially useful function. That is, in light of industry practices and other relevant considerations, does the SBE firm have a necessary and useful role in the transaction, of a kind for which there is a market outside the context of the SBE Program, or is the firm's role a superfluous step added in an attempt to obtain credit towards goals? If, in the judgment of the Affirmative Action Division, the SBE firm will not perform a commercially useful function in the transaction, no credit towards goals will be awarded.

The question of whether a firm is performing a commercially useful function is completely separate from the question of whether the firm is an eligible SBE. A firm is eligible if it meets the definitional criteria and ownership and control requirements, as set forth in the City of Madison's SBE Program.

If the City of Madison determines that the SBE firm is performing a commercially useful function, then the City of Madison must then decide what that function is. If the commercially useful function is that of an SBE vendor / supplier that regularly transacts business with the respective product, then the City of Madison will count 60% of the value of the product supplied toward SBE goals.

To be counted, the SBE vendor / supplier must be engaged in selling the product in question to the public. This is important in distinguishing an SBE vendor / supplier, which has a regular trade with a variety of customers, from a firm which performs supplier-like functions on an <u>ad hoc</u> basis or for only one or two contractors with whom it has a special relationship.

A supplier of bulk goods may qualify as an eligible SBE vendor / supplier if it either maintains an inventory or owns or operates distribution equipment. With respect to the distribution equipment; e.g., a fleet of trucks, the term "operates" is intended to cover a situation in which the supplier leases the equipment on a regular basis for its entire business. It is not intended to cover a situation in which the firm simply provides drivers for trucks owned or leased by another party; e.g., a prime contractor, or leases such a party's trucks on an <u>ad hoc</u> basis for a specific job.

If the commercially useful function being performed is not that of a qualified SBE vendor / supplier, but rather that of delivery of products, obtaining bonding or insurance, procurement of personnel, acting as a broker or manufacturer's representative in the procurement of supplies, facilities, or materials, etc., only the fees or commissions will apply towards the goal.

For example, a business that simply transfers title of a product from manufacturer to ultimate purchaser; e. g., a sales representative who re-invoices a steel product from the steel company to the Contractor, or a firm that puts a product into a container for delivery would not be considered a qualified SBE vendor / supplier. The Contractor would not receive credit based on a percentage of the cost of the product for working with such firms.

Concerning the use of services that help the Contractor obtain needed supplies, personnel, materials or equipment to perform a contract: only the fee received by the service provider will be counted toward the goal. For example, use of a SBE sales representative or distributor for a steel company, if performing a commercially useful function at all, would entitle the Contractor receiving the steel to count only the fee paid to the representative or distributor toward the goal. This provision would also govern fees for professional and other services obtained expressly and solely to perform work relating to a specific contract.

Concerning transportation or delivery services: if an SBE trucking company picks up a product from a manufacturer or a qualified vendor / supplier and delivers the product to the Contractor, the commercially useful function it is performing is not that of a supplier, but simply that of a transporter of goods. Unless the trucking company is itself the manufacturer or a qualified vendor / supplier in the product, credit cannot be given based on a percentage of the cost of the product. Rather, credit would be allowed for the cost of the transportation service.

The City is aware that the rule's language does not explicitly mention every kind of business that may contribute work on this project. In administering these programs, the City would, on a case-by-case basis, determine the appropriate counting formula to apply in a particular situation.

## 2.2 Contract Compliance

Questions concerning the SBE Program shall be directed to the Contract Compliance Officer of the City of Madison Department of Civil Rights, Affirmative Action Division, 210 Martin Luther King, Jr. Blvd., Room 523, Madison, WI 53703; telephone (608) 266-4910.

## 2.3 Certification of SBE by City of Madison

The Affirmative Action Division maintains a directory of SBEs which are currently certified as such by the City of Madison. Contact the Contract Compliance Officer as indicated in Section 2.2 to receive a copy of the SBE Directory or you may access the SBE Directory online at www.cityofmadison.com/dcr/aaTBDir.cfm.

All contractors, subcontractors, vendors and suppliers seeking SBE status must complete and submit the Targeted Business Certification Application to the City of Madison Affirmative Action Division by the time and date established for receipt of bids. A copy of the Targeted Business Certification Application is available by contacting the Contract Compliance Officer at the address and telephone indicated in Section 2.2 or you may Application the Targeted Business Certification online access at www.cityofmadison.com/dcr/aaTBDir.cfm. Submittal of the Targeted Business Certification Application by the time specified does not guarantee that the applicant will be certified as a SBE eligible to be utilized towards meeting the SBE goal for this project.

## 2.4 Small Business Enterprise Compliance Report

## 2.4.1 Good Faith Efforts

Bidders shall take all necessary affirmative steps to assure that SBEs are utilized when possible and that the established SBE goal for this project is achieved. A contractor who self performs a portion of the work, and is pre-qualified to perform that category of work, may subcontract that portion of the work, but shall not be required to do so. When a bidder is unable to achieve the established SBE goal, the bidder must demonstrate that a good faith effort to do so was made. Such a good faith effort should include the following:

- 2.4.1.1 Attendance at the pre-bid meeting.
- 2.4.1.2 Using the City of Madison's directory of certified SBEs to identify SBEs from which to solicit bids.
- 2.4.1.3 Assuring that SBEs are solicited whenever they are potential sources.
- 2.4.1.4 Referring prospective SBEs to the City of Madison Affirmative Action Division for certification.
- 2.4.1.5 Dividing total project requirements into smaller tasks and/or quantities, where economically feasible, to permit maximum feasible SBE participation.
- 2.4.1.6 Establishing delivery schedules, where requirements permit, which will encourage participation by SBEs.
- 2.4.1.7 Providing SBEs with specific information regarding the work to be performed.
- 2.4.1.8 Contacting SBEs in advance of the deadline to allow such businesses sufficient time to prepare a bid.
- 2.4.1.9 Utilizing the bid of a qualified and competent SBE when the bid of such a business is deemed reasonable (i.e. 5% above the lowest bidder), although not necessarily low.
- 2.4.1.10 Contacting SBEs which submit a bid, to inquire about the details of the bid and confirm that the scope of the work was interpreted as intended.
- 2.4.1.11 Completion of Cover Page (page C-6), Summary Sheet (page C-7) and SBE Contact Reports (pages C-8 and C9) if applicable.

## 2.4.2 Reporting SBE Utilization and Good Faith Efforts

The Small Business Enterprise Compliance Report is to be submitted by the <u>bidder</u> with the bid: This report is due by the specified bid closing time and date. Bids submitted without a completed SBE Compliance Report as outlined below may be deemed non-responsible and the bidder ineligible for award of this contract. Nothwithstanding any language to the contrary contained herein, the City may exercise its discretion to allow bidders to correct or supplement submissions after bid opening, if the minor discrepancy, bid irregularity or omission is insignificant and not one related to price, quality, quantity, time of completion, performance of the contract, or percentage of SBE utilization.

- 2.4.2.1 If the Bidder <u>meets or exceeds</u> the goal established for SBE utilization, the Small Business Enterprise Compliance Report shall consist of the following:
  - 2.4.2.1.1 Cover Page, Page C-6; and
  - 2.4.2.1.2 Summary Sheet, C-7.
- 2.4.2.2 If the bidder <u>does not meet</u> the goal established for SBE utilization, the Small Business Enterprise Compliance Report shall consist of the following:
  - 2.4.2.2.1 Cover Page, Page C-6;
  - 2.4.2.2.2 Summary Sheet, C-7; and
  - 2.4.2.2.3 **SBE Contact Report,** C-8 and C-9. (A <u>separate</u> Contact Report must be completed for <u>each applicable</u> SBE which is <u>not</u> utilized.)

## 2.5 Appeal Procedure

A bidder which does not achieve the established goal and is found non-responsible for failure to demonstrate a good faith effort to achieve such goal and subsequently denied eligibility for award of contract may appeal that decision to the Small Business Enterprises Appeals Committee. All appeals shall be made in writing, and shall be delivered to and received by the City Engineer no later than 4:30 PM on the third business day following the bidder's receipt of the written notification of ineligibility by the Affirmative Action Division Manager. Postmark not acceptable. The notice of appeal shall state the basis for the appeal of the decision of the Affirmative Action Division Manager. The Appeal shall take place in accordance with Madison General Ordinance 33.54.

## 2.6 SBE Requirements After Award of the Contract

The successful bidder shall identify SBE subcontractors, suppliers and vendors on the subcontractor list in accordance with the specifications. The Contractor shall submit a detailed explanation of any variances between the listing of SBE subcontractors, vendors and/or suppliers on the subcontractor list and the Contractor's SBE Compliance Report for SBE participation.

No change in SBE subcontractors, vendors and/or suppliers from those SBEs indicated in the SBE Compliance Report will be allowed without prior approval from the Engineer and the Affirmative Action Division. The contractor shall submit in writing to the City of Madison Affirmative Action Division a request to change any SBE citing specific reasons which necessitate such a change. The Affirmative Action Division will use a general test of reasonableness in approving or rejecting the contractor's request for change. If the request is approved, the Contractor will make every effort to utilize another SBE if available. The City will monitor the project to ensure that the actual percentage commitment to SBE firms is carried out.

## 2.7 SBE Definition and Eligibility Guidelines

A Small Business Enterprise is a business concern awarded certification by the City of Madison. For the purposes of this program a Small Business Enterprise is defined as:

- A. An independent business operated under a single management. The business may not be a subsidiary of any other business and the stock or ownership may not be held by any individual or any business operating in the same or a similar field. In determining whether an entity qualifies as a SBE, the City shall consider all factors relevant to being an independent business including, but not limited to, the date the business was established, adequacy of its resources for the work in which it proposes to involve itself, the degree to which financial, equipment leasing and other relationships exist with other ineligible firms in the same or similar lines of work. SBE owner(s) shall enjoy the customary incidents of ownership and shall share in the risks and profits commensurate with their enjoyment interests, as demonstrated by an examination of the substance rather than form or arrangements that may be reflected in its ownership documents.
- B. A business that has averaged no more than \$4.0 million in annual gross receipts over the prior three year period and the principal owner(s) do not have a personal net worth in excess of \$1.32 million.

Firm and/or individuals that submit fraudulent documents/testimony may be barred from doing business with the City and/or forfeit existing contracts.

SBE certification is valid for one (1) year unless revoked.

## SECTION D: SPECIAL PROVISIONS

## ANNUAL CONSTRUCTION AND RECONSTRUCTION OF CONCRETE SIDEWALK AND INCIDENTAL CONCRETE CURB & GUTTER WORK ORDERED (DISTRICT 16) BY THE COMMON COUNCIL CONTRACT NO. 8074

It is the intent of these Special Provisions to set forth the final contractual intent as to the matter involved and shall prevail over the Standard Specifications and plans whenever in conflict therewith. In order that comparisons between the Special Provisions can be readily made, the numbering system for the Special Provisions is equivalent to that of the Specifications.

Whenever in these Specifications the term "Standard Specifications" appears, it shall be taken to refer to the City of Madison Standard Specifications for Public Works Construction and Supplements thereto.

## SECTION 102.12: BEST VALUE CONTRACTING

This Contract shall be considered a Best Value Contract if the Contractor's bid is equal to or greater than \$61,000 for a single trade contract; or equal to or greater than \$297,500 for a multi-trade contract pursuant to MGO 33.07(7).

## SECTION 104 SCOPE OF WORK

The Contractor shall perform repair work throughout Aldermanic District 16. This work includes replacing defective sidewalk, curb and gutter, sidewalk ramps including truncated domes (supplied by the City of Madison) and associated work. A list of repair locations and an area map have been provided within these Special Provisions for reference.

The Contractor shall also install new sidewalk at those locations designated by the Common Council, and as directed by the Engineer.

## SECTION 104.4 INCREASE OR DECREASE QUANTITIES

The Contractor shall note that some bid item quantities may increase or decrease based on what is encountered in the field. If the actual field conditions vary from the plan quantity, no additional compensation shall be given for increasing or decreasing quantities. Any overruns shall be paid for under the appropriate bid item(s) without any penalty or change to the bid item price for the associated bit item. The Contractor shall not be reimbursed for any deletions to the contract. No change to the unit bid price will be allowed for changes to the quantities.

The City reserves the authority to delete or add any number of these systems from the Contract. Should this occur the Contractor shall not be eligible for any additional compensation for the remainder of the systems.

## SECTION 104.10 CLEANING UP

Remaining concrete dust and slurry shall be cleaned and removed from sidewalk surface as well as surrounding railings, sidewalk, pavement, driveways, landscaping, or other objects in the vicinity of work upon completion of concrete sawcutting.

Excess concrete from finishing operations and from spillage into SASs and inlets and on adjacent sidewalk and/or street shall be removed immediately.

This work shall be incidental to operations connected with this contract.

## SECTION 105.12 COOPERATION OF THE CONTRACTOR

The City of Madison has been given to understand that work may be undertaken by others in approximately the same time frame in District 16 as this proposed project. This contract shall not be responsible for removing/replacing sidewalk within the limits of the other reconstruction projects. A separate contract shall be awarded to sawcut trip hazards. This work may be ongoing at the same time. It shall be the Contractor's responsibility to verify this information and subsequent changes in the scheduling of the work by others and to make corrections in his/her construction timetable as required. The Contractor shall coordinate the work under this contract with the work by others stated below.

Sidewalk and curb repair/replacement projects including: \*Horizontal Sawcutting of Concrete Sidewalk (Contracts 8076 & 8077) \*Sidewalk and Curb & Gutter, and Concrete Pavement Patches, Citywide Installation and Repair -2018 (Contract 8075) \*Sidewalk Ordered 2018, District 3 (Contract 8073) \*Public Works Projects in District 16

Projects and/or Streets may be deleted or added to the above list.

## SECTION 107.1 PUBLIC CONVENIENCE AND SAFETY

The Contractor shall strictly adhere to Section 182.0175, Wisconsin Statutes, regarding notification and location of utilities, including but not limited to three working days advance notice. The Contractor shall notify the Diggers Hotline at 1-800-242-8511 before moving onto and starting work on each of the various streets.

The Contractor shall schedule the operations so as to cause a minimum of interruption, interference or disturbance to the operation of stores, businesses, office buildings, hotels, churches, etc., and to allow access by pedestrians and emergency, delivery and service vehicles at all times.

The contractor shall coordinate work with other construction projects in District 16 so that sidewalk is open on one side of the street at all times.

The contractor shall not work on sidewalks on streets within two blocks of schools while in session.

If sidewalk exists on both sides of any given block, the Contractor shall complete all repairs and reopen the sidewalk on one side of the block before beginning repairs on the opposite side of the block.

The Contractor shall not progress through the Aldermanic District in a random fashion. A single ward of the district shall be completed before moving into another ward unless otherwise directed by the Engineer.

The Contractor shall properly barricade and light all work areas in accordance with the City of Madison Standards for Sidewalk and Bike Closures and the State of Wisconsin Standard Detail Drawing S.D.D. 15D30-1.

Access to all driveways within the project limits shall be maintained whenever possible. During times when work is through a driveway or will prevent access to driveways, the Contractor shall notify all residents, a minimum of 48 hours in advance, if vehicular access cannot be provided to their property. All residential driveway access shall be restored within ten (10) days of removal, including concrete cure time and asphalt paving.

Access to commercial driveways and multi-family units shall be maintained at all times unless arrangements are made with the property owner and approved by the Engineer. No additional compensation shall be given for maintaining access.

At locations with sidewalk repairs through driveways, if curing concrete is not in place prior to the weekend, <sup>3</sup>/<sub>4</sub>" crushed stone or crushed concrete shall be furnished and installed by the Contractor to allow for weekend access unless otherwise directed by the Engineer. All cost for the furnishing and installation and removal of <sup>3</sup>/<sub>4</sub>" crushed stone or crushed concrete shall be incidental to the various items of construction.

## SECTIONS 107.2 PROTECTION AND RESTORATION OF PROPERTY AND PROPERTY MONUMENTS

Care shall be taken not to disturb property irons, sodded areas, landscaping, and retaining walls on private property. The Contractor shall use care around all existing trees, plantings, fences, walls, steps and driveways that are to remain. Damage to these items during construction shall be repaired or replaced at the Contractor's expense.

Sidewalk forms, form pins and all other items incidental to the work shall not be left or stored on the sidewalk or on private property.

#### SECTION 107.6 DUSTPROOFING

Whenever sawcutting of concrete is required, the sawcutting shall be done by a means that will eliminate any dust.

The Contractor shall take all necessary steps to control dust arising from operations connected with this contract. When ordered by the Engineer, the Contractor shall dustproof the construction area by using power sweepers and water. Dustproofing shall be incidental with operations connected with this contract.

## SECTION 107.7 MAINTENANCE OF TRAFFIC

Lane closures on arterial and collector streets shall require a Traffic Control Plan approved by Tom Mohr, City Traffic Engineering, <u>tmohr@cityofmadison.com</u>, 267-8725 The Contractor shall not start work within the arterial or collector street lane closure area until the Traffic Engineering Department has approved the Traffic Control Plan and traffic control devices have been installed, in accordance with the approved plan. Failure of the Contractor to obtain approval of a Traffic Control Plan, as specified above, may prevent the Contractor from starting work and shall be considered a delay of the project, caused by the Contractor. Peak hour traffic restrictions may apply as directed by the Traffic Engineer.

No work shall occur during peak hour traffic times on collector and arterial streets and as directed by the Engineer. Peak hour traffic times are 7:00 a.m. to 8:30 a.m. and 4:00 p.m. to 5:30 p.m.

On-street parking may be removed by the Contractor to facilitate sidewalk construction and maintain traffic flow. The Contractor shall notify the Traffic Engineering Department forty-eight (48) hours in advance of proposed parking removal. The Contractor shall obtain from the City and place "No Parking" portables, "No Parking" cardboard signs or meter bags whichever is applicable for the particular street. "No Parking" must be posted in advance of construction.

On streets without time restricted parking, the Contractor shall post said streets at least forty eight (48) hours prior to beginning work with "No Parking" signs legibly marked with the date and time of restricted parking. The Contractor shall notify the Police Department Traffic Bureau at 266-4622 during regular hours or the Police Dispatcher after regular hours stating the construction company name, the contract number, the street or streets posted, the time and date posted, and shall request the police department personnel check the posting.

On streets with time restricted parking, the Contractor shall post said street at least twelve hours prior to beginning work with "No Parking" signs legibly marked with the date and time of restricted parking. The Contractor shall notify the Police Department Traffic Bureau at 266-4622 during regular hours or the Police Dispatcher after regular hours stating the construction company name, the contract number, the

street or streets posted, the time and date posted, and shall request the police department personnel check the posting.

On all streets where residential permit parking is allowed, the Contractor shall post said street at least forty-eight (48) hours prior to beginning work with "No Parking" signs legibly marked with the date and time of restricted parking. Residential permit parking zones are indicated with a zone number on a lower corner of the permanent time restriction sign. The Contractor shall notify the Police Department Traffic Bureau at 266-4622 during regular hours or the Police Dispatcher after regular hours stating the construction company name, the contract number, the street or streets posted, the time and date posted, and shall request the police department personnel check the posting.

"No Parking" signs shall be posted a minimum of three (3) feet above curb elevations. If no work is begun on the posted street within two (2) days of the posted start date, the Contractor shall remove the "No Parking" signs and repost the street when ready to begin work on that street.

The Contractor shall maintain two-way traffic during the performance of all work covered by the contract.

Traffic control shall consist of furnishing and maintaining all provisions for traffic control in accordance with the Federal Highway Administrations "Manual on Uniform Traffic Control Devices" (MUTCD) and the City of Madison Standards for sidewalk and bikeway closures and the State of Wisconsin Standard Detail Drawing S.D.D. 15D 30-1.

No construction equipment or materials shall be stored in the peak hour restriction roadway or street right-of-way that is open to traffic during non-working hours.

The work shall be arranged so that there is a minimum of interference with ingress and egress to private property. The Contractor shall furnish and install 3/4" crushed stone or crushed concrete on walkways and driveways as directed by the Engineer. All costs for this work shall be incidental to the various items of construction.

This contract does not include a separate contract item for Traffic Control. All the work herein before prescribed, required and performed will not be separately measured for payment, but will be considered incidental to other items in the contract.

## SECTION 107.8 NOTIFICATION WHEN CLOSING STREET

The Contractor shall not remove traffic signs. For removal and replacement of traffic and parking signs, contact the City of Madison Traffic Engineering Operations, 1120 Sayle Street, 266-4767, 8:00 a.m. to 4:00 p.m., a minimum of one (1) working day in advance of when any existing signs need to be removed. This service is provided free of charge. If the Contractor removes the signs, the Contractor will be billed for the reinstallation of, and any damage to, to signing equipment.

#### SECTION 107.9 BARRICADES, WARNING SIGNS AND FLAGMEN

Should the Contractor require occupying a lane of traffic during non-peak hours, an electric arrow board and appropriate signing will be required. The cost of the arrow board and signing shall be at the Contractor's expense.

The Contractor shall barricade and light all work areas in accordance with the Federal Highway Administrations "Manual on Uniform Traffic Control Devices" (MUTCD).

Electric lighting (flashers) shall be used for lighting of work areas. Type II barricades shall be used for all work in the sidewalk, drive apron, and curb and gutter area. All costs pertaining to the above work shall be at the Contractors expense.

## SECTION 109.2 PROSECUTION OF THE WORK

The Contractor shall begin work for this project on or before **MAY 7, 2018**. Work shall begin only after the start work letter is received. If it is desirable to begin work before the above-mentioned date, the Contractor shall establish a mutually acceptable date with the City Engineer. The Contractor shall limit workdays to 7:00 a.m. to 7:00 p.m. No work shall be allowed on Sundays and holidays unless approved by the Engineer.

## All work shall be completed on or before SEPTEMBER 28, 2018.

The Contractor shall work such overtime as required by the Engineer to meet the requirements of this project at no additional cost to the City.

- A. In the event that the Contractor fails to shown an acceptable rate of progress, the Contractor will be notified in writing of such and have seven (7) calendar days in which to resume work. Failure to respond to said notice, would subject the Contractor to paragraph C. of this section.
- B. The Contractor shall furnish a minimum of one (1) complete working crew in order to insure the completion of the work contemplated by this contract.

A complete working crew shall consist of at least the following personnel:

- 1. One Foreman
- 2. One Cement Finisher
- 3. Two Laborers for Concrete Work
- 4. Grading force sufficient to prepare sufficient grade ahead of form setting and concrete work in order that concrete work shall not be delayed.
- 5. Backfilling and cleanup force sufficient to restore disturbed areas within one (1) work day after concrete is cured.
- C. There shall be deducted from any monies due or that may become due the Contractor, the sum of \$425.00 for each and every work day that the Contractor shall fail to provide the working forces as specified in paragraph B above. This sum shall be considered and treated not as a penalty but as fixed, agreed and liquidated damages due the City of Madison from the Contractor by reason of inconvenience to the public, added costs of engineering and supervision, maintenance of detours and other items which have caused an expenditure of public funds resulting from his/her failure to comply with the requirements of paragraph A above.
- D. Where any deductions from or forfeitures of payment in connection with the work of this contract are duly and properly declared or imposed against the Contractor, in accordance with the terms of this contract, State Laws, or Ordinances of the City, the total amount thereof may be withheld from any money whatsoever due or to become due the Contractor under the contract, and when deducted, shall be deemed and taken as payment in such amount.
- E. A "Work Day" shall be any day that a Contractor can work on a project and it would or does necessitate an Engineer or Inspector on the project for any part of the day. If inclement weather curtails construction, the Engineer shall decide what portion, if any part of a day, shall be called a "Work Day". Work days may be counted to the nearest

one-half day. A record of work days shall be kept on the job by the Engineer or Inspector.

## SECTION 109.3 LIMITATIONS OF OPERATIONS

Sidewalk and driveway aprons in residential areas shall be replaced within three (3) work days after it has been made impassable or removed.

Sidewalk, driveways, and drive aprons adjoining multi-family units and business properties shall be replaced within twenty-four (24) hours after being made impassable or removed. This does not eliminate the requirement for maintaining driveway access to multi-family unit and commercial properties at all times as described in Section 107.1 within these Special Provisions.

The Contractor shall properly barricade all work areas until all patching, topsoil, seed and matting work is complete.

## SECTION 109.14 MOBILIZATION

This contract does not include a separate contract item for Mobilization. All the work herein before prescribed, required and performed will not be separately measured for payment, but will be considered incidental to other items in the contract.

## SECTION 201 EXCAVATION CUT

The cost of excavating and preparation of subgrade including subbase, backfilling, and disposal of surplus materials shall be incidental to the new sidewalk Bid Items 5-Inch Concrete Sidewalk and 7-Inch Concrete Sidewalk & Drive.

At locations where excavation is required at a depth greater than seven (7) inches for 5-Inch Concrete Sidewalk, the amount over seven inches shall be paid for at the unit price as Excavation Cut and the difference to be backfilled shall be paid for at the unit price as Crushed Stone.

At locations where excavation is required at a depth greater than nine (9) inches for 7-Inch Concrete Sidewalk and Drive, the amount over nine inches shall be paid for at the unit price as Excavation Cut and the difference to be backfilled shall be paid for at the unit price as Crushed Stone.

## SECTION 210 EROSION CONTROL

Material stored at the project site, for use as backfill materials shall be stored in such a manner that will not result in runoff of stockpiled material into streets or drainage facilities in the event of rain. Excavated materials and imported backfill materials stored on street and sidewalks pavements shall be removed from the street and sidewalk pavements by hand shoveling and brooming at the end of each work day.

#### SECTION 301.8 PROTECTION OF THE CONCRETE

The Contractor shall protect all concrete work subjected to cold weather. Protection of same shall be done in accordance with Madison Standard Specifications. The Contractor shall protect all concrete work against damage or defacement of any kind until it has been accepted by the City. Concrete not acceptable to the Engineer, shall be removed and replaced, or repaired to the satisfaction of the Engineer. All costs pertaining to the above work shall be at the Contractor's expense.

## SECTION 303 CONCRETE SIDEWALKS, CONCRETE DRIVEWAYS, CONCRETE MOUNTABLE MEDIAN ISLAND NOSE AND STEPS OF CONCRETE MASONRY

Existing concrete, asphalt mixes, or other types of material used to shim raised sidewalks, shall be removed from adjacent sidewalk stones prior to placing new sidewalk.

All debris shall be removed from excavated areas prior to placement of the topsoil, crushed stone, and asphalt material.

Where directed by the Engineer, and in accordance with the requirements of Section 302.2(d) and 303.2(d) of the Standard Specifications, the Contractor shall install expansion joint filler.

## SECTION 303.2(n) CURB RAMP DETECTABLE WARNING FIELD

### MATERIALS

This section shall be revised to include The City of Madison shall furnish the Detectable Warning Fields.

The Contractor shall contact City of Madison Engineering Services, 1600 Emil Street, 608-266-4430, during regular business hours, a minimum of one working day in advance to schedule pick-up of the cast iron plates. The Contractor shall pick up the cast iron plates between the hours of 7:30 a.m. and 8:00 a.m.

SECTION 305.2 REMOVE & REPLACE 5 INCH CONCRETE SIDEWALK-SIDEWALK REPLACEMENT PROGRAM; REMOVE & REPLACE 7 INCH CONCRETE SIDEWALK-SIDEWALK REPLACEMENT PROGRAM

## DESCRIPTION

All sidewalk removed at crosswalks shall be replaced with 7 inches of concrete.

#### METHOD OF MEASUREMENT

Remove & Replace 7 Inch Concrete Sidewalk-Sidewalk Replacement Program shall be measured by the square foot.

#### BASIS OF PAYMENT

All sidewalks removed at crosswalks as provided above shall be paid for at the unit price of Remove & Replace 7 Inch Concrete Sidewalk-Sidewalk Replacement Program.

#### SECTION 402 ASPHALT CONSTRUCTION

Asphalt pavement, installed with this contract, shall conform to all the pertinent requirements of Section 402 of the Standard Specifications except as modified herein.

For temporary sidewalks the mixture shall be installed one (1) inch in compacted thickness and to the width designated in the field by the Engineer. The existing base or foundation shall be leveled and mechanically compacted.

Patching along curb and gutter, driveways, sidewalks, and other areas shall be done at the locations and to dimensions and depths as laid out in the field by the Engineer. Tack coat shall be applied to all adjacent existing concrete and Asphalt surfaces.

The unit price bid for HMA pavement shall include the cost of tack coat materials.

## BID ITEM 40202 - HMA PAVEMENT 4 LT 58-28 S

## METHOD OF MEASUREMENT

HMA Pavement 4 LT 58-28 S shall be measured by the area in square yard.

## BID ITEM 90001 - HIGH EARLY STRENGTH CONCRETE, REMOVE AND REPLACE 7-INCH CONCRETE SIDEWALK - SIDEWALK REPLACEMENT PROGRAM

The Contractor shall use high early strength concrete on driveways and sidewalks in areas designated by the Engineer.

## BID ITEM 90002 - BUS PAD

#### DESCRIPTION

This item involves the construction of new 5" concrete bus pads at locations specified in these Special Provisions. Additional locations may be added. Madison Metro staff will mark specific bus pad locations on the curb.

## METHOD OF PAYMENT

Bus Pad shall be measured by the area in square feet.

In cases where sidewalk is required to connect the bus pad to the mainline walk, it shall be paid in square feet under this item.

## **BASIS OF PAYMENT**

The contact price for Bus Pad, measured as provided above, shall be payment in full for the work as outlined above, including: excavation, disposal of removed material; preparation of subgrade including subbase; for furnishing and placing 5" concrete sidewalk, finishing and protecting; fill, topsoil, seed and matting, and for all labor, tools, equipment and incidentals necessary to complete the work.

	1 site				Distr		alk Repairs	
	Γ			1		Contract #	8074	
Ward		Address		Frontage	Remove & Replace Sidewalk (SF)	New Sidewalk (SF)	Bus Pads (SF)	Comments
001	6101	Arrowpoint	Way	Arrowpoint Way	28			
			<u> </u>	Arrowpoint Way	56			
			Way	Secret Garden Dr	25			At alley entrance.
			Way	Arrowpoint Way	25			
			Way	Arrowpoint Way	25 25			Catalina and Bautista corner.
	6134	and the second secon	Way Way	Catalina Pkwy Catalina Pkwy	25			Catalina and Bautista corner.
			Way	Arrowpoint Way	25			
			Way	Catalina Pkwy	80			median ramps
001	4657	Bautista Dr	r	Bautista Dr	50			
001	4657	Bautista Dr	r	Eagle Cave Dr	50			
	4657	Bautista Dr	-	Bautista Dr	100			
	4702	Bautista Dr		Bautista Dr	27			keystone
	4702	Bautista Dr		Bautista Dr	64			
	4702	Bautista Dr		Eagle Cave Dr	25 64			At driveway.
	4702 4710	Bautista Dr Bautista Dr		Bautista Dr Bautista Dr	35			At PL 4714, part of 7 total squares.
	4710	Bautista Dr		Bautista Dr	142			At PL 4710, part of 7 total squares.
	4714	Bautista Dr		Bautista Dr	50			
	4720	Bautista Dr		Bautista Dr	50			
001	4724	Bautista Dr	-	Bautista Dr	150			
	4732	Bautista Dr		Sledding Pkwy	50			
	4732	Bautista Dr		Bautista Dr	50			
	4732	Bautista Dr		Sledding Pkwy	50			· · · · · · · · · · · · · · · · · · ·
	4732 4801	Bautista Dr Bautista Dr		Bautista Dr Bautista Dr	50 64			
	4801	Bautista Dr		Bautista Dr	27			keystone
	4801	Bautista Dr		Bautista Dr	64			
	4630	A CONTRACTOR OF THE OWNER	······	Bellingrath St	50			
001	4642	Bellingrath S		Bellingrath St	50			
001	4701	Bellingrath S	it	Bellingrath St	25			
	4701		it	Eagle Cave Dr	25			
	4702		it .	Bellingrath St	50			
	4725			Bellingrath St Schutte Dr	25 25			
	4726 4726		it St	Bellingrath St	25			
	4734		it .	Schutte Dr	25			
	4734			Bellingrath St	25			
	4735	Bellingrath S		Bellingrath St	50			·
001	4758	Bellingrath S	it	Bellingrath St	25			
001			t	Bellingrath St	25			
		Bellingrath S		Bellingrath St	25			
			t	Bellingrath St	25			
	5211 5150	Bliss St Brandenburg	Way	Bliss St Brandenburg Way	100 20			At driveway. At PL 5154, part of 3 total squares.
	5150	Brandenburg		Brandenburg Way	55			At PL 5154, part of 3 total squares.
	5201	Brandenburg		Freese Ln	135			At PL 4705 Freese, part of 6 total squares.
	5201	Brandenburg		Freese Ln	25			
	5201	Brandenburg	·····	Brandenburg Way	25			
	5214	Brandenburg		Brandenburg Way	. 67			At PL 5220, part of 4 total squares.
	5220	Brandenburg		Brandenburg Way	25			At PL 5214, part of 4 total squares.
	5229	Brandenburg		Brandenburg Way	50			At PL 5233, part of 2 total squares.
001	5229	Brandenburg		Brandenburg Way	25			At driveway.
	5232	Brandenburg Brandenburg		Brandenburg Way Brandenburg Way	25 7			At driveway. At PL 5229, part of 2 total squares.
	5233 5248	Brandenburg	· · · · · · · · · · · · · · · · · · ·	Brandenburg Way Brandenburg Way	31			At PL 5229, part of 2 total squares.
	5252	Brandenburg		Brandenburg Way	20			At PL 5228, part of 2 total squares.
	5256	Brandenburg		Brandenburg Way	50			At driveway.
	5264	Brandenburg		Brandenburg Way	27			
001	5310	Brandenburg	Way	Hey Jude Ln	25			Lost Creek Park, frontage on Hey Jude.
		chner Ct		Freese Ln	25			
001		chner Ct		Buchner Ct	50			
			۲d ا	E Buckeye Rd	64			At Dusking bridge deak
	5921 E 5502	Buckeye F Calico Dr	۲d	E Buckeye Rd Marsh Rd	160 175			At Buckeye bridge deck Possible SAS adjust. Frontage of 4801 Marsh. Siggel Grove Condos.
	5502	Calico Dr		Dustin Ln	1/3	24		waterway
	5502	Calico Dr		Marsh Rd	75	A-T		Possible SAS adjust. Frontage of 4811 and 4813 Marsh. Siggel Grove Condos.
	5502	Calico Dr		Dustin Ln	25			At driveway, frontage of 4808 Dustin. Siggel Grove Condos.
001					100			By 4820

					Distr	ict 16 Sidew # Contract	•.	•
Ward		Address		Frontage	Remove & Replace Sidewalk (SF)	New Sidewalk (SF)	Bus Pads (SF)	Comments
001	5502	Calico	Dr	Dustin Ln	50			Frontage of 4802 Dustin. Siggel Grove Condos.
001	5505	Calico	Dr	Calico Dr	30			At driveway 5523 frontage. Siggel Grove Condos.
001	5505	Calico	Dr	Marsh Rd	132			
001	5518	Calico	Dr	Splint Rd	30			At driveway, frontage of 4820 Splint. Siggel Grove Condos.
001	5525	Calico	Dr	Marsh Rd		24		waterway
001	5525	Calico	Dr	Marsh Rd	133			
001 001	5525 5525	Calico Calico	Dr	Calico Dr	64 64			<u> </u>
001	5602	Calico	Dr -	Calico Dr Calico Dr	156			······································
	6001	Canyon	Pkwy	Siggelkow Run	64			
	6001	Canyon	Pkwy	Siggelkow Run	27			keystone
001	6001	Canyon	Pkwy	Siggelkow Run	64			
								Ramp at frontage of 6059 Canyon at Bautista intersection. Villas at Secret
001	6001	Canyon	Pkwy	Canyon Pkwy	50			Places Condos.
001	6026	Canyon	Pkwy	Bautista Dr	50			Ramp at NW corner of Canyon and Bautista intersection.
001	6026	Canyon	Pkwy	Canyon Pkwy	50			Ramp at NW corner of Canyon and Bautista intersection.
001	6102	Canyon	Pkwy	Canyon Pkwy	64			· ·
001	6102	Canyon	Pkwy	Canyon Pkwy	64			
001	6102	Canyon	Pkwy	Canyon Pkwy	53			
	6243	Canyon	Pkwy	Catalina Pkwy	25			
001	6243	Canyon	Pkwy	Canyon Pkwy	25			
001		Canyon	Pkwy	Canyon Pkwy	25			
	6301	Canyon	Pkwy	Canyon Pkwy	25	·		·
	4422	Catalina	Pkwy	Catalina Pkwy	100			רטות טעמטר וו טוונפצר טוי ווטרמן צוער טו כמנמותם טרנשצרוו צרטובי סמוערון מומי
	4425	Catalina	Pkwy	Catalina Pkwy	30			Deser
	4502	Catalina	Pkwy	Catalina Pkwy	25			
	4502	Catalina	Pkwy	Catalina Pkwy	25			
	4610	Catalina	Pkwy	Eagle Cave Dr		21		Waterway at outlot frontage, across from 6141 Eagle Cave.
	4832	Catalina	Pkwy	Catalina Pkwy	25			·
	4832	Catalina	Pkwy	Canyon Pkwy	25			
	5401 5402	Day Tripper Day Tripper	Dr Dr	Day Tripper Dr Hey Jude Ln	25 62			At PL 5401 Penny, part of 4 total squares.
		Day Tripper	Dr	Day Tripper Dr	100			
		schamp	Ct	Star Spangled Trl	50			
		Dream	Ln	Dream Ln	100			
		Dream	Ln	Dream Ln	25			
		Dream	Ln	Dream Ln	25			
001	4837	Dream	Ln	Rankin Rd	100	·		
001	4838	Dream	Ln	Calico Dr	156			
001	4901	Dream	Ln	Dream Ln	64			
001	4901	Dream	Ln	Dream Ln	64			
001	4902	Dream	Ln	Siggelkow Rd	64			
001		Dustin	Ln	Dustin Ln	30			
		Eagle Cave	Dr	Bellingrath St	25			······
		Eagle Cave	Dr	Eagle Cave Dr	25			
		Eagle Cave	Dr	Eagle Cave Dr	50			
		Eagle Cave	Dr	Eagle Cave Dr	50			·
		Eagle Cave	Dr	Secret Garden Dr	50			
		Eagle Cave	Dr	Eagle Cave Dr	50			
		Eagle Cave	Dr Dr	Bautista Dr	50 50			
		Eagle Cave Eagle Cave	Dr Dr	Bautista Dr Eagle Cave Dr	50			
		le Summit	 Ct	Eagle Summit Ct	50		{,	Yesterday Drive Condos.
		le Summit	Ct	Eagle Summit Ct	85			
		le Summit	Ct	Eagle Summit Ct	25		h	At commercial driveway.
		Eagles Perch	Dr	Eagles Perch Dr	25		ť	
		Freedom Ring	Rd	Freedom Ring Rd	80			
		Freedom Ring	Rd	Siggelkow Rd	80			
		Freedom Ring	Rd	Freedom Ring Rd	64			
		Freese	Ln	Freese Ln	12			At driveway. At PL 5201 Brandenburg, part of 6 total squares.
		Freese	Ln	Freese Ln	30			Broken water valve in sidewalk.
		Freese	Ln	Freese Ln	25		/	At commercial driveway. 1' x 1' asphalt repair. Oak Glen Condos.
001 (	4807	Freese	Ln	Freese Ln	30		/	At commercial driveway. 1' x 5' asphalt repair. Oak Glen Condos.
	1 Glo	ry Ct		Valor Way	25			
	_	Great Gray	Dr	Great Gray Dr		21		Naterway.
	5126	Great Gray	Dr	Great Gray Dr	55		/	At driveway 5130.
001	5165	Great Gray Great Gray	Dr Dr	Great Gray Dr Owl Creek Dr	25 50			·

				Distr	ict 16 Sidew Contract #	alk Repairs 8074	
	[			Remove &	New		
Ward	Address		Frontage	Replace Sidewalk (SF)	Sidewalk (SF)	Bus Pads (SF)	Comments
001	4413 Hey Jude	Ln	Hey Jude Ln	75			
	4330 Honeypie	Dr	Marsh Rd		21		Waterway on Marsh behind 4330/4326 Honeypie.
001	4406 Honeypie	Dr	Honeypie Dr	100			
	5429 Imagine	St	Imagine St	30			At driveway.
001	3841 Kipp 3841 Kipp	St St	Kipp St Kipp St	30 25			At commercial driveway.
	3841 Kipp 3841 Kipp	St	Kipp St	30			At commercial driveway.
	3760 Marsh	Rd	Marsh Rd	25			Top of ramp.
		t	Bellingrath St	25			
001	1 Matson C	it	Matson Ct	25			· · · · · · · · · · · · · · · · · · ·
~~~	6334 Millpond	Rd	Millpond Rd	100			
	4035 Owl Creek	Dr	Marsh Rd	59			pl@4101, 4 stones total
	4101 Owl Creek	Dr	Marsh Rd	59			pl@4035
	4201 Owl Creek	Dr	Owl Creek Dr	100			
	4201 Owl Creek 4201 Owl Creek	Dr Dr	Owl Creek Dr Owl Creek Dr	30 125			At commercial driveway.
	4201 Owl Creek	Dr	Eagle Summit Ct	25			At commercial driveway.
	4225 Owl Creek	Dr	Eagle Summit Ct	25			At commercial driveway.
	6101 Pacific Crest	Rd	Pacific Crest Rd	50			
	6101 Pacific Crest	Rd	Bautista Dr	- 50			
001	6102 Pacific Crest	Rd	Pacific Crest Rd	50			
	6102 Pacific Crest	Rd	Bautista Dr	50			
	5401 Penny	Ln	Hey Jude Ln	34			At PL 5402 Day Tripper, part of 4 total squares.
	3801 Savannah	Rd	Savannah Rd	100			
	4001 Savannah 4534 Secret Garden	Rd Dr	Savannah Rd Catalina Pkwy	100 25			
	4534 Secret Garden 4534 Secret Garden	Dr	Catalina Pkwy	25			
001	4534 Secret Garden	Dr	Catalina Pkwy	25			· · · · · · · · · · · · · · · · · · ·
	4701 Secret Garden	Dr	Eagle Cave Dr	50			
	4701 Secret Garden	Dr	Eagle Cave Dr	50			
001	4701 Secret Garden	Dr	Secret Garden Dr	50			
	4702 Secret Garden	Dr	Secret Garden Dr	64			
	4702 Secret Garden	Dr	Secret Garden Dr	64			
	4702 Secret Garden	Dr	Secret Garden Dr	27			keystone
001	4751 Secret Garden 4751 Secret Garden	Dr Dr	Secret Garden Dr Secret Garden Dr	27 64			keystone
	4751 Secret Garden	Dr	Secret Garden Dr	64			
	4752 Secret Garden	Dr	Secret Garden Dr	64			
	4752 Secret Garden	Dr	Secret Garden Dr	64	······		
001	4752 Secret Garden	Dr	Secret Garden Dr	27			keystone
	5206 Siggelkow	Rd	Siggelkow Rd	85			
	5206 Siggelkow	Rd	Siggelkow Rd		24		waterway
_	4902 Siggelkow	Run	Siggelkow Run	59			
	4902 Siggelkow	Run	Siggelkow Run	80			
	4902 Siggelkow 6001 Sledding	Run	Siggelkow Run Bautista Dr	64 50			Ramp to walkway between 4816 Bautista and 6055 Sledding.
	6001 Sledding 6001 Sledding	Pkwy Pkwy	Sledding Pkwy	50			Ramp to walkway between 4816 Bautista and 6055 Sledding. Ramp at park, west of 6025 Sledding, at Secret Garden intersection.
	6001 Sledding	Pkwy	Canyon Pkwy	64			city park
	6001 Sledding	Pkwy	Canyon Pkwy	64			city park
	6001 Sledding	Pkwy	Sledding Pkwy	25			Ramp at park, across from Bellingrath.
	6001 Sledding	Pkwy	Sledding Pkwy	25			Ramp at park, across from Bellingrath.
	6025 Sledding	Pkwy	Sledding Pkwy	50			
	6055 Sledding	Pkwy.	Sledding Pkwy	50			
	6055 Sledding	Pkwy	Bautista Dr	50			
	6102 Sledding	Pkwy	Siedding Pkwy	50			
	6102 Sledding 6127 Sledding	Pkwy Pkwy	Bautista Dr Bautista Dr	50 50			Ramp to walkway between 4807 and 4815 Bautista.
	4705 Splint	Rd	Splint Rd	25			Tamp to warkway between 4007 and 4013 Daulista.
	4658 Star Spangled	Trl	Star Spangled Trl	30			
	4665 Star Spangled	Trl	Brandenburg Way		24		waterway, next to 5264 Brandenburg Way
	4665 Star Spangled	Trl	Brandenburg Way	25			Frontage of outlot next to 5264 Brandenburg.
001	4601 Tradewinds	Pkwy	Tradewinds Pkwy	25			Outlot south of Tradewinds and Dutch Mill corner.
001	4724 Tradewinds	Pkwy	Tradewinds Pkwy	100			
		Pkwy	Tradewinds Pkwy	30			At commercial driveway.
001	4724 Tradewinds						
001 001 001	4725 Tradewinds	Pkwy	Tradewinds Pkwy	75			Vacant lot at SW corner Tradewinds and Galleon.
001 001 001 001	4725 Tradewinds 4801 Tradewinds	Pkwy	Tradewinds Pkwy	60			
001 001 001 001 001	4725 Tradewinds	·					Corner of ramp.

з.

	•••••				Distr	rict 16 Sidev Contract	valk Repair #8074	\$
Ward		Addr	ess	Frontage	Remove & Replace Sidewalk (SF)	New Sidewalk (SF)	Bus Pads (SF)	Comments
001		Tradewinds		Tradewinds Pkwy	25			At commercial driveway.
001	4802 4845	Tradewinds Tradewinds		Tradewinds Pkwy Tradewinds Pkwy	64 50			Vacant lot next to FGS Restoration.
001		Tradewinds		Tradewinds Pkwy	85			Vacant lot east of 4802.
001		Tradewinds	Pkwy	Tradewinds Pkwy	55			Vacant lot.
001			Pkwy	Tradewinds Pkwy	25	<u> </u>		Vacant lot.
001		Tradewinds Tradewinds	Pkwy Pkwy	Tradewinds Pkwy Tradewinds Pkwy	75	21		Vacant lot. Waterway. Vacant lot.
001		Tradewinds	Pkwy	Tradewinds Pkwy	<u> </u>	21		Waterway.
001		Tradewinds	Pkwy	Agriculture Dr	25			By 12 & 18 bridge, east side.
001		Tradewinds Tradewinds	Pkwy	Agriculture Dr	225			By 12/18 bridge deck, west side
001		Tradewinds	Pkwy Pkwy	Agriculture Dr	225			By 12/18 bridge deck,East side east side of Agriculture
001		Tradewinds	Pkwy	Agriculture Dr	27			east side of agriculture
001		Tradewinds	Pkwy	Agriculture Dr	27			
001		Tradewinds Tradewinds	Pkwy Pkwy	Tradewinds Pkwy Tradewinds Pkwy	50 25			Vacant lot.
001		Treichel	St	Brandenburg Way	100			
001.		Treichel	St	Treichel St	25			At driveway.
001 001		Treichel Treichel	St	Treichel St	25 100			At driveway.
001		Treichel	St	Treichel St	100			Private walk behind sidewgalk being removed
001	5101	Unity	Way	Unity Way	176			@dw
001	5135		Way	Unity Way	25			· · · · · · · · · · · · · · · · · · ·
001	1 Val 1 Val		Cir Cir	Valor Way Valor Way	25 25			
001	1 Val	or	Cir	Valor Cir	25			
001	2 Val		Cir	Valor Cir	25			
001 001	4301 4426		Way Way	Valor Way Crested Owl Ln	75	21		Waterway.
001	4514		Way	Valor Way	25			
001	4601		Way	Valor Way	50			
001	4602 4635		Way Way	Valor Way Valor Way	25 75			
001		Valor	Way	Valor Way	25			
		Valor	Way	Valor Way	50			Frontage across from 4739.
	4766 4818	Valor Valor	Way Waγ	Valor Way Valor Way	30	21		At alley entrance
	5217		Rd	Owl Creek Dr	50	~		At commercial driveway.
	5217		Rd	Voges Rd	75			
	5301 5401		Rd Rd	Owl Creek Dr Voges Rd		21 21		Waterway
	5401		Rd	Voges Rd	25	<u>~1</u>		
001	5401	Voges	Rd	Voges Rd	100			Possible SAS adjust.
	5401 6101	Voges Windmill	Rd Way	Marsh Rd Windmill Way	50 25			
		Windmill	Way	Bautista Dr	50			
001	6126	Windmill	Way	Windmill Way	25			
		Yesterday Yesterday	Dr Dr	Hey Jude Ln Yesterday Dr	75	21		Waterway.
		Yesterday	Dr	Honeypie Dr	50			
001	5433	Yesterday	Dr	Yesterday Dr	169			
		Yesterday	Dr	Marsh Rd	25			Width changes from E' to E!
		Yesterday Yesterday	Dr . Dr	Marsh Rd Marsh Rd	150	21		Width changes from 5' to 6' Waterway.
	2201	Advance	Rd	Advance Rd			300	(P4)-E SIDE OF ADVANCE RD, S OF HELGESEN RD-RAMP, CURB, BUS PAD
		Advance		Advance Rd		·		(P4)-E SIDE OF ADVANCE RD, S OF HELGESEN RD-RAMP, CURB, BUS PAD
		Advance Advance	Rd Rd	Helgesen Dr Helgesen Dr				(P3)-S SIDE OF HELGESEN RD, W OF ADVANCE RD-RAMP, BUS PAD (P3)-S SIDE OF HELGESEN RD, W OF ADVANCE RD-RAMP, CURB, BUS PAD
		Advance	Rd	Pflaum Rd				(Q1)-S SIDE OF PFLAUM RD, E OF ADVANCE RD-RAMP, CURB, SIDEWALK, BUS PAD
		Advance	Rd	Pflaum Rd			80	(Q1)-S SIDE OF PFLAUM RD, E OF ADVANCE RD-RAMP, CURB, SIDEWALK,BUS PAD
		Agriculture Agriculture		Agriculture Dr Pflaum Rd		21		(R2)-W SIDE OF AGRICULTURE DR, S OF PFLAUM RD- BUS PAD ONLY Waterway. State property non assess.
		Agriculture Agriculture		Agriculture Dr	50			Waterway. State property non assess. Utility manhole. State property non assess.
002	2601	Agriculture	Dr	Agriculture Dr		21		Waterway.
		Agriculture		Pflaum Rd	135			At commercial driveway. State property non assess.
002	2601	Agriculture	Dr	Agriculture Dr	L	1	100 (	R1)- E SIDE OF AGRICULTURE DR, N OF DAIRY DR- BUS PAD ONLY
				•		4		

				Dist	ict 16 Sidew Contract #	•	
Ward	Addres	55	Frontage	Remove & Replace Sidewalk (SF)	New Sidewalk (SF)	Bus Pads (SF)	Comments
002	2601 Agriculture	Dr	Pflaum Rd	30			State property non assess.
002	2602 Agriculture	Dr	Agriculture Dr	160			
002	2602 Agriculture	Dr	Dairy Dr		24		waterway
002	2702 Agriculture	Dr	Agriculture Dr	59			@dw 7"
002	2702 Agriculture	Dr	Dairy Dr		24		waterway
002	2702 Agriculture	Dr	Agriculture Dr	169			
002	2742 Agriculture	Dr	Agriculture Dr	130			
002	2830 Agriculture	Dr	World Dairy Dr	27			
002	2830 Agriculture	Dr	World Dairy Dr	27			@dw 7"
002	2830 Agriculture	Dr	World Dairy Dr	135			fill in terrace with 7" concrete next to ramp
002	2902 Agriculture	Dr	World Dairy Dr	160			
002	2902 Agriculture	Dr	World Dairy Dr	27			
002	2902 Agriculture	Dr	World Dairy Dr	27			@dw 7"
002	3322 Agriculture	Dr	Agriculture Dr				(S2)-W SIDE OF AGRICULTURE DR, S OF FEMRITE DR-RAMP, CURB, SIDEWALK, BUS PAD
002	3322 Agriculture	Dr	Agriculture Dr	225			By 12/18 bridge deck
002	3322 Agriculture	Dr	Agriculture Dr	130			At commercial driveway.
002	3322 Agriculture	Dr	Agriculture Dr	105			At commercial driveway.
002	3322 Agriculture	Dr	Agriculture Dr				(\$2)-W SIDE OF AGRICULTURE DR, S OF FEMRITE DR-RAMP, CURB, SIDEWALK, BUS PAD
	2221 Agriculture		Agriculture Dr	107			@dw 7" Dupont
002	3331 Agriculture	Dr Dr	Agriculture Dr	225			@dw / Dupont By 12/18 bridge deck
002	3401 Agriculture		Agriculture Dr				
202	3401 Agriculture	Dr	Agriculture Dr	27			by 12/18 bridge
02	5002 Blazing Star	Dr	Blazing Star Dr	32			@dw 7"
002	5018 Blazing Star	Dr	Blazing Star Dr	107			
002	5034 Blazing Star	Dr	Dairy Dr	27	24		unation unit
002	4702 E Broadway	<u>ل</u> ه م	E Broadway	150	24		waterway
002	5301 Camden	Rd	Pflaum Rd	156	· · · · · · · · · · · · · · · · · · ·		
002	5301 Camden	Rd	Camden Rd	25			
02	5502 Camden		Camden Rd	25			@dw 7"
202	2730 Dairy	Dr	Dairy Dr	27			
202	2802 Dairy	Dr	Dairy Dr	160			@dw 7"
002	2802 Dairy	Dr	Dairy Dr	85			
02	2802 Dairy	Dr Dr	Dairy Dr	80			
02	2802 Dairy	Dr	Dairy Dr	112			uokanum
02	2850 Dairy	Dr	Daniels St		24		waterway
02	2850 Dairy	Dr	Daniels St	53			
02	2850 Dairy	Dr	Dairy Dr	169			
02	2902 Dairy	Dr	Dairy Dr	27			· · · · · · · · · · · · · · · · · · ·
02	2902 Dairy	Dr	Daniels St	53			
202	2902 Dairy	Dr	Daniels St	100			top half of ramp
02	2902 Dairy	Dr	Daniels St	160			@dw 7"
002	2902 Dairy	Dr	Dairy Dr	27			
002	2902 Dairy	Dr	Dairy Dr	169			
002	3001 Dairy	Dr	Dairy Dr	25			At commercial driveway.
002	3001 Dairy	Dr	Dairy Dr	50			
02	3017 Dairy	Dr	Dairy Dr	25			At commercial driveway.
002	3110 Dairy	Dr	Blazing Star Dr	27			
02	3110 Dairy	Dr	Blazing Star Dr		24		waterway
02	3110 Dairy	Dr	Prairie Dock Dr	64			Remove ramp & replace with topsoil, +12' Full curb head
02	3110 Dairy	Dr ·	Prairie Dock Dr		24		waterway,Church
02	3110 Dairy	Dr	Blazing Star Dr	53 -			@dw 7"
02	3110 Dairy	Dr	Blazing Star Dr	27			
02	3110 Dairy	Dr	Dairy Dr	27			
002	3110 Dairy	Dr	Dairy Dr	27			
02	3218 Dairy	Dr	Femrite Dr		24		waterway
002	2701 Daniels	St	Daniels St	53			
002	2701 Daniels	St	Daniels St	80	/		
002	1204 Douglas	Trl	Camden Rd	25			
002	1205 Douglas	Trl	Camden Rd	25			
002	4621 Dutch Mill	Rd	Dutch Mill Rd			100	(T2)- S SIDE OF DUTCH MILL RD, W OF ELLESTAD DR- RAMP, CURB, SIDEWALK
002	4621 Dutch Mill	Rd	Dutch Mill Rd				(T2)- S SIDE OF DUTCH MILL RD, W OF ELLESTAD DR- RAMP, CURB, SIDEWALK
	4702 Dutch Mill	Rd	Dutch Mill Rd		24		waterway
			····		24		waterway
002		64					
002 002	4702 Dutch Mill	Rd	Dutch Mill Rd				
002		Rd Rd Rd	Femrite Dr Dutch Mill Rd	9	24		corners of ramp (T1)-S SIDE OF DUTCH MILL RD, W OF FEMRITE DR- RAMP, CURB, BUS PAD

Ward		ress	Frontage	Remove & Replace Sidewalk (SF)	Contract # New Sidewalk (SF)	Bus Pads (SF)	Comments
002	5102 Femrite	Dr	Dairy Dr	27			By hydrant
002	5102 Femrite	Dr	Femrite Dr	27			@dw
002	5152 Femrite	Dr	Femrite Dr		27		Waterway, vacant lot.
002	5201 Femrite	Dr	Femrite Dr	80		<u>`</u>	
002	5201 Femrite	Dr	Agriculture Dr	27			
002	5201 Femrite	Dr	Femrite Dr	25			At commercial driveway.
002	5202 Femrite	Dr	Agriculture Dr	+		300	(S1)-E SIDE OF AGRICULTURE DR, N OF FEMRITE DR- SIDEWALK, BUS PAD
002	5202 Femrite	Dr	Femrite Dr	144			
002	5501 Femrite	Dr	Femrite Dr	16			pl@5513, 3 stones total,@dw
002	5513 Femrite	Dr	Femrite Dr	69	[]		pl@5501, 3 stones total,@dw
002	5517 Femrite	Dr	Femrite Dr	112			@dw
002	5531 Femrite	Dr	Femrite Dr	30			
002	5701 Femrite	Dr	Femrite Dr	50			
002	5702 Femrite	Dr	Femrite Dr	75			
002	5705 Femrite	Dr	Femrite Dr		21		Waterway.
002	5718 Femrite	Dr	Femrite Dr				Sidewalk near bridge, between 5702 and 5830. State DOT property, non assess
				25	ļ		
002	5802 Femrite	Dr	Femrite Dr	50			Open space between 5830 and 5702.
002	5201 Fen Oak	Dr	Fen Oak Dr	+	24		waterway
002	5201 Fen Oak	Dr	Fen Oak Dr	59			
002	5201 Fen Oak	Dr	Fen Oak Dr	32			
002	5201 Fen Oak	Dr	Agriculture Dr	169	·		ramp
002	5201 Fen Oak	Dr	Agriculture Dr	27			
002	5303 Fen Oak	Dr	Fen Oak Dr	169			+8' curb
002	5459 Fen Oak	Dr	Fen Oak Dr	32			
002	5459 Fen Oak	Dr	Fen Oak Dr	133	(		· · · · · · · · · · · · · · · · · · ·
002	5459 Fen Oak	Dr	Fen Oak Dr	112			@dw 7"
002	5459 Fen Oak	Dr	Fen Oak Dr	53	-		
002	5301 Maher	Ave	Pflaum Rd	156			
002	1 Marsh	Ct	Marsh Ct	25			Top of ramp.
002	1 Marsh	Ct	Marsh Ct	50			At commercial driveway.
002	1 Marsh	Ct	Marsh Ct	125			Next to driveway.
002	1 Marsh	Ct	Marsh Ct	25			Next to driveway.
002	1 Marsh	Ct	Marsh Ct	25			
002	1 Marsh	Ct	Marsh Ct	75			At commercial driveway.
002	14 Marsh	Ct	Marsh Ct	30			At commercial driveway.
002	2 Marsh	Ct	Marsh Ct	27			behind waterway
002	2 Marsh	Ct	Marsh Ct	15			Top of waterway.
002	2 Marsh	Ct	Marsh Ct	25			At commercial driveway.
002	26 Marsh	Ct	Marsh Ct	25			At commercial driveway.
002	1301 Pflaum	Rd	Pflaum Rd	50			
002	1415 Pflaum	Rd	Pflaum Rd	125			
002	209 Pflaum	Rd	Pflaum Rd	25			
002	209 Pflaum	Rd	Pflaum Rd	225			· · · · · · · · · · · · · · · · · · ·
002	405 Pflaum	Rd	Pflaum Rd		21		Waterway.
002	405 Pflaum	Rd	Pflaum Rd	205			
	407 Pflaum	Rd	Pflaum Rd	300			pl@411, 16 stones total
	411 Pflaum	Rd	Pflaum Rd	85			pl@415, 7 stones total
	411 Pflaum	Rd	Pflaum Rd	107			pl@407, 16 stones total
	415 Pflaum	Rd	Pflaum Rd	<u> </u>	21		Waterway.
	415 Pflaum	Rd	Pflaum Rd	101			pl@411, 7 stones total
	419 Pflaum	Rd	Pflaum Rd	16			pl@423, 2 stones
	419 Pflaum	Rd	Pflaum Rd	50			At driveway.
	423 Pflaum	Rd	Pflaum Rd	40			pl@419, 2 stones
	4702 Pflaum	Rd	Pflaum Rd	1 1		80	(Q2)-N SIDE OF PFLAUM RD, E OF ADVANCE RD-RAMP, CURB, BUS PAD
	4702 Pflaum	Rd	Pflaum Rd	1 1			(Q2)-N SIDE OF PFLAUM RD, E OF ADVANCE RD-RAMP, CURB, BUS PAD
	4811 Pflaum	Rd	Pflaum Rd	1 1		80	(Q3)-S SIDE OF PFLAUM RD, W OF DANIELS RD-RAMP, CURB, BUS FAD
	4811 Pflaum	Rd	Pflaum Rd	<u>†</u> †		100	(Q3)-S SIDE OF PFLAUM RD, W OF DANIELS RD-RAMP, CURB, BUS PAD
	4902 Pflaum	Rd	Pflaum Rd	50			
	4902 Pflaum	Rd	Pflaum Rd	50			
	4902 Pflaum	Rd	Pflaum Rd	<u>+</u> +		80	(Q4)-N SIDE OF PFLAUM RD, E OF DANIELS RD-RAMP, CURB, BUS PAD
	4902 Pflaum	Rd	Pflaum Rd	·		100	(Q4)-N SIDE OF PFLAUM RD, E OF DANIELS RD-RAMP, CURB, BUS PAD
	5002 Pflaum	Rd	Pflaum Rd	30		100	TOTAMIE OF TELOWIND, E OF DAMIELS NO NAME, LUND, DUS PAD
	5002 Pflaum 5002 Pflaum	Rd	Mustang Way	156			
							At commercial drivourau
	5002 Pflaum	Rd	Pflaum Rd	30			At commercial driveway.
	5018 Pflaum	Rd	Pflaum Rd	75			
	505 Pflaum	Rd	Pflaum Rd	+	21		Waterway.
	505 Pflaum	Rd	Pflaum Rd	27			pl@509, 6 stones total
002	505 Pflaum	Rd	Pflaum Rd	205	6	l	······································

			Distr	ict 16 Sidew Contract #	-	;
Ward	Address	Frontage	Remove & Replace Sidewalk (SF)	New Sidewalk (SF)	Bus Pads (SF)	Comments
	509 Pflaum Rd	Pflaum Rd	149			pl@505, 6 stones total
	509 Pflaum Rd	Pflaum Rd	80			
	701 Pflaum Rd	Pflaum Rd	30 .			At driveway.
002 002	701 Pflaum Rd 709 Pflaum Rd	Pflaum Rd Pflaum Rd	25 50			
	725 Pflaum Rd	Pflaum Rd	50			At driveway.
002	729 Pflaum Rd	Pflaum Rd	75			
	729 Pflaum Rd	Pflaum Rd	25			
002	729 Pflaum Rd	Pflaum Rd	25			
002	809 Pflaum Rd	Pflaum Rd	75			
	809 Pflaum Rd	Pflaum Rd	100			
002	901 Pflaum Rd	Pflaum Rd	25			
002	2117 S Stoughton Rd	Service Rd			300	(P1)-E SIDE OF S STOUGHTON SERVICE RD, N OF HELGESEN DR- SIDEWALK,CURB,RAMP,BUS PAD
002	2117 S Stoughton Rd	Service Rd				(P1)-E SIDE OF S STOUGHTON SERVICE RD, N OF HELGESEN DR- SIDEWALK,CURB,RAMP,BUS PAD
002	2201 S Stoughton Rd	Service Rd			80	(P2)-S SIDE OF HELGESEN RD, E OF S STOUGHTON RD-RAMP, CURB, SIDEWALK, BUS PAD
	2201 S Stoughton Rd	Service Rd			300	(P2)-S SIDE OF HELGENSEN RD, E OF S STOUGHTON RD-SIDEWALK, CURB, RAMP, BUS PAD
	2508 S Stoughton Rd	S Stoughton Rd	213	-		pl@2512, 9 stones total
	2512 S Stoughton Rd	S Stoughton Rd	27			pl@2508, 9 stones total
	2512 S Stoughton Rd 2520 S Stoughton Rd	S Stoughton Rd S Stoughton Rd	50 55			Frontage of 2664.
	2520 S Stoughton Rd	Tompkins Dr	80			Frontage of 1306.
	2520 S Stoughton Rd	Tompkins Dr		21		Waterway.
	2520 S Stoughton Rd	S Stoughton Rd	75			
	2520 S Stoughton Rd	S Stoughton Rd	75			Frontage of 2666.
002	2520 S Stoughton Rd	S Stoughton Rd	55			Frontage of 2660.
	2520 S Stoughton Rd	S Stoughton Rd	105			
	2520 S Stoughton Rd	S Stoughton Rd	125			
	2520 S Stoughton Rd	S Stoughton Rd	125 50			
	2520 S Stoughton Rd 2520 S Stoughton Rd	S Stoughton Rd S Stoughton Rd	25			At commercial driveway.
	2520 S Stoughton Rd	S Stoughton Rd	150			At commercial directed;
	1305 Tompkins Dr	Tompkins Dr	· · · · · · · · · · · · · · · · · · ·	21		Waterway.
002	200 Tompkins Dr	Tompkins Dr	27			WARRANTY WORK
	305 Tompkins Dr	Tompkins Dr	27			WARRANTY WORK
	2399 Vondron Rd	Vondron Rd	133		-	@dw
	2499 Vondron Rd	Vondron Rd	53			
	2802 Walton Commons Ln	Walton Commons Ln	<u>156</u> 30			+10' curb
	2802 Walton Commons Ln 2820 Walton Commons Ln	Walton Commons Ln Fen Oak Dr	50			
	2820 Walton Commons Lin	Walton Commons Ln		21		Waterway.
	2820 Walton Commons Ln	Walton Commons Ln		21		Waterway. Fen Oak corner.
	2820 Walton Commons Ln	Walton Commons Ln		21		Waterway.
	5001 World Dairy Dr	World Dairy Dr	9			corner of ramp
	5001 World Dairy Dr	World Dairy Dr	133			
	5001 World Dairy Dr	World Dairy Dr	4			Corner of ramp.
	5002 World Dairy Dr 5002 World Dairy Dr	Dairy Dr Dairy Dr	<u>37</u> 80			@dw 7"
	2009 Anvil Ln	Anvil Ln	80			
	2003 Anvil Li	Anvil Ln	32			
	2025 Anvil Ln	Anvil Ln	32			
	2102 Anvil Ln	Anvil Ln	27			@dw
	2110 Anvil Ln	Anvil Ln	107			
	2113 Anvil Ln	Anvil Ln	80		I	@dw
	2117 Anvil Ln	Anvil Ln	27			
	2118 Anvil Ln 2121 Anvil Ln	Anvil Ln Forge Dr	35 160			· · · · · · · · · · · · · · · · · · ·
	2121 Anvil Ln	Anvil Ln	27			
	2121 Anvil Ln	Forge Dr	133			
	2121 Anvil Ln	Anvil Ln	9			top corner of ramp
	5701 Bellows Cir	S Thompson Dr	27			
003		S Thompson Dr	59			
	5702 Bellows Cir	13 Monthson Di				
003 003	5701 Blacksmith Ln	Blacksmith Ln	32			
003 003 003						

	District 16 Sidewalk Repairs Contract #8074								
Ward	Ad	dress	Frontage	Remove & Replace Sidewalk (SF)	New Sidewalk (SF)	Bus Pads (SF)	Comments		
003	5714 Blacksmit		Blacksmith Ln	16			PL@5722, 3 STONES		
003	5717 Blacksmit 5722 Blacksmit		Blacksmith Ln Blacksmith Ln	<u>53</u>	<u> </u>		PL@5714, 3 STONES		
003	5723 Blacksmit	and the second se	Blacksmith Ln	80			1 LEG 1 2 9 9 19 19 19 19 19 19 19 19 19 19 19 19		
003	5729 Blacksmit	h Ln	Blacksmith Ln	1.69					
003	5729 Blacksmit		Blacksmith Ln	32		<u> </u>			
003	5729 Blacksmit 5501 E Buckeye	h <u>Ln</u> Rđ	Oxbow Bnd E Buckeye Rd	16			PL@5813, 4 STONES TOTAL		
003	5501 E Buckeye	Rd	E Buckeye Rd	27			@dw		
003	5509 E Buckeye	Rd	E Buckeye Rd	112			City Greenway		
003	5609 E Buckeye	Rd	E Buckeye Rd	53			@duu		
003 003	5617 E Buckeye 5617 E Buckeye	Rd Rd	E Buckeye Rd E Buckeye Rd	27			@dw		
003	5641 E Buckeye	Rd	E Buckeye Rd	27			@dw		
003	1905 Ellen	Ave	Ellen Ave	107					
003	1917 Ellen 1929 Ellen	Ave .	Ellen Ave	16			pl@1929, 4 stones total		
003	1929 Ellen	Ave	Ellen Ave	96			pl@1917, 4 stones total		
003	1929 Ellen	Ave	Ellen Ave	27					
003	1941 Ellen	Ave	Ellen Ave	27					
003	1945 Ellen 1945 Ellen	Ave Ave	Ellen Ave Ellen Ave	30			· · · · · · · · · · · · · · · · · · ·		
003	1945 Ellen	Ave	Ellen Ave	75					
003	2001 Ellen	Ave	Ellen Ave	27			@dw		
003	2001 Ellen 2001 Ellen	Ave	Ellen Ave	107 59	ļ		n/@2009_4_stones		
003	2001 Ellen	Ave Ave	Ellen Ave Ellen Ave	187		÷	pl@2009, 4 stones		
003	2009 Ellen	Ave	Ellen Ave	48			pl@2001, 4 stones total		
003	2017 Ellen	Ave	Ellen Ave	80					
003	2017 Ellen 2021 Ellen	Ave Ave	Ellen Ave Ellen Ave	100 50					
003	2021 Ellen	Ave	Ellen Ave	25			· · · ·		
003	2025 Ellen	Ave	Ellen Ave	25					
003	2029 Ellen	Ave	Ellen Ave	100			At driveway.		
003	2033 Ellen 1 Forge	Ave Ct	S Thompson Dr	125 133					
003	1 Forge	Ct	S Thompson Dr	107					
003	1 Forge	Ct	S Thompson Dr	85					
003	2 Forge 2 Forge	Ct Ct	S Thompson Dr S Thompson Dr	70 27			+12' curb & 1 sidewalk stone +12' curb & 1 sidewalk stone. Sidewalk stone behind ramp.		
003	5201 Forge	Dr	S Thompson Dr	2/			corner of ramp		
003	5201 Forge	Dr	S Thompson Dr	160					
	5202 Forge	Dr	S Thompson Dr Forge Dr	107					
003			TOLSE DL	133					
003 003	5202 Forge	Dr		187					
003 003 003 003	5202 Forge 5202 Forge 5206 Forge	Dr Dr Dr	S Thompson Dr Forge Dr	187 107					
003 003 003 003 003	5202         Forge           5202         Forge           5206         Forge           5210         Forge	Dr Dr Dr Dr Dr	S Thompson Dr Forge Dr Forge Dr	107 133					
003 003 003 003 003 003	5202         Forge           5202         Forge           5206         Forge           5210         Forge           5213         Forge	Dr Dr Dr Dr Dr Dr	S Thompson Dr Forge Dr Forge Dr Forge Dr	107 133 27					
003 003 003 003 003 003	5202         Forge           5202         Forge           5206         Forge           5210         Forge           5213         Forge           5213         Forge	Dr Dr Dr Dr Dr	S Thompson Dr Forge Dr Forge Dr	107 133 27 107					
003 003 003 003 003 003 003 003 003 003	5202         Forge           5202         Forge           5206         Forge           5210         Forge           5213         Forge           5213         Forge           5214         Forge           5218         Forge	Dr Dr Dr Dr Dr Dr Dr Dr Dr	S Thompson Dr Forge Dr Forge Dr Forge Dr Forge Dr Forge Dr Forge Dr Forge Dr	107 133 27 107 53 32			@dw		
003 003 003 003 003 003 003 003 003 003	5202         Forge           5202         Forge           5206         Forge           5210         Forge           5213         Forge           5214         Forge           5218         Forge           5222         Forge	Dr Dr Dr Dr Dr Dr Dr Dr Dr Dr Dr	S Thompson Dr Forge Dr Forge Dr Forge Dr Forge Dr Forge Dr Forge Dr Forge Dr Forge Dr	107 133 27 107 53 32 53			@dw		
003 003 003 003 003 003 003 003 003 003	5202         Forge           5202         Forge           5206         Forge           5210         Forge           5213         Forge           5214         Forge           5218         Forge           5212         Forge           5213         Forge           5214         Forge           5218         Forge           5220         Forge           5301         Forge	Dr Dr Dr Dr Dr Dr Dr Dr Dr Dr Dr Dr	S Thompson Dr Forge Dr	107 133 27 107 53 32 53 80			@dw		
003 003 003 003 003 003 003 003 003 003	5202         Forge           5202         Forge           5206         Forge           5210         Forge           5213         Forge           5214         Forge           5218         Forge           5212         Forge           5213         Forge           5214         Forge           5215         Forge           5216         Forge           5217         Forge           5218         Forge           5301         Forge           5309         Forge	Dr Dr Dr Dr Dr Dr Dr Dr Dr Dr	S Thompson Dr Forge Dr Forge Dr Forge Dr Forge Dr Forge Dr Forge Dr Forge Dr Forge Dr	107 133 27 107 53 32 53 80 27			@dw		
003 003 003 003 003 003 003 003 003 003	5202         Forge           5202         Forge           5206         Forge           5210         Forge           5213         Forge           5214         Forge           5218         Forge           5222         Forge           5301         Forge           5309         Forge           5321         Forge           5304         Forge           5305         Forge           5304         Forge           5305         Forge           5304         Forge           5305         Forge	Dr Dr Dr Dr Dr Dr Dr Dr Dr Dr Dr Dr Dr D	S Thompson Dr Forge Dr Voodglen Trl	107 133 27 107 53 32 53 80 27 133 53			@dw		
003 003 003 003 003 003 003 003 003 003	5202         Forge           5202         Forge           5206         Forge           5210         Forge           5213         Forge           5214         Forge           5218         Forge           5222         Forge           5301         Forge           5309         Forge           5321         Forge           5304         Forge           5305         Forge           5340         Forge           5401         Forge	Dr Dr Dr Dr Dr Dr Dr Dr Dr Dr Dr Dr Dr D	S Thompson Dr Forge Dr	107 133 27 107 53 32 53 80 27 133 53 53			@dw		
003 003 003 003 003 003 003 003 003 003	5202         Forge           5202         Forge           5206         Forge           5210         Forge           5211         Forge           5212         Forge           5213         Forge           5214         Forge           5218         Forge           5222         Forge           5301         Forge           5321         Forge           5309         Forge           5401         Forge           5406         Forge	Dr Dr Dr Dr Dr Dr Dr Dr Dr Dr Dr Dr Dr D	S Thompson Dr Forge Dr	107 133 27 107 53 32 53 80 27 133 53 53 53 53 27			@dw		
003 003 003 003 003 003 003 003 003 003	5202         Forge           5202         Forge           5206         Forge           5210         Forge           5213         Forge           5214         Forge           5218         Forge           5222         Forge           5301         Forge           5309         Forge           5321         Forge           5304         Forge           5305         Forge           5340         Forge           5401         Forge	Dr Dr Dr Dr Dr Dr Dr Dr Dr Dr Dr Dr Dr D	S Thompson Dr Forge Dr	107 133 27 107 53 32 53 80 27 133 53 53			@dw @dw		
003 003 003 003 003 003 003 003 003 003	5202         Forge           5202         Forge           5206         Forge           5210         Forge           5213         Forge           5213         Forge           5214         Forge           5218         Forge           5219         Forge           5210         Forge           5211         Forge           5212         Forge           5309         Forge           5401         Forge           5406         Forge           5406         Forge           5406         Forge           5401         Forge           5402         Forge           5403         Forge           5404         Forge           5405         Forge           5406         Forge           5410         Forge           5410         Forge           5410         Forge           5410         Forge           5410         Forge           5410         Forge	Dr Dr Dr Dr Dr Dr Dr Dr Dr Dr Dr Dr Dr D	S Thompson Dr Forge Dr Korge Dr Forge Dr	107 133 27 107 53 32 53 80 27 133 53 53 53 27 27 27 27 27 27					
003 003 003 003 003 003 003 003 003 003	5202         Forge           5202         Forge           5203         Forge           5213         Forge           5213         Forge           5214         Forge           5218         Forge           5219         Forge           5301         Forge           5301         Forge           5302         Forge           5303         Forge           5404         Forge           5405         Forge           5406         Forge           5410         Forge           5410         Forge           5410         Forge           5505         Forge	Dr Dr Dr Dr Dr Dr Dr Dr Dr Dr Dr Dr Dr D	S Thompson Dr Forge Dr Woodglen Trl Forge Dr Forge Dr	107 133 27 107 53 32 53 80 27 133 53 53 53 27 27 27 27 27 27 59			@dw		
003 003 003 003 003 003 003 003 003 003	5202         Forge           5202         Forge           5203         Forge           5213         Forge           5213         Forge           5214         Forge           5218         Forge           5219         Forge           5301         Forge           5301         Forge           5302         Forge           5303         Forge           5304         Forge           5305         Forge           5406         Forge           5410         Forge           5410         Forge           5410         Forge           5410         Forge           5505         Forge           5505         Forge           5506         Forge           5509         Forge	Dr Dr Dr Dr Dr Dr Dr Dr Dr Dr Dr Dr Dr D	S Thompson Dr Forge Dr	107 133 27 107 53 32 53 80 27 133 53 53 27 27 27 27 27 27 27 27 59 112			@dw ol@5509, 5 stones ol@5505, 5 stones		
003 003 003 003 003 003 003 003 003 003	5202         Forge           5202         Forge           5203         Forge           5213         Forge           5213         Forge           5214         Forge           5218         Forge           5219         Forge           5301         Forge           5301         Forge           5302         Forge           5303         Forge           5404         Forge           5405         Forge           5406         Forge           5410         Forge           5410         Forge           5410         Forge           5505         Forge	Dr Dr Dr Dr Dr Dr Dr Dr Dr Dr Dr Dr Dr D	S Thompson Dr Forge Dr Woodglen Trl Forge Dr Forge Dr	107 133 27 107 53 32 53 80 27 133 53 53 53 27 27 27 27 27 27 59			@dw		
003           003	5202         Forge           5202         Forge           5203         Forge           5210         Forge           5211         Forge           5212         Forge           5213         Forge           5214         Forge           5215         Forge           5216         Forge           5217         Forge           5218         Forge           5301         Forge           5302         Forge           5303         Forge           5304         Forge           5405         Forge           5406         Forge           5407         Forge           5408         Forge           5505         Forge           5505         Forge           5506         Forge           5509         Forge </td <td>Dr Dr Dr Dr Dr Dr Dr Dr Dr Dr Dr Dr Dr D</td> <td>S Thompson Dr Forge Dr</td> <td>107           133           27           107           53           32           53           80           27           133           53           53           27           27           27           27           27           59           112           107           27           59           112           107           27           53</td> <td></td> <td></td> <td>@dw ol@5509, 5 stones ol@5505, 5 stones @dw</td>	Dr Dr Dr Dr Dr Dr Dr Dr Dr Dr Dr Dr Dr D	S Thompson Dr Forge Dr	107           133           27           107           53           32           53           80           27           133           53           53           27           27           27           27           27           59           112           107           27           59           112           107           27           53			@dw ol@5509, 5 stones ol@5505, 5 stones @dw		
003           003	5202         Forge           5202         Forge           5203         Forge           5210         Forge           5211         Forge           5213         Forge           5214         Forge           5218         Forge           5219         Forge           5210         Forge           5211         Forge           5212         Forge           5301         Forge           5301         Forge           5301         Forge           5301         Forge           5301         Forge           5401         Forge           5406         Forge           5410         Forge           5505         Forge           5505         Forge           5509         Forge </td <td>Dr Dr Dr Dr Dr Dr Dr Dr Dr Dr Dr Dr Dr D</td> <td>S Thompson Dr Forge Dr</td> <td>107           133           27           107           53           32           53           80           27           133           53           27           27           27           27           27           27           27           27           27           27           27           27           27           59           112           107           27           53           107           27           53           107</td> <td></td> <td></td> <td>@dw ol@5509, 5 stones ol@5505, 5 stones</td>	Dr Dr Dr Dr Dr Dr Dr Dr Dr Dr Dr Dr Dr D	S Thompson Dr Forge Dr	107           133           27           107           53           32           53           80           27           133           53           27           27           27           27           27           27           27           27           27           27           27           27           27           59           112           107           27           53           107           27           53           107			@dw ol@5509, 5 stones ol@5505, 5 stones		
003           003	5202         Forge           5202         Forge           5203         Forge           5210         Forge           5211         Forge           5212         Forge           5213         Forge           5214         Forge           5215         Forge           5216         Forge           5217         Forge           5218         Forge           5301         Forge           5302         Forge           5303         Forge           5304         Forge           5405         Forge           5406         Forge           5407         Forge           5408         Forge           5505         Forge           5505         Forge           5506         Forge           5509         Forge </td <td>Dr Dr Dr Dr Dr Dr Dr Dr Dr Dr Dr Dr Dr D</td> <td>S Thompson Dr Forge Dr</td> <td>107           133           27           107           53           32           53           80           27           133           53           53           27           27           27           27           27           59           112           107           27           59           112           107           27           53</td> <td></td> <td></td> <td>@dw ol@5509, 5 stones ol@5505, 5 stones @dw</td>	Dr Dr Dr Dr Dr Dr Dr Dr Dr Dr Dr Dr Dr D	S Thompson Dr Forge Dr	107           133           27           107           53           32           53           80           27           133           53           53           27           27           27           27           27           59           112           107           27           59           112           107           27           53			@dw ol@5509, 5 stones ol@5505, 5 stones @dw		

				Distr	ict 16 Sidev	-	
	1			1 - 0	Contract #	‡8074 T	Y
Ward	Addre	ss	Frontage	Remove & Replace Sidewalk (SF)	New Sidewalk (SF)	Bus Pads (SF)	Comments
003	5521 Forge	Dr	Forge Dr	85	, <u>, , , , , , , , , , , , , , , , , , </u>		
003	1801 Grafton	Rd	E Buckeye Rd	27			
003	1801 Grafton	Rd	E Buckeye Rd	53			
003	1801 Grafton	Rd	E Buckeye Rd	27			
003	1802 Grafton	Rd	E Buckeye Rd	27			
003	1802 Grafton	Rd	Grafton Rd	27			
003	1802 Grafton	Rd	E Buckeye Rd	27			
003	1802 Grafton	Rd	E Buckeye Rd	53			
003	1802 Grafton	Rd	E Buckeye Rd	53			
003	1806 Grafton	Rd	Grafton Rd	16			pl@1810, 3 stones
003	1806 Grafton	Rd	Grafton Rd	53			@dw
003	1810 Grafton	Rd	Grafton Rd	80			(@dw
	1810 Grafton	Rd	Grafton Rd	69			pl@1806, 3 stones
003				32			
003	1813 Grafton	Rd	Grafton Rd	27			pl@1817, 2 stones total
003	1817 Grafton		Grafton Rd	~~~···			pl@1813, 2 stones total
003	1818 Grafton	Rd	Grafton Rd	53			Chunch
003	5602 Irongate	Dr	Irongate Dr	53			Church
003	5602 Irongate	Dr	Rustic Woods Dr	133			
003	5602 Irongate	Dr	Rustic Woods Dr	107			
003	5602 Irongate	Dr	Rustic Woods Dr	107		<u> </u>	
003	5605 Irongate	Dr	Irongate Dr	27			
003	5605 Irongate	Dr	Irongate Dr	80			
003	5614 Irongate	Dr	Irongate Dr	80			
003	5614 Irongate	Dr	Irongate Dr	32			
003	5617 Irongate	Dr	Irongate Dr	59			
003	5618 Irongate	Dr	Irongate Dr	107			@dw
003	5621 Irongate	Dr	Irongate Dr	27			@dw
003	5622 Irongate	Dr	Irongate Dr	32			
003	5622 Irongate	Dr	Irongate Dr	53		<u>.</u>	
003	5625 Irongate	Dr	Irongate Dr	27			
003	5626 Irongate	Dr	Irongate Dr	139			
003	5629 Irongate	Dr	Irongate Dr	32			
003	5630 Irongate	Dr	Irongate Dr	27			
003	5634 Irongate	Dr	Irongate Dr	27			
003	5634 Irongate	Dr	Irongate Dr	43			pl@5638, 5 stones total
003	5637 Irongate	Dr	Irongate Dr	107			
003	5638 Irongate	Dr	Irongate Dr	96			pl@5634, 5 stones
003	5641 Irongate	Dr	S Thompson Dr	133			
003	5641 Irongate	Dr	S Thompson Dr	32			pi@5630, 2 stones
003	5642 Irongate	Dr	Irongate Dr	133			@dw
003	5642 Irongate	Dr	Irongate Dr		24		waterway
003	10 La Crescenta	Cir	La Crescenta Cir	37			PL@14, 5 STONES TOTAL
003	10 La Crescenta	Cir	La Crescenta Cir	160			
003	14 La Crescenta	Cir	La Crescenta Cir	53			
003	14 La Crescenta	Cir	La Crescenta Cir	96			PL@10, 5 STONES TOTAL
003	2 La Crescenta	Cir	S Thompson Dr	112			
003	2 La Crescenta	Cir	La Crescenta Cir	53			PL@2292, 5 STONES TOTAL
003	29 La Crescenta	Cir	La Crescenta Cir	53			
003	30 La Crescenta	Cir	La Crescenta Cir	59			
003	33 La Crescenta	Cir	La Crescenta Cir	112			public walkway between 33 & 37
003	38 La Crescenta	Cir	La Crescenta Cir	32			
003	5 La Crescenta	Cir	La Crescenta Cir	169			
003	5 La Crescenta	Cir	S Thompson Dr	27			
003	5 La Crescenta	Cir	S Thompson Dr	2/			2x1 private walk behind 1 stone r&r
003	6 La Crescenta	Cir	La Crescenta Cir	80			
003	7 La Crescenta	Cir	La Crescenta Cir	107			
				53			
003	1902 La Sierra	Way	La Sierra Way			-	
003	1910 La Sierra	Way	La Sierra Way	27			
003	1918 La Sierra	Way	La Sierra Way	53			nl@1024_2 stones tatal
003	1930 La Sierra	Way	La Sierra Way	16			pl@1934, 2 stones total
003	1934 La Sierra	Way	La Sierra Way	43			pl@1930, 2 stones total
003	1942 La Sierra	Way.	La Sierra Way	53			· · · · · · · · · · · · · · · · · · ·
003	1942 La Sierra	Way	La Sierra Way	59			
003	1946 La Sierra	Way	La Sierra Way	139			
003	1946 La Sierra	Way	La Sierra Way	. 27			
003	5701 Oxbow	Bnd	S Thompson Dr	169			
003	5702 Oxbow	Bnd	S Thompson Dr	107			
003	5702 Oxbow	Bnd	Oxbow Bnd	27			
003	5702 Oxbow	Bnd	S Thompson Dr		24		waterway

				Distr	ict 16 Sidew Contract #	•	5
Ward	Address		Frontage	Remove & Replace Sidewalk (SF)	New Sidewalk (SF)	Bus Pads (SF)	Comments
003	5702 Oxbow	Bnd	Oxbow Bnd	169			
003	5702 Oxbow	Bnd	S Thompson Dr	107			
003	5706 Oxbow 5706 Oxbow	Bnd Bnd	Oxbow Bnd Oxbow Bnd	53			·
003	5710 Oxbow	Bnd	Oxbow Brid	27			
003	5714 Oxbow	Bnd	Oxbow Bnd	80			
003	5718 Oxbow	Bnd	Oxbow Bnd	80			@dw
003	5722 Oxbow	Bnd	Oxbow Bnd	53			
003 003	5726 Oxbow 5730 Oxbow	Bnd Bnd	Oxbow Bnd Oxbow Bnd	21 43			PL@5630, 2 STONES PL@5726, 2 STONES
003	5734 Oxbow	Bnd	Oxbow Bnd	53			
003	5737 Oxbow	Bnd	Blacksmith Ln	85			· · · · · · · · · · · · · · · · · · ·
003	5737 Oxbow	Bnd	Oxbow Bnd	80			
003	5813 Oxbow	Bnd	Oxbow Bnd	93			PL@5729, 4 STONES TOTAL
003	5830 Oxbow	Bnd	Oxbow Bnd	27			@duy
003	5833 Oxbow 5833 Oxbow	Bnd Bnd	Oxbow Bnd Oxbow Bnd	160 53			@dw
	5842 Oxbow	Bnd	Oxbow Bnd	27			
003	5854 Oxbow	Bnd	Oxbow Bnd	27			
003	5858 Oxbow	Bnd	Oxbow Bnd	32			@dw
003	5861 Oxbow	Bnd	Oxbow Bnd	80			
003	5866 Oxbow 5870 Oxbow	Bnd Bnd	Oxbow Bnd Wagon Trl	53 27			
003	5870 Oxbow	Bnd	Oxbow Bnd	240			
	1 Oxbow Ct		Wagon Trl	107			
003	1 Oxbow Ct		Wagon Trl	80			
003	1 Oxbow Ct		Wagon Trl	64			
003	1. Oxbow Ct		Wagon Trl	27 160			
003	1 Oxbow Ct 2 Oxbow Ct		Wagon Trl Wagon Trl	180		~ ~~~~~~~~~~~~~~~~~~~~~~~~~~~~~~~~~~~~~	· ·
	2 Oxbow Ct		Wagon Trl	27			
003	1803 Paso Roble	Way	Paso Roble Way	32			pl@1805, 2 stones
	1805 Paso Roble	Way	Paso Roble Way	21			pl@1803, 2 stones
	1809 Paso Roble	Way	Paso Roble Way	5			pl@1813, 2 stones
	1809 Paso Roble 1813 Paso Roble	Way Way	Paso Roble Way Paso Roble Way	48			pl@1809, 2 stones
	1901 Paso Roble	Way	Paso Roble Way	53			
003	1901 Paso Roble	Way	Paso Roble Way	53			
	1917 Paso Roble	Way	Paso Roble Way	5			pl@1921, 1 stone
	1921 Paso Roble	Way	Paso Roble Way	21			pl@1917, 1 stone
	1921 Paso Roble 1921 Paso Roble	Way Way	Paso Roble Way	69 . 80			pl@1925, 3 stones total
	1925 Paso Roble	Way	Paso Roble Way	133			
	1925 Paso Roble	Way	Paso Roble Way	13			pl@1921, 3 stones total
	1933 Paso Roble	Way	Paso Roble Way	133			
	1937 Paso Roble	Way	Paso Roble Way	27			@dw
	1941 Paso Roble 1945 Paso Roble	Way Way	Paso Roble Way Paso Roble Way	27 64			
	1945 Paso Roble	Way	Paso Roble Way	27			
	2009 Paso Roble	Way	Paso Roble Way	107			
	2010 Paso Roble	Way	Paso Roble Way	80			@dw
	2013 Paso Roble	Way	Paso Roble Way	53			
	2014 Paso Roble 1 Ranch House L	Way	Paso Roble Way	80 293		··	·
003		n n	S Thompson Dr	293			
003		n	S Thompson Dr	27			SIDEWALK STONE BEHIND RAMP
003	2 Ranch House L		S Thompson Dr	64			
	2 Ranch House L		S Thompson Dr	53			
		n Dr	S Thompson Dr	80			
	5601 Rustic Woods 5602 Rustic Woods	Dr Dr	Rustic Woods Dr Rustic Woods Dr	27 27			
	5613 Rustic Woods	Dr	Anvil Ln	27			
	5614 Rustic Woods	Dr	Rustic Woods Dr	53			pl@5618, 3 stones
	5618 Rustic Woods	Dr	Rustic Woods Dr	27		1	pl@5614, 3 stones total
	5621 Rustic Woods	Dr	Anvil Ln	27			·
	5621 Rustic Woods	Dr	Rustic Woods Dr	53			
003	5621 Rustic Woods	Dr	Rustic Woods Dr	27			
	5621 Rustic Woods	Dr	Rustic Woods Dr	53	1		1

					Distr	ict 16 Sidew	-	3
				- <u></u>		Contract #	8074	r
Ward	Address		Frontage	Remove & Replace Sidewalk (SF)	New Sidewalk (SF)	Bus Pads (SF)	Comments	
003	5622 R	ustic Woods	Dr	Rustic Woods Dr	43			pl@5626, 3 stones total
003	5625 R	ustic Woods	Dr	Rustic Woods Dr	27			
003		ustic Woods	Dr	Rustic Woods Dr	40			pl@5622, 3 stones total
003		ustic Woods	Dr	Rustic Woods Dr	67			
003		ustic Woods	Dr	S Thompson Dr	27			pl@5641, 2 stones
003		ustic Woods	Dr Dr	S Thompson Dr S Thompson Dr	80	24		waterway
003		ustic Woods	Dr	Rustic Woods Dr	93			pl@5626, 6 stones total
003		ustic Woods	Dr	S Thompson Dr	27			
003	5630 R	ustic Woods	Dr	S Thompson Dr		24		waterway
003	5630 R	ustic Woods	Dr	S Thompson Dr	133			
003		andpiper	Ln	Sandpiper Ln	27			
003		andpiper	Ln	Sandpiper Ln	50	[		
003		andpiper	Ln	Sandpiper Ln	27			
003		andpiper	Ln	Sandpiper Ln	80			
003		andpiper Fhompson	Dr	Sandpiper Ln S Thompson Dr	107			
003		Thompson	Dr	S Thompson Dr	107			
003		Thompson	Dr	S Thompson Dr	133			
003		Thompson	Dr	S Thompson Dr	59			pl@1810, 4 stones
003	1809 S T	Thompson	Dr	S Thompson Dr	133			
003		hompson	Dr	S Thompson Dr	48			pl@1813, 4 stones
003		Chompson	Dr	S Thompson Dr	107			
003		Thompson	Dr	S Thompson Dr	48			pl@1806, 4 stones
003		Thompson Thompson	Dr Dr	S Thompson Dr Sandpiper	59 27			pl@1813, 4 stones
003		Thompson	Dr	Sandpiper	21	24		waterway
003		Thompson	Dr	S Thompson Dr	80			
003		Thompson	Dr	S Thompson Dr	27			
003	2010 S T	Thompson	Dr	S Thompson Dr	80			
003	2014 S T	Thompson	Dr	S Thompson Dr	69			PL@2018, 5 STONES
003		Thompson	Dr	S Thompson Dr	80			
003		Thompson	Dr	S Thompson Dr	107			
003		Thompson Thompson	Dr Dr	S Thompson Dr S Thompson Dr	75 133			PL@2014, 5 STONES TOTAL
003		Thompson	Dr	S Thompson Dr	85			PL@2102, 6 STONES TOTAL
		Thompson	Dr	S Thompson Dr	64			
003	2102 S T	Thompson	Dr	S Thompson Dr	75			PL@2022, 6 STONES TOTAL
003	2102 S T	Thompson	Dr	S Thompson Dr	53			
003		hompson	Dr	S Thompson Dr	53			
003		Thompson	Dr	S Thompson Dr	43			PL@2110, 4 STONES
		hompson	Dr	S Thompson Dr	69			PL@2106, 4 STONES
		Thompson Thompson	Dr Dr	S Thompson Dr S Thompson Dr	107 32			
		Thompson	Dr	S Thompson Dr	85		·····	@dw
		Thompson	Dr	S Thompson Dr	107			PL@2122, 5 STONES TOTAL
		Thompson	Dr	S Thompson Dr	27			PL@2118, 5 STONES
		hompson	Dr	S Thompson Dr	133			
		Thompson	Dr	S Thompson Dr	85			
		hompson	Dr	S Thompson Dr	53			
		hompson	Dr	S Thompson Dr	27			· · · · · · · · · · · · · · · · · · ·
		Thompson Thompson	Dr	S Thompson Dr	107			
		hompson Thompson	Dr Dr	S Thompson Dr Rustic Woods Dr	80 49			Top corners of ramp
		Thompson	Dr	S Thompson Dr	133			near Rustic Woods Dr
		Thompson	Dr	Rustic Woods Dr	80			City Greenway
		hompson	Dr	S Thompson Dr	80			
		hompson	Dr	S Thompson Dr	27			pl@2202, 3 stones total
		hompson	Dr	S Thompson Dr	80			Pond Side
		hompson	Dr	S Thompson Dr	27			Medain Ramp @ Forge Dr
		hompson	Dr	S Thompson Dr	107			park
		hompson	Dr	S Thompson Dr	107			park
		Thompson Thompson	Dr Dr	S Thompson Dr S Thompson Dr	107	24		park waterway
		hompson	Dr	S Thompson Dr	107			Hattinuy
		hompson	Dr	S Thompson Dr	27			
-		hompson	Dr	S Thompson Dr	1	24		waterway
		hompson	Dr	S Thompson Dr	27			@dw
000		hompson	Dr	S Thompson Dr	187			

		•	······································	Distr	ict 16 Sidev	•	s
Ward	Address		Frontage	Remove & Replace Sidewalk (SF)	Contract # New Sidewalk (SF)	Bus Pads (SF)	Comments
003	2281 S Thompson	Dr	S Thompson Dr	133			
003	2285 S Thompson	Dr	S Thompson Dr	64			
003	2285 S Thompson	Dr	S Thompson Dr	80			·
003	2285 S Thompson 2289 S Thompson	Dr	S Thompson Dr	80	· · · ·		
003	2289 S Thompson 2289 S Thompson	Dr Dr	S Thompson Dr	187			@dw
003	2289 S Thompson	Dr	S Thompson Dr	10,	24		waterway
003	2292 S Thompson	Dr	S Thompson Dr	160			
003	2292 S Thompson	Dr	S Thompson Dr	80			PL@2, 5 STONES TOTAL
003	2293 S Thompson	Dr	S Thompson Dr	112	_		
003	2296 S Thompson	Dr	Vondron Rd			100	(N2)-E SIDE OF VONDRON RD, N OF S THOMPSON DR-BUS PAD ONLY
003	2296 S Thompson	Dr	S Thompson Dr	50			
003	2296 S Thompson 2296 S Thompson	Dr Dr	S Thompson Dr S Thompson Dr	53			
003	2297 S Thompson	Dr	S Thompson Dr	50			
003	2297 S Thompson	Dr	S Thompson Dr	1.07			
003	2297 S Thompson	Dr	S Thompson Dr	53			
003	2105 Vondron	Rd	Vondron Rd	75			
003	2201 Wagon	Trl	S Thompson Dr		24		waterway
003	2201 Wagon	Trl	S Thompson Dr	160			
003	2201 Wagon	Trl	Wagon Trl	37			PL@2205, 2 STONES
003	2202 Wagon 2202 Wagon	Trl Trl	Wagon Trl S Thompson Dr	107 107			
003	2202 Wagon 2202 Wagon	Trl	Wagon Trl	107			
003	2202 Wagon	Trl	S Thompson Dr	53			pl@2251 thompson, 3 stones total
003	2205 Wagon	Tri	Wagon Trl	21			PL@2201, 2 STONES
003	2209 Wagon	Trl	Wagon Trl	32			PL@2213, 4 STONES TOTAL
003	2213 Wagon	Trl	Wagon Trl	80			PL@2209, 4 STONES TOTAL
003	2213 Wagon	Trl	Wagon Trl	80			
003	2217 Wagon	Trl	Wagon Trl	59			
	2217 Wagon	Tri	Oxbow Bnd	107			
003.	2217 Wagon 2217 Wagon	Trl Trl	Oxbow Bnd Wagon Trl	112 80			
	1 Woodglen	Ct	Woodglen Trl	80			
	1 Woodglen	Ct	Woodgien Tri	107			······································
003	2 Woodglen	Ct	Woodglen Trl	80			
003	2 Woodglen	Ct	Woodglen Trl	160			
	5511 Woodglen	Trl	Forge Dr	27_			
	5511 Woodglen	Trl	Woodglen Trl	160			
	5511 Woodglen 5511 Woodglen	<u> </u>	Woodglen Trl	53 32			
	5511 Woodglen 5518 Woodglen	Trl	Woodglen Trl Woodglen Trl	187			· · · · · · · · · · · · · · · · · · ·
	5518 Woodglen	Trl	Woodglen Trl	53			
_	5519 Woodglen	Trl	Woodglen Tri	85			
	5519 Woodglen	Trl	Woodglen Trl	160			PL@5523, 9 STONES TOTAL
003	5523 Woodglen	Trl	Woodglen Trl	27			@dw
	5523 Woodglen	Trl	Woodglen Trl	85			PL@5519, 9 STONES
	5526 Woodglen	Trl	Woodglen Trl	27			@dw
	5526 Woodglen	Trl Trl	Woodgien Tri	133 53			
	5527 Woodglen 5531 Woodglen	Iri Trl	Woodglen Trl Woodglen Trl	139			
	5535 Woodglen	Trl	Woodglen Trl	165			
	5535 Woodglen	Trl	Woodglen Trl	80			
	5601 Woodglen	Trl	Woodglen Trl	112			
	5601 Woodglen	Trl	Woodglen Trl	80			
	5610 Woodglen		Woodglen Trl	80			
	5613 Woodglen	Trl	Woodglen Trl	32			
	5613 Woodglen		Anvil	53			@dw
	5613 Woodglen 5613 Woodglen	<u> </u>	Anvil Ln Woodglen Trl	80 85			
	5613 Woodglen 5614 Woodglen		Woodglen Tri	107			
	5614 Woodglen	Trl	Woodgien Tri	107			
	4499 E Buckeye		E Buckeye Rd	27			NEAR R.R. ON BUCKEYE@STOUGHTON SERVICE ROAD
	4529 E Buckeye		E Buckeye Rd	53			@dw
004	4529 E Buckeye		E Buckeye Rd	25			pl@4537, 3 stones total
	4537 E Buckeye		E Buckeye Rd	48			pl@4529, 3 stones total
	4901 E Buckeye		E Buckeye Rd	25			At commercial driveway.
	4901 E Buckeye		E Buckeye Rd	80			Possible SAS adjust.
004	4901 E Buckeye	Rd	E Buckeye Rd	160	L	l!	Part of 12 total squares.

				Distr	ict 16 Sidew Contract #		;
Ward	Addre	55	Frontage	Remove & Replace Sidewalk (SF)	New Sidewalk (SF)	Bus Pads (SF)	Comments
004	4901 E Buckeye	Rď	E Buckeye Rd	160			6 squares at commercial driveway, part of 12 total squares.
004	5029 E Buckeye 5109 E Buckeye	Rd Rd	E Buckeye Rd Vondron Rd	25		100	(N1)-W SIDE OF VONDRON RD, S OF E BUCKEYE RD-BUS PAD ONLY
	5109 E Buckeye	Rd	Vondron Rd	112		100	
	5109 E Buckeye	Rd	E Buckeye Rd	53			church, @dw-7"
004	5109 E Buckeye	Rd	E Buckeye Rd	64			
	5109 E Buckeye 5109 E Buckeye	Rd Rd	Camilla Rd Camilla Rd	27			@dw-7"
	5109 E Buckeye	Rd	Vondron Rd	27			euw /
004	5109 E Buckeye	Rd	Vondron Rd	100			
	5205 E Buckeye	Rd	E Buckeye Rd	25			At driveway.
004	5209 E Buckeye 5313 E Buckeye	Rd Rd	E Buckeye Rd Ellen Ave	25			At driveway.
004	5409 E Buckeye	Rd	E Buckeye Rd	32			
004	5421 E Buckeye	Rd	Paso Roble Way	27			
	4934 Camilla	Rd	Camilla Rd	16			pl@4938, 2 stones
	4938 Camilla 5001 Camilla	Rd Rd	Camilla Rd Camilla Rd	40			pl@4934, 2 stones
004	5001 Camilla	Rd	Camilla Rd	27			
004	5018 Camilla	Rd	Camilla Rd	27			
004	5109 Camilla	Rđ	Camilla Rd	80			@dw
004	5109 Camilla 5121 Camilla	Rd Rd	Camilla Rd Vondron Rd	27			pl@1906, 4 stones
004	5205 Camilla	Rd	Camilla Rd	80			pi@1900, 4 stolles
	5205 Camilla	Rd	Camilla Rd	107			
004	5206 Camilla	Rđ	Camilla Rd	107			pl@5210, 5 stones total
004	5209 Camilla	Rd	Camilla Rd	160			
004	5210 Camilla 5210 Camilla	Rd Rd	Camilla Rd Camilla Rd	53			pl@5206, 5 stones
004	5213 Camilla	Rd	Camilla Rd	27			
	5213 Camilla	Rd	Camilla Rd	80			@dw
004	5214 Camilla	Rd	Camilla Rd	27			
	5218 Camilla 5218 Camilla	Rd Rd	Camilla Rd Camilla Rd	27			· · · · · · · · · · · · · · · · · · ·
004	5301 Camilla	Rd	Camilla Rd	80			
004	5301 Camilla	Rd	Camilla Rd	27			· · · · · · · · · · · · · · · · · · ·
	5302 Camilla	Rd	Camilla Rd	133			@dw
	5302 Camilla	Rd	Camilla Rd	85			
	5302 Camilla 5306 Camilla	Rd Rd	Camilla Rd Camilla Rd	32			
	5306 Camilla	Rd	Camilla Rd	64			@dw
004	5306 Camilla	Rd	Camilla Rd	27			
004	5309 Camilla	Rd	Camilla Rd	53			
	5309 Camilla 1913 Christine	Rd	Camilla Rd Christine Ln	27	24		waterway
004	1913 Christine	Ln Ln	Christine Ln	27			@dw
004	1914 Christine	Ln	Christine Ln	27			
	1917 Christine	Ln	Christine Ln	53			@dw
004	1917 Christine	ln	Christine Ln	27			
004	1921 Christine 1925 Christine	Ln Ln	Christine Ln Christine Ln	85			@dw
004	1902 Dolores	Dr	Dolores Dr	16			pl@1906, 1 stone
004	1902 Dolores	Dr	Dolores Dr	27			
004	1906 Dolores	Dr	Dolores Dr	27			@dw
004	1906 Dolóres 1906 Dolores	Dr Dr	Dolores Dr Dolores Dr	<u>11</u> 27			pl@1902, 1 stone
	1906 Dolores	Dr Dr	Dolores Dr	27			
	1910 Dolores	Dr	Dolores Dr	27			
004	1913 Dolores	Dr	Dolores Dr	80			
	1925 Dolores	· Dr	Dolores Dr	53			
004	1925 Dolores 1930 Dolores	Dr Dr	Dolores Dr Dolores Dr	53			
004	1933 Dolores	Dr	Dolores Dr	160			
	1934 Dolores	Dr	Dolores Dr	27			
004	1937 Dolores	Dr	Dolores Dr	69			pl@1941, 7 stones
	1938 Dolores	Dr	Dolores Dr	37			· · · · · · · · · · · · · · · · · · ·
004	1938 Dolores 1941 Dolores	Dr Dr	Dolores Dr Dolores Dr	133 123			pl@1937, 7 stones
	1941 Dolores	Dr	Dolores Dr	37			pl@1945, 2 stones

Ward		Addı		Frontage	Remove & Replace Sidewalk (SF)	New Sidewalk (SF)	Bus Pads (SF)	Comments
004	1942	Dolores	Dr	Dolores Dr	37			pl@1941, 2 stones
004	1945 1946	Dolores Dolores	Dr Dr	Dolores Dr Dolores Dr	64	[		pi@1941, 2 stones
004	1946	Dolores	Dr	Dolores Dr	27			@dw
004	1949	Dolores	Dr	Dolores Dr	80			
004	1953	Dolores	Dr	Dolores Dr	80			pl@1957, 4 stones
004	1953	Dolores	Dr	Dolores Dr	133			
004	1953	Dolores	Dr	Dolores Dr		24	(	waterway
004	1954	Dolores	Dr	Dolores Dr	59			@dw
004	1957	Dolores	Dr	Dolores Dr	32			pl@1953, 4 stones
004	1958	Dolores	Dr	Dolores Dr	117			pl@1962, 6 stones total
004		Dolores	Dr	Dolores Dr	53			pl@1958, 6 stones total
004		Dolores	Dr	Dolores Dr	53			
004		Dolores	Dr	Dolores Dr	160			
004		Dolores	Dr	Dolores Dr	53			
		Dolores	Dr	Dolores Dr	53			
004		Dolores	Dr	Dolores Dr Dolores Dr	139			@dw
	1978 1990	Dolores Dolores	Dr Dr	Dolores Dr Dolores Dr	27			
		Dondee	Rd	. Dondee Rd	53			@1821
004		Dondee	Rd	Dondee Rd	27			@1926
		Dondee	Rd	Dondee Rd	27			
004		Dondee	Rd	Dondee Rd	53			@dw, @1903
004		Dondee	Rd	Dondee Rd	64			
004		Dondee	Rd	Buckeye Rd	53			
		Dondee	Rd	Dondee Rd	53			@1821
004	1802	Dondee	Rd	Dondee Rd	64			
004	1802	Dondee	Rd	Dondee Rd	107			@1804
004	1802	Dondee	Rd	Dondee Rd	27			@dw, @1824
004	1802	Dondee	Rd	Dondee Rd	64			· ·
004	1801	Ellen	Ave	Ellen Ave	53			
004		Ellen	Ave	Ellen Ave	80			
004		Ellen	Ave	Ellen Ave	53			
		Ellen	Ave	Ellen Ave	53			
		Ellen	Ave	Ellen Ave	27			
		Ellen	Ave	Ellen Ave	13			pl@1914, 1 stone
		Ellen Ellen	Ave Ave	Ellen Ave Ellen Ave	160			pl@1918, 7 stones, sas adjust @dw
		Ellen	Ave	Ellen Ave	13			pl@1910, 1 stone
		Ellen	Ave	Ellen Ave	27			pl@1914, 1 stone
	1922		Ave	Ellen Ave	27			
	1926		Ave	Ellen Ave	59			pl@1930, 4 stones total
004	1930	Ellen	Ave	Ellen Ave	59			pl@1926, 4 stones
		Ellen	Ave	Ellen Ave	107			@dw
004	1934	Ellen	Ave	Ellen Ave	27			
		Ellen	Ave	Ellen Ave	27			
		Ellen	Ave	Ellen Ave	32			
		Ellen	Ave	Ellen Ave	53	· .		
		Ellen	Ave	Ellen Ave	59			pl@1950, 4 stones
		Ellen	Ave	Ellen Ave	53			
		Ellen	Ave	Ellen Ave	59			pl@1946, 4 stones
	1950		Ave	Ellen Ave	16			pl@2002, 2 stones
		Ellen Ellen	Ave Ave	Ellen Ave	43			pl@2006, 6 stones totalpl@1950, 2 stones
		Ellen	Ave	Ellen Ave Ellen Ave	53			pie 1990, 2 stones
		Ellen	Ave	Ellen Ave	- 69			pl@2002, 6 stones total
~~~~~		Eilen	Ave	Ellen Ave	107			
		Ellen	Ave	Ellen Ave	16			pl@2014, 4 stones
		Ellen	Ave	Ellen Ave	112			· · · · · · · · · · · · · · · · · · ·
		Ellen	Ave	Ellen Ave	93			pl@2010, 4 stones
		Ellen	Ave	Ellen Ave	160			@dw
	2022	Ellen	Ave	Ellen Ave	133			
004	2026	Ellen	Ave	Ellen Ave	107	_		
	1 Holl		Ct	Pebblebrook Dr	133			
	2 Holl		Ct	Pebblebrook Dr	80			
		La Sierra	Way	Ellen Ave	32			
		La Sierra	Way	La Sierra Way	53			
		La Sierra	Way	La Sierra Way	59			
004	1901	La Sierra	Way	Ellen Ave	32	•		
						14		

				Distr	ict 16 Sidew	alk Repairs	3
			<b>-</b>		Contract #	-	F
Ward	Address		Frontage	Remove & Replace Sidewalk (SF)	New Sidewalk (SF)	Bus Pads (SF)	Comments
004	1909 La Sierra	Way	La Sierra Way	160			@dw
004	1913 La Sierra	Way	La Sierra Way	27			
004	1921 La Sierra	Way	La Sierra Way	53			
004 004	1925 La Sierra 1929 La Sierra	Way Way	La Sierra Way La Sierra Way	53			
004	1929 La Sierra	Way	La Sierra Way	33			
004	1929 La Sierra	Way	La Sierra Way	27			
004	1937 La Sierra	Way	La Sierra Way	27			
004	1937 La Sierra	Way	La Sierra Way	27			
004	1 Leona Ct		Tarragon Dr	68			pl@1925, 4 stones total
004	1 Leona Ct		Leona Ct	64	·		
004	1 Loretta Ct		Loretta Ct	27			
004	2 Loretta Ct 2 Loretta Ct		Loretta Ct Loretta Ct	53 53			
004	1905 Loretta	Ln	Loretta Ln	53			
004	1909 Loretta	Ln	Loretta Ln	27			
004	1909 Loretta	Ln	Loretta Ln	64			
004	1913 Loretta	Ln	Loretta Ln	53			
004	1913 Loretta	Ln	Loretta Ln	80			
004	1914 Loretta	Ln	Loretta Ln	80			
004	1918 Loretta	Ln	Loretta Ln	187			
004	1922 Loretta 1925 Loretta	 	Loretta Ln Christine Ln	80 32			@dw
004	1925 Loretta	Ln	Loretta Ln	107			· · · · · · · · · · · · · · · · · · ·
004	1925 Loretta	 Ln	Christine Ln	53			
004	1925 Loretta	Ln	Loretta Ln	187			
004	1925 Loretta	Ln	Loretta Ln	107			
004	1926 Loretta	Ln	Loretta Ln	112			
004	1926 Loretta	Ln	Christine Ln	107			
004	1818 Paso Roble	Way	Paso Roble Way	107			
004	1906 Paso Roble	Way	Paso Roble Way	53			@dwpl@1914, 3 stones
004 004	1910 Paso Roble 1914 Paso Roble	Way Way	Paso Roble Way Paso Roble Way	69 16			pl@1914, 5 stones
004	1914 Paso Roble	Way	Paso Roble Way	10	24		waterway
004	1918 Paso Roble	Way	Paso Roble Way	53			
004	1922 Paso Roble	Way	Paso Roble Way	53			
004	1922 Paso Roble	Way	Paso Roble Way	80			pl@1926, 7 stones
004	1926 Paso Roble	Way	Paso Roble Way	123			pl@1922, 7 stones
004	1934 Paso Roble	Way	Paso Roble Way	80			
004	1938 Paso Roble 5006 Pebblebrook	Way Dr	Paso Roble Way Pebblebrook Dr	27 53			
	5006 Pebblebrook	Dr	Pebblebrook Dr	160			· · · · · · · · · · · · · · · · · · ·
004	5006 Pebblebrook	Dr	Pebblebrook Dr	112			
004	5010 Pebblebrook	Dr	Pebblebrook Dr	80			@dw
004	5010 Pebblebrook	Dr	Pebblebrook Dr	32			
004	5013 Pebblebrook	Dr	Pebblebrook Dr	27			
004	5013 Pebblebrook	Dr	Pebblebrook Dr	53			
004	5017 Pebblebrook	Dr	Pebblebrook Dr	69			pl@5021, 4 stones
004	5021 Pebblebrook 5021 Pebblebrook	Dr Dr	Pebblebrook Dr Pebblebrook Dr	40 96			pl@5017, 4 stones pl@5025, 7 stones total
004	5021 Pebblebrook	Dr	Pebblebrook Dr	27			presses, / startes total
004	5022 Pebblebrook	Dr	Pebblebrook Dr	53			
	5025 Pebblebrook	Dr	Pebblebrook Dr	53			
004	5025 Pebblebrook	Dr	Pebblebrook Dr	96			pl@5021, 7 stones total
004	5029 Pebblebrook	Dr	Pebblebrook Dr	27			
004	5101 Pebblebrook	Dr	Pebblebrook Dr	53			
004	5105 Pebblebrook	Dr	Pebblebrook Dr	13			pl@5109, 3 stones
	5106 Pebblebrook	Dr	Pebblebrook Dr	80			nl@5105_3.stones
	5109 Pebblebrook 5109 Pebblebrook	Dr Dr	Pebblebrook Dr Pebblebrook Dr	69 27			pl@5105, 3 stones
004	5110 Pebblebrook	Dr	Pebblebrook Dr	27			
	5110 Pebblebrook	Dr	Pebblebrook Dr	107			
	5110 Pebblebrook	Dr	Pebblebrook Dr	85			
	5110 Pebblebrook	Dr	Pebblebrook Dr	32			
	5110 Pebblebrook	Dr	Pebblebrook Dr		24		waterway
	5113 Pebblebrook	Dr	Pebblebrook Dr	80			
	13 Sandlewood	Cir	Sandlewood Cir	53			park
	14 Sandlewood	Cir	Sandlewood Cir	80			pl@18, 5 stones
004	14 Sandlewood	Cir	Sandlewood Cir	123			pierto, 5 stories

	···· <del>- · · · · · · · · · · · · · · · · </del>		i	Distr	ict 16 Sidew Contract #	-	S
Ward	Addres	S	Frontage	Remove & Replace Sidewalk (SF)	New Sidewalk (SF)	Bus Pads (SF)	Comments
004	18 Sandlewood	Cir	Sandlewood Cir	16			pl@14, 5 stones
004	2 Sandlewood	Cir	Sandlewood Cir	133			
004 004	2 Sandlewood 2 Sandlewood	<u>Cir</u> Cir	Sandlewood Cir Sandlewood Cir	- 80 9			top corners of ramp
004	5 Sandlewood	Cir	Sandlewood Cir	80			
004	5 Sandlewood	Cir	Sandlewood Cir	59			pl@9, 4 stones total
004	6 Sandlewood	Cir	Sandlewood Cir	165			
004	6 Sandlewood	Cir	Sandlewood Cir	112			
004	9 Sandlewood	Cir	Sandlewood Cir	80			
004	9 Sandlewood	Cir	Sandlewood Cir	53			pl@5, 4 stones total
004	5021 Stonehaven 5025 Stonehaven	Dr Dr	Stonehaven Dr Stonehaven Dr	59 75			nl@5020_7_stance_total
004	5026 Stonehaven	Dr	Stonehaven Dr	112			pl@5029, 7 stones total @dw
004	5029 Stonehaven	Dr	Stonehaven Dr	123			
004	5101 Stonehaven	Dr	Stonehaven Dr	80			
004	5102 Stonehaven	Dr	Stonehaven Dr	16			pl@5106, 3 stones -
004	5102 Stonehaven	Dr	Stonehaven Dr	32			
004	5105 Stonehaven	Dr	Stonehaven Dr	59			
004	5106 Stonehaven	Dr	Stonehaven Dr	69		<del></del>	pl@5102, 3 stones total
004 004	5106 Stonehaven 5109 Stonehaven	Dr Dr	Stonehaven Dr	32 85			
004	5109 Stonehaven 5110 Stonehaven	Dr Dr	Stonehaven Dr Stonehaven Dr	27			<u></u>
004	5110 Stonehaven	Dr	Stonehaven Dr	27			
004	5110 Stonehaven	Dr	Stonehaven Dr	27			
004	5113 Stonehaven	Dr	Stonehaven Dr	59			
004	5114 Stonehaven	Dr	Stonehaven Dr	27			pl@5118, 2 stones
004	5117 Stonehaven	Dr	Vondron Rd	25			
004	5117 Stonehaven	Dr	Stonehaven Dr	27			
004	5117 Stonehaven 5118 Stonehaven	Dr Dr	Stonehaven Dr	53 27			
004 004	5118 Stonehaven 1801 Tarragon	Dr	Stonehaven Dr Tarragon Dr	53			pl@5114, 2 stones
004	1801 Tarragon	Dr	Tarragon Dr	27			@dw
004	1806 Tarragon	Dr	Tarragon Dr	27			
004	1806 Tarragon	Dr_	Tarragon Dr	53			@dw
004	1809 Tarragon	Dr	Tarragon Dr	27			@dw
004	1818 Tarragon	Dr	Tarragon Dr	53			@dw
004 004	1902 Tarragon 1906 Tarragon	Dr Dr	Tarragon Dr Tarragon Dr	27 27			· · · · · · · · · · · · · · · · · · ·
	1910 Tarragon	Dr	Tarragon Dr	27			@dw
004	1918 Tarragon	Dr	Tarragon Dr	- 112			
004	1918 Tarragon	Dr	Tarragon Dr	59			@dw
004	1925 Tarragon	Dr	Tarragon Dr	55			pl@1, 4 stones total
	1801 Vondron	Rd	Buckeye Rd	75			
	1801 Vondron	Rd	Buckeye Rd	75			
	1809 Vondron 1809 Vondron	Rd Rd	Vondron Rd Camilla	59	24		waterway
	1901 Vondron	Rd Rd	Camilla	53			waterway
	1901 Vondron	Rd	Camilla	80			
	1901 Vondron	Rđ	Vondron Rd	5			pl@1905, 1 stone
	1905 Vondron	Rd	Vondron Rd	21			pl@1901, 1 stone
	1906 Vondron	Rd	Vondron Rd	80			pl@5121, 4 stones
	1906 Vondron	Rd	Vondron Rd	53			
	1913 Vondron	Rd Rd	Vondron Rd	160			
	1914 Vondron 1921 Vondron	Rd Rd	Vondron Rd Vondron Rd	<u>80</u> 27			
	2009 Vondron	Rd	Vondron Rd	25			
	2017 Vondron	Rd	Vondron Rd	55			
	2025 Vondron	Rd	Vondron Rd	25			
	2026 Vondron	Rd	Vondron Rd	25			
	2029 Vondron	Rd	Vondron Rd	133			
	2029 Vondron	Rd	Ellen Ave	80			
	2029 Vondron 2029 Vondron	Rd Rd	Vondron Rd Vondron Rd	25 80		——	
	2029 Vondron 2034 Vondron	Rd	Vondron Rd	50	- 		Fop of ramp.
	1110 Acewood	Blvd	Acewood Blvd	25			
	1114 Acewood	Blvd	Acewood Blvd	40		1	Ferrace walk/ramp, no curb cut, no d.w.f.
	1130 Acewood	Blvd	Acewood Blvd	25			
	1210 Acewood	Blvd	Acewood Blvd	30			@dw
005	1318 Acewood	Blvd	Acewood Blvd	40		I	Ferrace walk/ramp, no curb cut, no d.w.f.

					Distr	ict 16 Sidew		
	ſ				0	Contract #	8074	
Ward		Address		Frontage	Remove & Replace Sidewalk (SF)	New Sidewalk (SF)	Bus Pads (SF)	Comments
005	1318	Acewood	Blvd	Acewood Bivd	100	( )		
005	<u> </u>	Acewood	Blvd	Acewood Blvd	25			@dw
005	1406	Acewood	Blvd	Acewood Blvd	25			
005	1406	Acewood	Blvd	Acewood Blvd	25			
005	1514	Angel Crest	Way	Angel Crest Way	107			
005		Angel Crest	Way	Angel Crest Way	59			
005		Angel Crest	Way	Angel Crest Way	53			@dw
005		Angel Crest	Way	Angel Crest Way	53			
005		Angel Crest	Way	Angel Crest Way	44			pl@1613, 3 stones total
005		Angel Crest	Way	Angel Crest Way	27			
005		Angel Crest	Way	Angel Crest Way	107			
005 005		Angel Crest	Way Way	Angel Crest Way	36 80			pl@1605, 3 stones total
005		Angel Crest Angel Crest	Way	Angel Crest Way Angel Crest Way	27			
005		Angel Crest	Way	Angel Crest Way	32			
005		Angel Crest	Way	Angel Crest Way	53			
005	·	Angel Crest	Way	Angel Crest Way	53			
005		Angel Crest	Way Way	Angel Crest Way	53			· · · · ·
		Angel Crest	Way	Angel Crest Way	16			pl@1630, 3 stones total
		Angel Crest	Way	Angel Crest Way	64			pl@1626, 3 stones total
		Angel Crest	Way	Angel Crest Way	59			
005		Angel Crest	Way	Halo Ln	27			
005	1633	Angel Crest	Way	Halo Ln	59			
005	4920 E	Buckeye	Rd	E Buckeye Rd	27			pl@4924, 2 stones
005	4924 E	Buckeye	Rd	E Buckeye Rd	30			
005	4924 E	Buckeye	Rd	E Buckeye Rd	27			pi@4920, 2 stones
005	5102 E	Buckeye	Rd	E Buckeye Rd	53			
005	5114 E	Buckeye	Rd	E Buckeye Rd	27			
005		Buckeye	Rd	E Buckeye Rd	80			
005		Buckeye	Rd	Vondron Rd	245			
005		Buckeye	Rd	E Buckeye Rd	144			
005		Buckeye	Rd	E Buckeye Rd	100			Median Ramp
005		Buckeye	Rd	Vondron Rd	240			
005		Buckeye	Rd	E Buckeye Rd	27			
005 005		Cottage Grove Cottage Grove	Rd Rd	Lumberman's Trl Cottage Grove Rd	25		100	(J1)-S SIDE OF COTTAGE GROVE RD, E OF LUMBERMANS TR-BUS PAD ONLY
		Cottage Grove	Rd	Cottage Grove Rd	75		100	111-3 SIDE OF COTTAGE GROVE RD, E OF LUMIBERIVIANS TR-BUS PAD ONLY
	4521	Cottage Grove	Rd	Acewood Blvd	25			
005		Cottage Grove	Rď	Acewood Blvd	25			@dw, 7"
005	4521	Cottage Grove	Rd	Acewood Blvd	25			euw, /
005		Cottage Grove	Rd	Cottage Grove Rd	107			BEHIND RAMP
		Cottage Grove	Rd	Cottage Grove Rd	144			
		Dondee	Rd	Dondee Rd	80		·	
005		Dondee	Rď	Dondee Rd	21			pl@1609, 3 stones total
005	1609	Dondee	Rd	Dondee Rd	85			
005	1609	Dondee	Rd	Dondee Rd	60			pl@1605, 3 stones total
		Dondee	Rd	Dondee Rd	27			@dw
005	1614	Dondee	Rd	Dondee Rd	10			pl@1618, 2 stones total
005	1617	Dondee	Rd	Dondee Rd	80			
005		Dondee	Rd	Dondee Rd	44			pl@1614, 2 stones total
		Dondee	Rd	Dondee Rd	53			
		Dondee	Rd	Dondee Rd	27			@dw
		Dondee	Rd	Dondee Rd	80			
		Dondee	Rd	Buckeye Rd	187			
		Dondee	Rđ	Dondee Rd	53			
		Dondee	Rd	Dondee Rd	27			
		Dondee	Rd	E Buckeye Rd			100	(01)-N SIDE OF E BUCKEYE RD, W OF DONDEE RD-BUS PAD ONLY
		Dondee	Rd	E Buckeye Rd	32			@dw
005		Ellen	Ave	E Buckeye Rd	27			nl@4905_4_stance_tatal
		Halo	Ln	Halo Ln	62 42			pl@4805, 4 stones total pl@4801, 4 stones total
		Halo Halo	Ln In	Halo Ln Halo Ln	42 59			pr@4001, 4 stories total
		Halo Halo	Ln Ln	Halo In Halo In	80			pl@1702, 4 stones total
		Halo	Ln Ln	Halo Ln Halo Ln	53			ארשיבריטב, א פוטוובט נטנמו
		Halo	Ln .	Halo Ln	85			@dw
		Homberg	Ln	Homberg Ln	53			e an
		Homberg	Ln	Homberg Ln	53			· · · · · · · · · · · · · · · · · · ·
		Homberg	Ln	Sherven Dr	21			At PL 5106 Sherven, part of 4 total squares.
		Homberg		Homberg Ln	53			

				Dist	ict 16 Sidev	valk Repair	s
 					Contract #	8074	
Ward	Addre	55	Frontage	Remove & Replace Sidewalk (SF)	New Sidewalk (SF)	Bus Pads (SF)	Comments
005	1613 Homberg	Ln	Homberg Ln	53			
005	1617 Homberg	Ln	Homberg Ln	80-			
005	1618 Homberg	Ln	Homberg Ln	80			
005 005	1 Jaarsma 1022 Lumbermans	Ct	Twilight Trl Lumbermans Trl	53			@dw, 7"
005	1022 Lumbermans		Lumbermans Trl	25			(euw, /
005	1025 Lumbermans	Trl	Lumbermans Trl	50			
005	1102 Lumbermans	Trl	Lumbermans Trl	50			
005	5105 Sherven	Dr	Sherven Dr	85 50			A. J.N.
005 005	5106 Sherven 5106 Sherven	Dr Dr	Sherven Dr Sherven Dr	80			At driveway. At PL 1509 Homberg, part of 4 total squares.
005	5106 Sherven	Dr	Sherven Dr	50			
005	5109 Sherven	Dr	Sherven Dr	55			
005	5110 Sherven	Dr	Sherven Dr	25			
005 005	5114 Sherven 5114 Sherven	Dr Dr	Sherven Dr Sherven Dr	75 50			At driveway.
005	4609 Starker	Ave	Dondee Rd	53			At unveway.
005	4701 Starker	Ave	Starker Ave	25			
005	4701 Starker	Ave	Starker Ave	27			
005	4701 Starker	Ave	Dondee Rd	80			
005	4805 Starker 4817 Starker	Ave Ave	Starker Ave Starker Ave	50 35		·	@dw
	1501 Tarragon	Dr	Tarragon Dr	27			pl@1505, 2 stones total
005	1502 Tarragon	Dr	Starker Ave	1.00			
	1505 Tarragon	Dr	Tarragon Dr	27			pl@1501, 2 stones total
	1505 Tarragon	Dr	Tarragon Dr	80			
005 005	1510 Tarragon 1513 Tarragon	Dr Dr	Tarragon Dr Tarragon Dr	53			
	1513 Tarragon	Dr	Tarragon Dr	18			pl@1601, 1 stone total
	1601 Tarragon	Dr	Tarragon Dr	80			
005	1601 Tarragon	Dr	Tarragon Dr	11			pl@1513, 1 stone total
005	1601 Tarragon	Dr	Tarragon Dr	141			@dw, pl@1605, 10 stones total
005	1602 Tarragon 1602 Tarragon	Dr Dr	Tarragon Dr Tarragon Dr	85 80			@dw
	1605 Tarragon	Dr	Tarragon Dr	131			pl@1601, 10 stone stotal, @dw
	1609 Tarragon	Dr	Tarragon Dr	130			pl@1613, 5 stones total
	1610 Tarragon	Dr	Tarragon Dr	59			
	1613 Tarragon 1613 Tarragon	Dr Dr	Tarragon Dr	4 80			pl@1613, 5 stones total
	1613 Tarragon 1614 Tarragon	Dr	Tarragon Dr Tarragon Dr	85			
	1618 Tarragon	Dr	Tarragon Dr	133			
005	1625 Tarragon	Dr	Tarragon Dr	27			
	1701 Tarragon	Dr	Tarragon Dr	27			@dw
	1714 Tarragon 1718 Tarragon	Dr Dr	Tarragon Dr Tarragon Dr	112 80			
	1718 Tarragon 1501 Twilight	Trl	Starker Ave	32			
	1501 Twilight	Trl	Starker Ave	55			
	1501 Twilight	Trl	Twilight Trl	55			
	1501 Twilight	Trl	Starker Ave	59			
	1505 Twilight 1506 Twilight	Trl Trl	Twilight Trl Twilight Trl	53 80			
	1513 Twilight	Trl	Twilight Trl	32			
	1521 Twilight	Trl	Twilight Trl	107			
	1528 Twilight	Trl	Twilight Trl	27		]	
	1529 Twilight		Twilight Trl	59			· · · · · · · · · · · · · · · · · · ·
	1537 Twilight 1601 Twilight	Trl Trl	Twilight Trl Twilight Trl	32 85			
	1602 Twilight	Trl	Twilight Trl	27			
	1609 Twilight	Trl	Twilight Trl	85			
	1609 Twilight	Tri	Twilight Trl	7		I	pl@1613, 1 stone total
	1610 Twilight	Trl Trl	Twilight Trl Twilight Trl	27 27			pl@1509_1_staps_tatal
	1613 Twilight 1613 Twilight	Iri Trl	Twilight Trl	53			pl@1609, 1 stone total
	1613 Twilight	Trl	Twilight Trl	107			
005	1614 Twilight	Trl	Halo Ln		24		waterway
	1614 Twilight	Trl	Twilight Trl	27			
	1702 Twilight	Tri	Twilight Trl	41			pl@1706, 3 stones total
	1702 Twilight 1702 Twilight	Trl 	Halo Ln Halo Ln	28	24		waterway ol@4817, 4 stones total
005	TYON I WINBUIT	111		20		I	

					DIST	ict 16 Sidew Contract #		
Ward		Addre	ISS	Frontage	Remove & Replace Sidewalk (SF)	New Sidewalk (SF)	Bus Pads (SF)	Comments
005	1706	Twilight	Trl	Twilight Trl	64			pl@1710, 6 stones total, @dw
005	1706	Twilight	Trl	Twilight Trl	41			pl@1702, 3 stones total
005	1709	Twilight	Trí	Twilight Trl	107			
005	1710	Twilight	Trl	Twilight Tri	80			
005	1710	Twilight	Trl	Twilight Trl	42	~		pl@1710, 6 stones total
005	1501	Vondron	Rd	Vondron Rd	27			
005	1502 1513	Vondron Vondron	Rd Rd	Vondron Rd Vondron Rd	53			
005 005	1609	Vondron	Rd	Vondron Rd	59			
005	1609	Vondron	Rd	Vondron Rd	187			
005	1613	Vondron	Rd	Vondron Rd	32			pl@1609, 3 stones total
005	1614	Vondron	Rd	Vondron Rd	53			
005	1614	Vondron	Rd	Vondron Rd	107			an a
005	1617	Vondron	Rd	Vondron Rd	59			
005	1617	Vondron	Rđ	Vondron Rd	53			@dw
005	1618	Vondron	Rd	Vondron Rd	27			
005	1709	Vondron	Rd	Vondron Rd	107			
005	1709	Vondron	Rd	Vondron Rd	107			
005	1709	Vondron	Rd	Vondron Rd	80		-	
005	1710	Vondron	Rd	Vondron Rd	160			
006	·	Academy	Dr	Academy Dr Academy Dr	55 75			
006 006	4617 4617	Academy Academy	Dr Dr	Academy Dr Academy Dr	25			pl@4621, 1 stone total
006	4617	Academy	Dr	Academy Dr	25			
006	4621	Academy	Dr	Academy Dr	25			· · · · · · · · · · · · · · · · · · ·
006		Academy	Dr	Academy Dr	35			
006	4621	Academy	Dr	Academy Dr	5			pl@4617, 1 stone total
006		Academy	Dr	Academy Dr	50			······································
006	4714	Academy	Dr	Academy Dr	100			
006	4726	Academy	Dr	Academy Dr	64			+12' curb
006	4726	Academy	Dr	Academy Dr	60			@dw
006	4802	Academy	Dr	Academy Dr	55			
006		Academy	Dr	Academy Dr	75			·
006	4809	Academy	Dr	Academy Dr	100			
006	4814	Academy	Dr	Academy Dr	25			
006	4906	Academy	Dr	Academy Dr	25			@dw
006		Academy	Dr	Academy Dr	25			
006	5021 5021	Academy Academy	Dr Dr	Academy Dr Academy Dr	25			
006	5021	Academy	Dr	Academy Dr	50			······································
006		Academy	Dr	Academy Dr	55			
006		Academy	Dr	Academy Dr	125			
		Academy	Dr	Academy Dr	100			
006	5106	Academy	Dr	Painted Post Dr	53			Elvehjem School
006	5106	Academy	Dr	Painted Post Dr	24			REMOVE DRAINAGE FLUME
006	5106	Academy	Dr	Painted Post Dr	117			Elvehjem School
006	5106	Academy	Dr	Painted Post Dr	133			SIDEWALK TO LOWER RAMP,RUN OF 10, 5-ASSESS, 5-NONASSESS, ALSO ELIMINATE DRAINAGE FLUME
006	5106	Academy	Dr	Painted Post Dr	27			Elvehjem School
006		Academy	Dr	Painted Post Dr	133			SIDEWALK TO LOWER RAMP,RUN OF 10, 5-ASSESS, 5-NONASSESS, ALSO ELIMINATE DRAINAGE FLUME
006		Academy	Dr	Painted Post Dr	64			+30' curb
		Academy	Dr	Academy Dr	80 80			
006 006		Academy Academy	Dr Dr	Academy Dr Academy Dr	25	· · · · ·		
		Academy	Dr	Academy Dr	25			
		Academy	Dr	Academy Dr	25			
006		Academy	Dr	Academy Dr	112			
006		Academy	Dr	Academy Dr	53			· · · · · · · · · · · · · · · · · · ·
		Academy	Dr	Academy Dr	112			
		Academy	Dr	Academy Dr	80			
	5222	Academy	Dr	Academy Dr	53			
006	5225	Academy	Dr	Academy Dr	80			
006	1129	Acewood	Blvd	Acewood Blvd	25			
006	1213	Acewood	Blvd	Acewood Blvd	64			
		Acewood	Blvd	Acewood Blvd	75			
006	1317	Acewood	Blvd	Acewood Blvd	62 40			pl@1325, 4 stones total pl@1317, 4 stones total
006	1325	Acewood	Blvd	Academy Dr				

				Distr	ict 16 Sidew	alk Repairs	B
				- p	Contract #	8074	Y
Ward	. Address	:	Frontage	Remove & Replace Sidewalk (SF)	New Sidewalk (SF)	Bus Pads (SF)	Comments
006	1 Ammerman	Cir	Kalas St	53			
006	10 Ammerman	Cir	Ammerman Cir	17			pl@14, 1 stone total
006	10 Ammerman	Cir	Ammerman Cir	27			
006	14 Ammerman 14 Ammerman	<u> </u>	Ammerman Cir Ammerman Cir	53			
006	14 Ammerman	Cir	Ammerman Cir	11			pl@10, 1 stone total
006	18 Ammerman	Cir	Ammerman Cir	133			@dw
006	21 Ammerman	Cir	Ammerman Cir	80 -			@dw
006	22 Ammerman	Cir	Ammerman Cir	27			
006	6 Ammerman	Cir	Ammerman Cir	85			
006	9 Ammerman	Cir	Ammerman Cir	85	24		Waterus
006	1005 Amsterdam 1005 Amsterdam	Ave Ave	Amsterdam Ave Amsterdam Ave	53	24		Waterway
006	1005 Amsterdam	Ave	Ellen Ave	27			
006	1005 Amsterdam	Ave	Amsterdam Ave	133			
006	1009 Amsterdam	Ave	Amsterdam Ave	107			
006	1014 Amsterdam	Ave	Amsterdam Ave	27			
006	1018 Amsterdam	Ave	Amsterdam Ave	139			
006	1117 Amsterdam	Ave	Amsterdam Ave	64			
006	1202 Amsterdam 1205 Amsterdam	Ave Ave	Amsterdam Ave Amsterdam Ave	53			· · · · · · · · · · · · · · · · · · ·
006	1205 Amsterdam	Ave	Amsterdam Ave	64			
006	1213 Amsterdam	Ave	Amsterdam Ave	27			· · · · · · · · · · · · · · · · · · ·
006	1221 Amsterdam	Ave	Amsterdam Ave	67	-		pl@1225, 4 stones total
006	1222 Amsterdam	Ave	Amsterdam Ave	73			pl@1226, 4 stones total
006	1222 Amsterdam	Ave	Amsterdam Ave	80			
006	1225 Amsterdam	Ave	Amsterdam Ave	41			pl@1221, 4 stones total
006	1226 Amsterdam	Ave	Amsterdam Ave	27			
006	1226 Amsterdam 1226 Amsterdam	Ave	Amsterdam Ave	27			@dw
006	1226 Amsterdam 1301 Amsterdam	Ave Ave	Amsterdam Ave	34 80			pl@1222, 4 stones total
	1309 Amsterdam	Ave	Amsterdam Ave	107			
	1401 Angel Crest	Way	Angel Crest Way	25			
006	1401 Angel Crest	Way	Angel Crest Way	2.5			@dw
006	1414 Angel Crest	Way	Angel Crest Way	50			
006	1005 Bay Ridge	Rd	Cottage Grove Rd	27			city snow route
006	1005 Bay Ridge	Rd	Cottage Grove Rd	85			city snow route
	1009 Bay Ridge 1010 Bay Ridge	Rd Rd	Cottage Grove Rd Bay Ridge Rd	107 50			city snow route
	1010 Bay Ridge	Rd	Cottage Grove Rd	53			city snow route
	1017 Bay Ridge	Rd	Bay Ridge Rd	32			
006	1017 Bay Ridge	Rd	Bay Ridge Rd	27			·
	1021 Bay Ridge	Rd	Bay Ridge Rd	80			water box adjust
	1025 Bay Ridge	Rd	Bay Ridge Rd	27			
	1026 Bay Ridge	Rd	Bay Ridge Rd	32			O Ju
	1029 Bay Ridge 1029 Bay Ridge	Rd Rd	Bay Ridge Rd Bay Ridge Rd	- <u>32</u> 53			@dw
	1029 Bay Ridge	Rd Rd	Bay Ridge Rd	27			
	1102 Bay Ridge	Rd	Bay Ridge Rd	53			
	1106 Bay Ridge	Rd	Bay Ridge Rd	27			
	1109 Bay Ridge	Rd	Bay Ridge Rd	27			
	1110 Bay Ridge	Rd	Bay Ridge Rd	59			@dw
	1114 Bay Ridge	Rd	Bay Ridge Rd	27			
	1117 Bay Ridge	Rd	Bay Ridge Rd	32			
	1202 Bay Ridge 1205 Bay Ridge	Rd Rd	Bay Ridge Rd Bay Ridge Rd	27 37			
	1205 Bay Ridge	Rd	Bay Ridge Rd	16			pl@1213, 6 stones total
	1209 Bay Ridge	Rd Rd	Bay Ridge Rd	27		<u> </u>	
	1213 Bay Ridge	Rd	Bay Ridge Rd	147		I	pl@1209, 6 stones total
	1221 Bay Ridge	Rd	Bay Ridge Rd	48			pl@1225, 3 stones total
	1225 Bay Ridge	Rd	Bay Ridge Rd	37		F	pl@1221, 3 stones total
	1226 Bay Ridge	Rd	Bay Ridge Rd	80			
	1301 Bay Ridge	Rd	Bay Ridge Rd	27			@dw
	1305 Bay Ridge 1309 Bay Ridge	Rd Rd	Bay Ridge Rd Bay Ridge Rd	27 85			
	1310 Bay Ridge	Rd	Bay Ridge Rd	32			@dw
	1314 Bay Ridge	Rd	Bay Ridge Rd	91		f	
006 (1							
	1317 Bay Ridge	Rd	Bay Ridge Rd	53			

Γ			Distr	ict 16 Sidew	alk Repairs	5
	Y	1		Contract #	•	r
Ward	Address	Frontage	Remove & Replace Sidewalk (SF)	New Sidewalk (SF)	Bus Pads (SF)	Comments
006	1 Bea Cir	Kalas St	53			
006	1 Bea Cir	Bea Cir	133			pl@5606, 6 stones total
006	1 Brookins Ct	S Thompson Dr	105			
006	1 Brookins Ct 2 Brookins Ct	S Thompson Dr S Thompson Dr	50			6 stones behind ramp, 4-NA, 2-A
006	2 Brookins Ct	S Thompson Dr	107			6 stones behind ramp, 4-NA, 2-A
	2 Brookins Ct	S Thompson Dr	100			
	2 Brookins Ct	S Thompson Dr	25			
006	2 Brookins Ct	S Thompson Dr	50			
006 `	6 Brookins Ct	S Thompson Dr	25			
	6 Brookins Ct	S Thompson Dr	53			
	5602 E Buckeye Rd	E Buckeye Rd	133			
	5606 E Buckeye Rd	E Buckeye Rd	107			@dw
	5610 E Buckeye Rd 5614 E Buckeye Rd	E Buckeye Rd E Buckeye Rd	<u>27</u> 53			pl@5618, 4 stones total
	5618 E Buckeye Rd	E Buckeye Rd	107			
	5618 E Buckeye Rd	E Buckeye Rd	59			pi@5614, 4 stones total
	1 Coffey Cir	Grafton Rd	93			pl@1, 4 stones total
	1 Coffey Cir	Grafton Rd	133			
006	2 Coffey Cir	Grafton	53			
	2 Coffey Cir	Grafton	133			
	4601 Cottage Grove Rd	Acewood Blvd	25			@dw
	4901 Cottage Grove Rd	Stacy Ln	25 50			@dw, 7"
_006 006	4901 Cottage Grove Rd 1 Dinauer Ct	Stacy Ln S Thompson Dr	107			
006	1 Dinauer Ct	E Buckeye Rd	27			
006	1 Dinauer Ct	S Thompson Dr	107			
006	1 Dinauer Ct	S Thompson Dr	53			
006	2 Dinauer Ct	S Thompson Dr	213			
006	2 Dinauer Ct	S Thompson Dr	133			
006	2 Dinauer Ct	S Thompson Dr	27			pl@1, 5 stones total
	1109 Droster Rd	Droster Rd	32			@dw
006	1301 Droster Rd 1309 Droster Rd	Droster Rd Droster Rd	133			
006	1313 Droster Rd	Droster Rd	107			
	1313 Droster Rd	Droster Rd	53			
006	1314 Droster Rd	Painted Post Dr	27			-
006	1401 Droster Rd	Droster Rd	1.00			LOWERING RAMP
	1401 Droster Rd	Droster Rd	80			SIDEWALK TO LOWER RAMP
006	1405 Droster Rd	Droster Rd	59			
	1405 Droster Rd	Droster Rd	53			
006	1413DrosterRd1429DrosterRd	Droster Rd Grafton	27 85			pl@1602, 4 stones total, park
	1429 Droster Rd	Droster Rd	80			park
	1429 Droster Rd	Droster Rd	165			park
	1429 Droster Rd	Kalas	53			
	1429 Droster Rd	Kalas	107			
	1429 Droster Rd	Kalas		24		waterway
	1429 Droster Rd	Kalas	80			
	1429 Droster Rd	Grafton	107			
	1501 Droster Rd	E Buckeye Rd	460	24		City Greenway, waterway
	1501 Droster Rd 1509 Droster Rd	E Buckeye Rd Droster Rd	469 27			pl@1730, 20 stones total @dw
	1509 Droster Rd 1509 Droster Rd	Droster Rd	27			
	1513 Droster Rd	Droster Rd	80			
	1513 Droster Rd	Droster Rd	30			pl@1517, 3 stones total
	1517 Droster Rd	Droster Rd	51			@dw
	1517 Droster Rd	Droster Rd	80			
	1601 Droster Rd	Droster Rd	21			pl@1605, 3 stones total
	1605 Droster Rd	Droster Rd	34			pl@1601, 3 stones total
	1605 Droster Rd	Droster Rd	133			n/@1613_5_stones_total
	1609DrosterRd1609DrosterRd	Droster Rd Droster Rd	<u>52</u> . 80			pl@1613, 5 stones total
	1613 Droster Rd	Droster Rd	53			
	1613 Droster Rd	Droster Rd	83			pi@1609, 5 stones total
	1617 Droster Rd	Droster Rd	80			
	1617 Droster Rd	Droster Rd	87			pl@1621, 5 stones total
006	1621 Droster Rd	Droster Rd	44			@dw,pl@1617, 5 stones total
006	1621 Droster Rd	Droster Rd	72			pl@1701, 4 stones total

				Distr	ict 16 Sidev Contract #	-	5
Ward	Addr	ess	Frontage	Remove & Replace Sidewalk (SF)	New Sidewalk (SF)	Bus Pads (SF)	Comments
006	1701 Droster	Rd	Droster Rd	35			pl@1621, 4 stones total
006	1701 Droster	Rd	Droster Rd	80			
006	1705 Droster	Rd	Droster Rd	112			· · · · · · · · · · · · · · · · · · ·
006	1705 Droster	Rd	Droster Rd	14			pl@1709, 5 stones total
006	1709 Droster	Rd	Droster Rd	80			pl@1705, 5 stones total
006	1709 Droster 1713 Droster	Rd Rd	Droster Rd Droster Rd	120 80			
006	1713 Droster	Rd .	Droster Rd	84			pl@1717, 6 stones total, @dw
006	1717 Droster	Rd	Droster Rd	78			pl@1713, 6 stones total, @dw
006	1721 Droster	Rd	Droster Rd	133			
006	1721 Droster	Rd	E Buckeye Rd	53			
006	1721 Droster	Rd	E Buckeye Rd	80			
006	1721 Droster	Rd	E Buckeye Rd	80			·
006	1 Eastridge	<u>Ct</u>	S Thompson Dr	160			
006	1 Eastridge 1 Eastridge	Ct Ct	S Thompson Dr	53 107			pl@2, 5 stones total
006	1 Eastridge 2 Eastridge	 Ct	S Thompson Dr S Thompson Dr	50			
	2 Eastridge	Ct	S Thompson Dr	53			
	105 Edna	Ct	Edna Ct	32			
	106 Edna	Ct	Edna Ct	80			
006	109 Edna	Ct	Edna Ct	27			
	4617 Eldorado	Ln	Eldorado Ln	25			@dw
	4618 Eldorado	Ln	Eldorado Ln	50			
	4702 Eldorado	<u>Ln</u>	Eldorado Ln	55			
	4706 Eldorado 4706 Eldorado	Ln	Eldorado Ln Eldorado Ln	50 25			
	4709 Eldorado	Ln	Eldorado Ln	50		· · ·	@dw
	4713 Eldorado	Ln	Eldorado Ln	150			
	4714 Eldorado	Ln	Eldorado Ln	30			
006	4717 Eldorado	L'n	Eldorado Ln	44			pl@4721, 2 stones total
	4721 Eldorado	Ln	Eldorado Ln	16			
	4725 Eldorado	Ln	Eldorado Ln	25			
	4725 Eldorado	<u>ln</u>	Eldorado Ln	55			
	4801 Eldorado 4802 Eldorado	Ln	Eldorado Ln Eldorado Ln	30 25			pl@4806, 3 stones total
	4802 Eldorado	Ln	Eldorado Ln	50			pl@4802, 3 stones total
	4809 Eldorado	Ln	Eldorado Ln	80			
	4821 Eldorado	Ln	Eldorado Ln	25			
	4833 Eldorado	Ln	Eldorado Ln	50			@dw
006	1001 Ellen	Ave	Cottage Grove Rd	53			city snow route
	1001 Ellen	Ave	Cottage Grove Rd			100	(L1)-S SIDE OF COTTAGE GROVE RD, E OF ELLEN AVE- BUS PAD ONLY
	1013 Ellen	Ave	Ellen Ave	27			·
	1021 Ellen	Ave	Ellen Ave	32			
	1101 Ellen 1101 Ellen	Ave	Ellen Ave Ellen Ave	27			
	1101 Ellen	Ave	Ellen Ave	42			pl@1109, 4 stones total
	1105 Ellen	Ave	Ellen Ave	80			P-C
	1109 Ellen	Ave	Ellen Ave	64			pl@1113, 5 stones total
	1109 Ellen	Ave	Ellen Ave	66			pl@1105, 4 stones total
	1110 Ellen	Ave	Ellen Ave	27		]	
	1113 Ellen	Ave	Ellen Ave	70			pl@1109, 5 stones total
	1113 Ellen	Ave	Ellen Ave	9			pl@1117, 4 stones total
	1117 Ellen	Ave	Ellen Ave	100			pl@1113, 4 stones total
	1117 Ellen 1122 Ellen	Ave Ave	Cornwall Pl Ellen Ave	27 59			
	122 Ellen	Ave	Ellen Ave	27			
	1210 Ellen	Ave	Ellen Ave	53			
	1214 Ellen	Ave	Ellen Ave	80			
	1218 Ellen	Ave	Ellen Ave	27			
	1218 Ellen	Ave	Ellen Ave	107			
	1222 Ellen	Ave	Ellen Ave	53			
	1222 Ellen	Ave	Ellen Ave	53			
	1226 Ellen	Ave Ave	Ellen Ave	27			@dw
	1302 Ellen 1306 Ellen	Ave Ave	Ellen Ave Ellen Ave	80 107	+		and a second s ■ Second s
	1306 Ellen 1310 Ellen	Ave	Ellen Ave	53			
	1402 Ellen	Ave	Ellen Ave	27			
	1402 Ellen	Ave	Painted Post Dr	107			
	1402 Ellen	Ave	Ellen Ave	53			

				Distr	ict 16 Sidev		5
	r		I		Contract #	8074	I
Ward	Addr	255	Frontage	Remove & Replace Sidewalk (SF)	New Sidewalk (SF)	Bus Pads (SF)	Comments
006	1414 Ellen	Ave	Academy Dr	107			
	1421 Ellen	Ave	Ellen Ave	112			
	1422 Ellen	Ave	Ellen Ave	27			
	1422 Ellen	Ave	Ellen Ave	107	ļ		
	1429 Ellen 1430 Ellen	Ave	Ellen Ave	80		····	@dw
	1441 Ellen	Ave Ave	Ellen Ave Ellen Ave	53	<u> </u>		
	1441 Ellen	Ave	Ellen Ave	53			
	1444 Ellen	Ave	Ellen Ave	59			
006	1444 Ellen	Ave	Ellen Ave	27			
	105 Emma	Ct	Emma Ct	80			pl@109, 6 stones total
	106 Emma	Ct	Emma Ct	122			pl@1005, 5 stones total
	109 Emma	Ct	Emma Ct	80	[		pl@105, 6 stones total
	109 Emma 110 Emma	Ct Ct	Emma Ct Emma Ct	53 80			by 112
	113 Emma	Ct	Emma Ct	27			@dw
	113 Emma	Ct	Emma Ct	107			
	113 Emma	Ct	Emma Ct	219			
	114 Emma	Ct	Emma Ct	80			by 116
	114 Emma	Ct	Emma Ct	80			@dw
	114 Emma	Ct	Emma Ct	80			
	117 Emma	Ct Ct	Emma Ct Emma Ct	64			@dw
	117 Emma 117 Emma	Ct	Emma Ct	107			
	117 Emma	Ct	Emma Ct	52			pl@118, 2 stones total
	118 Emma	Ct	Emma Ct	18			pl@117, 2 stones total
	4605 Ferris	Ave	Ferris Ave	25			
006	4606 Ferris	Ave	Ferris Ave	50			
006	4609 Ferris	Ave	Ferris Ave	25			
	4613 Ferris	Ave	Ferris Ave	25			
	4701 Ferris	Ave	Ferris Ave	25			
	4702 Ferris 4705 Ferris	Ave Ave	Ferris Ave Ferris Ave	50 25			
	4705 Ferris	Ave	Ferris Ave	75			
	4801 Ferris	Ave	Ferris Ave	25			· · · · · ·
	4802 Ferris	Ave	Ferris Ave	25			
006	4817 Ferris	Ave	Ferris Ave	30			@dw
	4828 Ferris	Ave	Cottage Grove Rd			100	(K1)-S SIDE OF COTTAGE GROVE RD, E OF FLORA LN-BUS PAD ONLY
	1163 Fleetwood	Ave	Fleetwood Ave	25			
	105 Georgiana	Cir	Georgiana Cir	80			
	105 Georgiana 106 Georgiana	Cir Cir	Georgiana Cir Georgiana Cir	80 107			
	106 Georgiana	Cir	Georgiana Cir	133			
	100 Georgiana	Cir	Georgiana Cir	107			
	109 Georgiana	Cir	Georgiana Cir	80			
	110 Georgiana	Cir	Georgiana Cir	53			
	113 Georgiana	Cir	Georgiana Cir	133			
	1 Grafton	Cir	Grafton Cir	64			
	2 Grafton	Cir	Grafton Cir	13			pl@1, 4 stones total
	2 Grafton 1501 Grafton	Cir Rd	Grafton Cir Grafton Rd	27			pl@1501, 2 stones total
	1501 Grafton 1501 Grafton	Rd Rd	S Thompson Dr	27			
	1501 Grafton	Rd	S Thompson Dr	53			
	1501 Grafton	Rd	S Thompson Dr	53			
	1502 Grafton	Rd	Grafton Rd	27			
	1502 Grafton	Rd	Grafton Rd	27			
	1502 Grafton	Rd	Grafton Rd	27			@dw
	1502 Grafton	Rd	Grafton Rd	56			pl@1506, 4 stones total
	1505 Grafton	Rd	Grafton Rd	43			pl@1501, 2 stones total
	1505 Grafton 1506 Grafton	Rd Rd	Grafton Rd Grafton Rd	<u>11</u> 44			pl@1513, 5 stones total pl@1502, 4 stones total
	1506 Grafton 1513 Grafton	Rd Rd	Grafton Rd	91			אושיבטעג, א זנטוופז נטנמו
	1513 Grafton	Rd	Grafton Rd	123			pl@1505, 5 stones total
	1517 Grafton	Rd	Grafton Rd	53			
	1521 Grafton	Rd	Grafton Rd	80			-
	1525 Grafton	Rd	Grafton Rd	27			
006	1525 0141001						
006 ·	1529 Grafton 1529 Grafton	Rd Rd	Grafton Rd Grafton Rd	213 80			@dw

					Distr	ict 16 Sidew	•	S
Ward		Addr	ess	Frontage	Remove & Replace Sidewalk (SF)	Contract # New Sidewalk (SF)	Bus Pads (SF)	Comments
006	1529	Grafton	Rd	Grafton Rd	160			
006	1602	Grafton	Rd	Grafton Rd	107			
006	1602	Grafton	Rd	Grafton Rd	26			pl@1429(park), 4 stones total
006	1606 1606	Grafton Grafton	Rd	Grafton Rd Grafton Rd	80			@dw pl@1610, 5 stones total
000	1610	Grafton	Rd	Grafton Rd	59			pl@1614, 4 stones total
006	1610	Grafton	Rd	Grafton Rd	133			
006	1610	Grafton	Rd	Grafton Rd	114			@dw, pl@1606, 5 stones total
006	1613	Grafton	Rd	Grafton Rd	160			@dw
006	1614	Grafton	Rd	Grafton Rd	. 54			@dw, pl@1610, 4 stones total
006	1614	Grafton	Rd	Grafton Rd	160			
006	1617 1618	Grafton Grafton	Rd Rd	Grafton Rd Grafton Rd	133		<u> </u>	@dw
006	1622	Grafton	Rd	Grafton Rd	59			
006	1626	Grafton	Rd	Grafton Rd	32			
006	1626	Grafton	Rd	Grafton Rd	27			@dw
006	1626	Grafton	Rd	Grafton Rd	85			
006	1702	Grafton	Rd	Grafton Rd	32			
006	1706	Grafton	Rd	Grafton Rd	40			pl@1710, 2 stones total
		Grafton	Rd	Grafton Rd	53		L	@dw
006	1710 1714	Grafton Grafton	Rd	Grafton Rd Grafton Rd	13		·	pl@1706, 2 stones total
006	1714 1730	Grafton Grafton	Rd Rd	Grafton Rd	59 53			@dw
006	1730	Grafton	Rd	Grafton Rd	32			
006		Grafton	Rd	E Buckeye Rd	69			pl@1501, 20 stones total
		Grafton	Rd	E Buckeye Rd	80			
006	5 Iro	nwood	Cir	Ironwood Cir	50			
	9 Iro		Cir	Ironwood Cir	25			
		Ironwood	Dr	Ironwood Dr	25			
		Ironwood	Dr	Ironwood Dr	25			
	5005 5009	Ironwood Ironwood	Dr Dr	Ironwood Dr Ironwood Dr	100 75			
	5018	Ironwood	Dr	Ironwood Dr	30			@dw
		Ironwood	Dr	Ironwood Dr	27			
006	5022	Ironwood	Dr	Ironwood Dr	35			
		Ironwood	Dr	Ironwood Dr	35			
		Ironwood	Dr	Ironwood Dr	125			
		Ironwood	Dr	Ironwood Dr Ironwood Dr	25			
		Ironwood Ironwood	Dr Dr	lironwood Dr	50 50			
		Ironwood	Dr	Meadowlark Dr	25			
		Ironwood	Dr	Meadowlark Dr	25			
006	5505	Kalas	St	Kalas St	112			
006	5513	Kalas	St	Ammerman Cir	59			
		Kalas	St	Kalas St	28			pl@1 Bea, 6 stones total
		Kalas	St	Kalas St	27			
		Kalas	St St	Kalas St	53			
		Kalas Kalas	St	Kalas St Kalas St	27		-	
		Kalas	· St	Kalas St	59			@dw
		Kalas	St	Kalas St	102			pl@5622, 4 stones total
		Kalas	St	Kalas St	27			
		Kalas	St	Kalas St	27			
		Kalas	St	Kalas St	80			@dw
		Kalas	St	Kalas St	160			
		Kalas	St St	Kalas St	29			pl@5618, 5 stones total
		Kalas Kalas	St	Kalas St Kalas St	107,			
		Kalas	St	Kalas St	133			· · · · · · · · · · · · · · · · · · ·
		Kalas	St	Kalas St	80			
		Kalas	St	Kalas St	53			
006	5626	Kalas	St	Kalas St		24		waterway
		Kalas	St	Kalas St	53			
		Kalas	St	Kalas St	53		·	
		Kalas	St	Kalas St	27			
		Leo	Dr Dr	Leo Dr Leo Dr	25			@dw
		Leo	Dr Dr	Fleetwood Ave	25			
					25			

5. <sup>-</sup> <del></del>	<u></u> £5				Distr	ict 16 Sidew		5
				T	1	Contract #	8074	T
Ward		Address	5	Frontage	Remove & Replace Sidewalk (SF)	New Sidewalk (SF)	Bus Pads (SF)	Comments
006	4802	Leo	Dr	Leo Dr	75			
006	4809	Leo	Dr	Leo Dr	30			@dw
	4813	Leo	Dr	Leo Dr	25			@dw
	1113	Marg	St	Timothy Ave	25	ļ		
	1114	Marg	St	Marg St	25			@dw
	1114	Marg	St	Marg St	50			
	1114	Meadowlark	Dr	Meadowlark Dr	75			
	1205	Meadowlark	Dr	Meadowlark Dr	50			
	1205	Meadowlark	Dr	Meadowlark Dr	25			
	1210 1213	Meadowlark	Dr Dr	Meadowlark Dr	25			
	1213	Meadowlark Meadowlark	Dr	Meadowlark Dr Meadowlark Dr	50			pl@1217, 2 stones total
	1217	Meadowlark	Dr	Meadowlark Dr	22			pl@1213, 2 stones total
	1218	Meadowlark	Dr	Meadowlark Dr	16			pl@1222, 1 stone total
	1221	Meadowlark	Dr	Meadowlark Dr	50			
	1222	Meadowlark	Dr	Meadowlark Dr	5			pl@1226, 3 stones total
	1222	Meadowlark	Dr	Meadowlark Dr	9			pl@1218, 1 stone
	1222	Meadowlark	Dr	Meadowlark Dr	50	[		1 m
	1225	Meadowlark	Dr	Meadowlark Dr	75			
	1226	Meadowlark	Dr	Meadowlark Dr	72			pl@1222, 3 stones total
	1226	Meadowlark	Dr	Meadowlark Dr	55			@dw
006	1229	Meadowlark	Dr	Meadowlark Dr	50			
006	1229	Meadowlark	Dr	Meadowlark Dr	25			
006	1230	Meadowlark	Dr	Meadowlark Dr	75			
006	1234	Meadowlark	Dr	Meadowlark Dr	75			
	1238	Meadowlark	Dr	Meadowlark Dr	50			
	1238	Meadowlark	Dr	Meadowlark Dr	75			
006	1241	Meadowlark	Dr	Meadowlark Dr	125			
	1242	Meadowlark	Dr	Meadowlark Dr	75			
	1242	Meadowlark	Dr	Meadowlark Dr	50			
	1245	Meadowlark	Dr	Meadowlark Dr	50			
006	1249	Meadowlark	Dr	Meadowlark Dr	50 50			· · · · · · · · · · · · · · · · · · ·
	1253	Meadowlark	Dr Dr	Woodvale Dr Meadowlark Dr	25			
	1253 1302	Meadowlark Meadowlark	Dr	Meadowlark Dr	25			
	1314	Meadowlark	Dr	Meadowlark Dr	25		-	Ødw
	1314	Meadowlark	Dr	Timothy Ave	50			(edu)
	4802	Meredithe	Ave	Meredithe Ave	6			pl@4806, 4 stones total
	4806	Meredithe	Ave	Meredithe Ave	101			pl@4802, 4 stones total
	4813	Meredithe	Ave	Meredithe Ave	40			Terrace walk/ramp, no curb cut, no d.w.f.
	1005	Painted Post	Dr	Painted Post Dr	53			
		Painted Post	Dr	Painted Post Dr	27			
		Painted Post	Dr	Painted Post Dr	27			
		Painted Post	Dr	Painted Post Dr	27			
		Painted Post	Dr	Cottage Grove Rd	32			city snow route
006	1014	Painted Post	Dr	Painted Post Dr	27			
006		Painted Post	Dr	Cottage Grove Rd	27			city snow route
		Painted Post	Dr	Painted Post Dr	133			
		Painted Post	Dr	Painted Post Dr	107			
	1021	Painted Post	Dr	Painted Post Dr	133			
		Painted Post	Dr	Painted Post Dr	112			
		Painted Post	Dr	Painted Post Dr		24		waterway
		Painted Post	Dr	Painted Post Dr	107			
		Painted Post	Dr	Painted Post Dr	69			pl@1029, 4 stones total
		Painted Post	Dr	Painted Post Dr	53			@dw
		Painted Post	Dr	Painted Post Dr	133			······································
	1026	Painted Post	Dr	Painted Post Dr	53			n/@1025_4_stance
		Painted Post	Dr	Painted Post Dr	37			pl@1025, 4 stones
		Painted Post	Dr	Painted Post Dr	27 27			
	1037	Painted Post Painted Post	Dr Dr	Painted Post Dr	53			· · · · · · · · · · · · · · · · · · ·
		Painted Post	Dr Dr	Painted Post Dr	27			
		Painted Post	Dr Dr	Painted Post Dr Painted Post Dr	5			pl@1113, 2 stones total
	1113	Painted Post	Dr	Painted Post Dr	54			pl@1113, 2 stones total
		Painted Post	Dr	Painted Post Dr	59			pre 1200, 2 3tonta total
		Painted Post	Dr	Painted Post Dr	53			Path between 1117 &1201 Painted Post
		Painted Post	Dr	Painted Post Dr	160			Path between 1117 & 1201 Painted Post
		Painted Post	Dr	Painted Post Dr	53			Path between 1117 & 1201 Painted Post
006	1201	Painted Post	Dr	Painted Post Dr	16		l	pl@1205, 2 stones total

	District 16 Sidewalk Repairs Contract #8074							
Ward	Address	Frontage	Remove & Replace Sidewalk (SF)	New Sidewalk (SF)	Bus Pads (SF)	Comments		
006	1202 Painted Post Dr	Painted Post Dr	80			across from 1117		
006	1202 Painted Post Dr	Painted Post Dr	80	·		@dw, 7"		
006	1205 Painted Post Dr	Painted Post Dr	43			pl@1201, 2 stones total		
006	1205 Painted Post Dr 1209 Painted Post Dr	Painted Post Dr Painted Post Dr	53			@dw		
006	1209 Painted Post Dr	Painted Post Dr	53					
006	1210 Painted Post Dr	Painted Post Dr	80		· ·			
006	1213 Painted Post Dr	Painted Post Dr	27					
006	1213 Painted Post Dr	Painted Post Dr	27			@dw		
006	1213 Painted Post Dr	Painted Post Dr	32					
006	1218 Painted Post Dr	Painted Post Dr	53					
006	1221 Painted Post Dr	Painted Post Dr	27			pl@1225, 2 stones total		
006 006	1221 Painted Post Dr 1222 Painted Post Dr	Painted Post Dr	133 47			n/@1226_2_stones_total		
006	1222         Painted Post         Dr           1222         Painted Post         Dr	Painted Post Dr Painted Post Dr	53			pl@1226, 3 stones total		
006	1225 Painted Post Dr	Painted Post Dr	27			pi@1221, 2 stones total		
006	1226 Painted Post Dr	Painted Post Dr	47			pl@1222, 3 stones total		
006	1226 Painted Post Dr	Painted Post Dr	133			@dw		
006	1309 Painted Post Dr	Amsterdam Ave	80			· · · · · · · · · · · · · · · · · · ·		
006	1309 Painted Post Dr	Painted Post Dr	133			SIDEWALK TO LOWER RAMP		
006	1309 Painted Post Dr	Amsterdam Ave	80					
006	1309 Painted Post Dr	Painted Post Dr	27		·			
006	1309 Painted Post Dr 1309 Painted Post Dr	Amsterdam Ave Amsterdam Ave	80 53					
006	1309 Painted Post Dr	Painted Post Dr		24	<u>`</u>	waterway		
	1309 Painted Post Dr	Painted Post Dr	133					
	1309 Painted Post Dr	Painted Post Dr	64					
006	1309 Painted Post Dr	Painted Post Dr	59					
	1309 Painted Post Dr	Painted Post Dr	144			+24' curb		
	1309 Painted Post Dr	Painted Post Dr	219					
	5202 Painted Post Dr	Amsterdam Ave	133					
	5202 Painted Post Dr 5202 Painted Post Dr	Painted Post Dr	144 133			+30' CURB, Lowering ramp SIDEWALK TO LOWER RAMP		
	5202         Painted Post         Dr           5310         Painted Post         Dr	Painted Post Dr Painted Post Dr	27			SIDEWALK TO LOWER RAINIP		
	5310 Painted Post Dr	Painted Post Dr	27			@dw		
	5402 Painted Post Dr	Painted Post Dr	85					
006	5413 Painted Post Dr	Painted Post Dr	53					
006	5413 Painted Post Dr	Painted Post Dr	27					
	5418 Painted Post Dr	Painted Post Dr	80					
	5421 Painted Post Dr	Painted Post Dr	32					
	<u>1 Stacy Ln ~</u> 1 Stacy Ln	Stacy Ln	53		100			
		Cottage Grove Rd	27		100	(K2) S SIDE OF COTTAGE GROVE RD, E OF STACY LN-BUS PAD ONLY		
	14 Stacy Ln 14 Stacy Ln	Stacy Ln Stacy Ln	64			+ 15' curb		
	17 Stacy Ln	Stacy Ln	64			+12' curb		
	17 Stacy Ln	Stacy Ln	75					
	6 Stacy Ln	Stacy Ln	32					
	6 Stacy Ln	Stacy Ln	27			· · · · · · · · · · · · · · · · · · ·		
	9 Stacy Ln	Stacy Ln	53					
	9 Stacy Ln	Stacy Ln	80					
	4610 Starker Ave 4622 Starker Ave	Starker Ave	30					
	4622 Starker Ave 4718 Starker Ave	Starker Ave Starker Ave	25 50					
	4718 Starker Ave	Starker Ave	30			@dw		
	4802 Starker Ave	Starker Ave	100			•••··		
	4802 Starker Ave	Angel Crest Way	25	· ·		@dw		
006	4810 Starker Ave	Starker Ave	25					
	4814 Starker Ave	Starker Ave	25					
	4818 Starker Ave	Starker Ave	50					
	4822 Starker Ave	Starker Ave	25					
	4826 Starker Ave	Starker Ave	25 25					
	4826 Starker Ave 4826 Starker Ave	Starker Ave Starker Ave	25		h	@dw		
	4918 Starker Ave	Starker Ave	50					
	4918 Starker Ave	Starker Ave	25			@dw		
	5402 Starker Ave	Ellen Ave	53	f	f	<u></u>		
	4721 Steinhauer Trl	Steinhauer Trl	25			@dw		
	4722 Steinhauer Trl	Steinhauer Trl	50					
006	4725 Steinhauer Trl	Steinhauer Trl	25			· ·		

- :	````			Distr	ict 16 Sidew	alk Repairs	· · · · · · · · · · · · · · · · · · ·
	T		T	· · · · · · · · · · · · · · · · · · ·	Contract #	8074	
Ward	Address		Frontage	Remove & Replace Sidewalk (SF)	New Sidewalk (SF)	Bus Pads (SF)	Comments
006	4725 Steinhauer	Trl	Steinhauer Trl	25	(01)		
006	4801 Steinhauer	Trl	Steinhauer Trl	25			
006	4805 Steinhauer	Trl	Steinhauer Trl	75			
006	4810 Steinhauer 4821 Steinhauer	Trl Trl	Steinhauer Trl	25			@dw
008	4821 Steinhauer	Trl	Timothy Ave Steinhauer Trl	75	· · · · ·		
006	1001 S Thompson	Dr	S Thompson Dr	64			
006	1001 S Thompson	Dr	S Thompson Dr	100			Median ramps
006	1001 S Thompson	Dr	S Thompson Dr	64			
006	1001 S Thompson	Dr	S Thompson Dr	53			@dw
006	1001 S Thompson 1002 S Thompson	Dr Dr	S Thompson Dr Cottage Grove Rd	27		300	(L2)-S SIDE OF COTTAGE GROVE RD, E OF S THOMPSON DR-SIDEWALK, BUS PAD city snow route
				2/			(L3)-W SIDE OF S THOMPSON DR, S OF COTTAGE GROVE RD-SIDEWALK, BUS
006 .	1002 S Thompson 1005 S Thompson	Dr Dr	S Thompson Dr Emma Ct	13		300	PAD pl@106, 5 stones total
	1005 S Thompson	Dr	Emma Ct	133			
	1005 S Thompson	Dr	Emma Ct	107			
	1005 S Thompson	Dr	S Thompson Dr	53			@dw
	1009 S Thompson	Dr	S Thompson Dr	53			
	1013 S Thompson 1013 S Thompson	Dr Dr	S Thompson Dr S Thompson Dr	<u>112</u> 112			
	1013 S Thompson	Dr	S Thompson Dr			100	(L4)-E SIDE OF S THOMPSON DR, N OF DROSTER RD-BUS PAD ONLY
	1101 S Thompson	Dr	S Thompson Dr	53			
	1101 S Thompson	Dr	S Thompson Dr	27			
	1109 S Thompson	Dr	Georgiana Cir	53			
	1109 S Thompson 1113 S Thompson	Dr Dr	Georgiana Cir Georgiana Cir	133 107			
	1113 S Thompson	Dr	S Thompson Dr	53			
	1117 S Thompson	Dr	S Thompson Dr	107			
	1118 S Thompson	Dr	S Thompson Dr	192			
	1118 S Thompson	Dr	S Thompson Dr	83	· · · ·		pl@1112, 7 stones total
	1122 S Thompson 1122 S Thompson	Dr Dr	S Thompson Dr S Thompson Dr	160 101			pl@1118, 7 stones total
	1201 S Thompson	Dr	S Thompson Dr	27			
006	1201 S Thompson	Dr	Edna Ct	32			
	1201 S Thompson	Dr	S Thompson Dr	80			
	1202 S Thompson 1205 S Thompson	Dr Dr	S Thompson Dr S Thompson Dr	27 139			
006	1209 S Thompson	Dr	S Thompson Dr	107		·	
	1210 S Thompson	Dr	S Thompson Dr	27			
	1213 S Thompson	Dr	S Thompson Dr	60			pl@1217, 3 stones total
	1214 S Thompson	Dr	S Thompson Dr	27			
	1214 S Thompson 1214 S Thompson	Dr Dr	S Thompson Dr S Thompson Dr	29 64			pl@1218, 3 stones total @dw
	1217 S Thompson	Dr	S Thompson Dr	107			
	1217 S Thompson	Dr	S Thompson Dr	25			pl@1213, 3 stones total
	1218 S Thompson	Dr	S Thompson Dr	. 59			pl@1214, 3 stones total
	1222 S Thompson	Dr	S Thompson Dr	27			
	1229 S Thompson 1230 S Thompson	Dr Dr	S Thompson Dr S Thompson Dr	53 28			
	1302 S Thompson	Dr	S Thompson Dr	28			pl@1230, 2 stones total
	1302 S Thompson	Dr	S Thompson Dr	80			
	1305 S Thompson	Dr	S Thompson Dr	107			
	1306 S Thompson	Dr	S Thompson Dr	53			
	1306 S Thompson 1310 S Thompson	Dr Dr	S Thompson Dr S Thompson Dr	80 53			
	1310 S Thompson	Dr	S Thompson Dr	38			pl@1314, 4 stones total
	1313 S Thompson	Dr	S Thompson Dr	160			pl@1317, 10 stones total
	1314 S Thompson	Dr	S Thompson Dr	69			pl@1310, 4 stones total
	1317 S Thompson	Dr	S Thompson Dr	117			pl@1313, 10 stones total
	1318 S Thompson	Dr Dr	S Thompson Dr	107 160			·
	1322 S Thompson 1326 S Thompson	Dr Dr	S Thompson Dr S Thompson Dr	53			
	1326 S Thompson	Dr	S Thompson Dr	107			
	1330 S Thompson	Dr	S Thompson Dr	98			pl@1334, 5 stones total
	1333 S Thompson	Dr	S Thompson Dr	160			
	1334 S Thompson	Dr	S Thompson Dr	36			pl@1330, 5 stones total
006	1337 S Thompson	Dr	S Thompson Dr	133			SIDEWALK TO LOWER RAMP, RUN OF 7 STONES

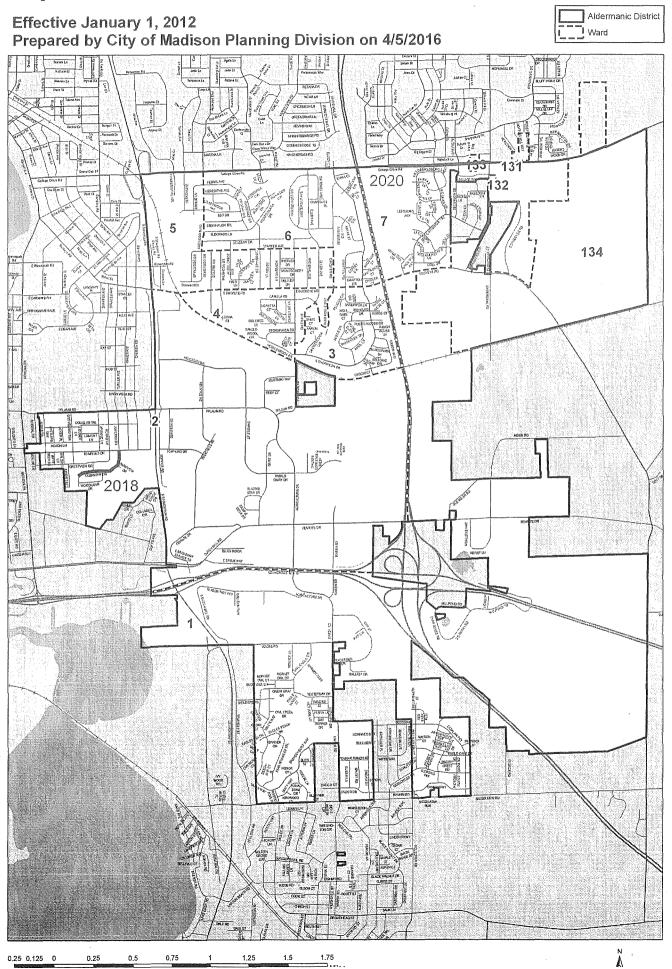
				Remove &	Contract #	Bus Pads	
Ward	Addre	55	Frontage	Replace Sidewalk (SF)	Sidewalk (SF)	(SF)	Comments
006	1337 S Thompson	Dr	S Thompson Dr	64			LOWERING RAMP
006	1337 S Thompson	Dr	S Thompson Dr	53			PART OF RUN OF 7 STONES
006	1401 S Thompson	Dr	S Thompson Dr	107		[	
006	1402 S Thompson	Dr	S Thompson Dr	80			
	1402 S Thompson	Dr	Kalas St	53			
006	1405 S Thompson	Dr	S Thompson Dr	160			
	1406 S Thompson	Dr Dr	S Thompson Dr	80			
	1409 S Thompson 1502 S Thompson	Dr Dr	S Thompson Dr S Thompson Dr	133			· · · · · · · · · · · · · · · · · · ·
	1505 S Thompson	Dr	S Thompson Dr	27			
	1509 S Thompson	Dr	S Thompson Dr	27	· · · · · ·	100	(M1)- E SIDE OF S THOMPSON DR, N OF GRAFTON RD-BUS PAD ONLY
	1610 S Thompson	Dr	S Thompson Dr	80		100	@dw
	1614 S Thompson	Dr	S Thompson Dr	32			
	1626 S Thompson	Dr	S Thompson Dr	80			+3 stones To lower ramp
	1626 S Thompson	Dr	S Thompson Dr	64			+ 3 stones to lower ramp
006	1702 S Thompson	Dr	S Thompson Dr	53			pl@1706, 4 stones total
006	1702 S Thompson	Dr	S Thompson Dr	80		~	
006	1706 S Thompson	Dr	S Thompson Dr	107			
006	1706 S Thompson	Dr	S Thompson Dr	53			pl@1702, 4 stones total
	1710 S Thompson	Dr	S Thompson Dr	107			
	1710 S Thompson	Dr	S Thompson Dr	43			pl@1714, 5 stones total
	1714 S Thompson	Dr	S Thompson Dr	53			· · · · · · · · · · · · · · · · · · ·
	1714 S Thompson	Dr	S Thompson Dr	96			pl@1710, 5 stones total
	1718 S Thompson	Dr	S Thompson Dr	133			@dw
	1718 S Thompson	Dr	S Thompson Dr	16			pl@1722, 2 stones total
	1722 S Thompson	Dr	S Thompson Dr	43			pl@1718, 2 stones total
	1722 S Thompson 1726 S Thompson	Dr Dr	S Thompson Dr	<u> </u>			@dw
	1102 Timothy	Ave	E Buckeye Rd Timothy Ave	25			@dw
	1125 Timothy	Ave	Timothy Ave	75			euw
	1125 Timothy	Ave	Timothy Ave	25			
	1126 Timothy	Ave	Timothy Ave	25			
	1201 Timothy	Ave	Timothy Ave	55			
	1205 Timothy	Ave	Timothy Ave	24		(	pl@1209, @dw, 2 stones total
006	1209 Timothy	Ave	Timothy Ave	25			pl@1205, 2 stones total
006	1213 Timothy	Ave	Timothy Ave	50			
006	1301 Timothy	Ave	Timothy Ave	25			
	1313 Timothy	Ave	Timothy Ave	50			
	1422 Vondron	Rd	Vondron Rd	53			
	1422 Vondron	Rd	Vondron Rd	133			· · · · · · · · · · · · · · · · · · ·
	1435 Vondron	Rd	Vondron Rd	53			
	1 Woodvale	Cir	Woodvale Cir	50			
	21 Woodvale	Cir	Woodvale Cir	50			
	1109 Woodvale 1113 Woodvale	Dr	Woodvale Dr	75 50	<u> </u>		
	1113 Woodvale	Dr Dr	Woodvale Dr Woodvale Dr	25			
	1126 Woodvale	Dr	Woodvale Dr	25			@dw
	1120 Woodvale	Dr	Woodvale Dr	55			ς uπ
	1130 Woodvale	Dr	Woodvale Dr	25			@dw
	1206 Woodvale	Dr	Woodvale Dr	25			Gun
	1222 Woodvale	Dr	Woodvale Dr	25			@dw
	1313 Woodvale	Dr	Woodvale Dr	6			ol@1317, 2 stones total
	1317 Woodvale	Dr	Woodvale Dr	45			pl@1313, 2 stones total
	1321 Woodvale	Dr	Woodvale Dr	23			bl@1325, 1 stone total
	1325 Woodvale	Dr	Woodvale Dr	3			pl@1321, 1 stone total
	1326 Woodvale	Dr	Woodvale Dr	55			@dw
006 2	1326 Woodvale	Dr	Woodvale Dr	21			ol@1330, 3 stones total
006 1	1330 Woodvale	Dr	Woodvale Dr	56		ļ	ol@1326, 3 stones
006 1	1401 Woodvale	Dr	Woodvale Dr	25			· · · · · · · · · · · · · · · · · · ·
006 1	1401 Woodvale	Dr	Academy Dr	27			
	1406 Woodvale	Dr	Woodvale Dr	50			
	1414 Woodvale	Dr	Starker Ave	55			
	1414 Woodvale	Dr	Starker Ave	55			
	1414 Woodvale	Dr	Starker Ave	50		··· · · · · · · · · · · · · · · · · ·	
	L202 Alexandria	Ln	Fairfax Ln	27			
	205 Alexandria	Ln	Alexandria Ln	53			·
07 1	1209 Alexandria	<u> </u>	Alexandria Ln	53 80			
07 5	6802 E Buckeye	Rd	E Buckeye Rd				t Buckeye bridge deck

				Distr	ict 16 Sidew		3
	r		1		Contract #	8074	
Ward		Address	Frontage	Remove & Replace Sidewalk (SF)	New Sidewalk (SF)	Bus Pads (SF)	Comments
007	6049	Cottontail Trl	Cottontail Trl	27			by 6035
007	6049	Cottontail Trl	Cottontail Trl	80			@dw by 6025, 7"
007	6049	Cottontail Trl .	Dell Dr	100			
007	6049	Cottontail Trl	Cottontail Trl	27			by 6047-6025
007	6049	Cottontail Trl	Cottontail Trl	64			by 1502
007	6050	Cottontail Trl	Cottontail Tri	107	24		
007	6102 6117	Cottontail Trl Cottontail Trl	Lynchburg Trl Cottontail Trl	64	24		+12' curb
		Cottontail Trl	Cottontail Trl	64			Park
007		Culpepper Ln	Langley Ln	27			
007	6128	Culpepper Ln	Culpepper Ln	32			
	6130	Culpepper Ln	Culpepper Ln	27			
007	6001	Dell Dr	Dell Dr	50			6019/6023 frontage. Bay Hill Condos.
007	6001	Dell Dr	Cottontail Trl	175			Bay Hill Condos.
	6025	Dell Dr	Dell Dr	50			6031 frontage. Richmond Heights Condos.
	6143	Dell Dr	Culpepper	53			by 6175
_	6160 6160	Dell Dr Dell Dr	Dell Dr Dell Dr	32	24		waterway @dw 7"
	6160 6160	Dell Dr	Culpepper Ln	64			
	6160	Dell Dr	Dell Dr	27			@dw, 7"
		Dell Dr	Dell Dr	53			
		Dell Dr	Dell Dr	27			
007	6201	Dell Dr	Dell Dr	27			
007	6022	Fairfax Ln	Fairfax Ln		24		waterway
		Fairfax Ln	Fairfax Ln	107			@dw
		Fairfax Ln	Fairfax Ln	53			
	6114	Fairfax Ln	Fairfax Ln Fairfax Ln	169	24		waterway
	6114 6114	<u>Fairfax Ln</u> Fairfax Ln	Fairfax Ln	16	24		pl@6118, 4 stones
	6114	Fairfax Ln	Fairfax Ln	133			
	6117	Fairfax Ln	Fairfax Ln	125			
	6118	Fairfax Ln	Fairfax Ln	96			pl@6114, 4 stones
007	6118	Fairfax Ln	Fairfax Ln	107			@dw
	6118	Fairfax Ln	Fairfax Ln	107			
	6121	Fairfax Ln	Fairfax Ln	50			
	6101	Fredericksburg Ln	Fredericksburg Ln	80			
	6102 6126	Fredericksburg Ln Fredericksburg Ln	Fredericksburg Ln Fredericksburg Ln	59	24		waterway
		Fredericksburg Ln	Fredericksburg Ln	75			waterway
		Fredericksburg Ln	Fredericksburg Ln	27			l@dw
		Fredericksburg Ln	Fredericksburg Ln	107			· · · · · · · · · · · · · · · · · · ·
		Fredericksburg Ln	Fredericksburg Ln	101			pl@6213, 4 stones total
007	6209	Fredericksburg Ln	Fredericksburg Ln	64			
007		Fredericksburg Ln	Fredericksburg Ln	107			
		Fredericksburg Ln	Fredericksburg Ln	16			pl@6209, 4 stones total
		Fredericksburg Ln	Fredericksburg Ln	175			n/@6219_4_stopps
		Fredericksburg Ln Fredericksburg Ln	Fredericksburg Ln Fredericksburg Ln	53 53			pl@6218, 4 stones pl@6214, 4 stones
		Fredericksburg Ln	Fredericksburg Ln	100			
		Fredericksburg Ln	Fredericksburg Ln	133		·····	
		Fredericksburg Ln	Fredericksburg Ln	80			
		Fredericksburg Ln	Fredericksburg Ln	133		·····	pl@6230, 7 stones
007	6230	Fredericksburg Ln	Fredericksburg Ln	53			pl@6226, 7 stones total
		Fredericksburg Ln	Fredericksburg Ln	105			
		ngs Mill Cir	Kings Mill Cir	53			7" @dw
		Kings Mill Way	Cottontail Trl	53			
		Kings Mill Way	Kings Mill Cir	27 160			
		Kings Mill Way Kings Mill Way	Kings Mill Cir Kings Mill Cir	160			
		Kings Mill Way	Kings Mill Cir	107	24		waterway
		Kings Mill Way	Kings Mill Way	169			······································
		Kings Mill Way	Kings Mill Cir	160			
		Kings Mill Way	Kings Mill Cir	133			
		Kings Mill Way	Kings Mill Way	80			
		Kings Mill Way	Kings Mill Cir		24		waterway
		Kings Mill Way	Kings Mill Way	75			
	1629	Kings Mill Way	Kings Mill Way	175			RHT Condos.
		Kings Mill Way	Kings Mill Way	25			Possible SAS adjust BHT Condos
007	те7а	Kings Mill Way	Kings Mill Way	150			Possible SAS adjust. RHT Condos.

					Distr	District 16 Sidewalk Repairs Contract #8074					
Ward	ard Address		Frontage	Remove & Replace Sidewalk (SF)	New Sidewalk (SF)	Bus Pads (SF)	Comments				
007	1629	Kings Mill	Way	Kings Mill Way	185						
007	1629	Kings Mill	Way	Cottontail Trl	144			+12 curb			
007	1629	Kings Mill	Way	Cottontail Trl	100						
007	1629	Kings Mill	Way	Kings Mill Way	150			At commercial driveway. 1' x 30' asphalt repair. RHT Condos.			
007	1629	Kings Mill	Way	Kings Mill Way	110	[		RHT Condos.			
007	1634	Kings Mill	Way	Buckeye rd	64	<u>_</u>					
007	1501	Langley	Ln	Cottontail Trl	144			+5' curb			
007	1501 1501	Langley	Ln Ln	Langley Ln	53	24					
007	1401	Langley Lynchburg		Langley Ln Lynchburg Trl	16			waterway PL@1405, 3 STONES TOTAL			
007	1401	Lynchburg	Trl	Lynchburg Trl	69			PL@1403, 3 STONES 101AL			
007	1406	Lynchburg	Trl	Lynchburg Trl	27			@dw			
007	1406	Lynchburg	Trl	Lynchburg Tri	27		· · · · · ·				
007	1501	Lynchburg	Trl	Lynchburg Trl		24		waterway			
007	1514	Lynchburg	Tri	Lynchburg Trl	80						
007	1522	Lynchburg	Trl	Culpepper Ln	144						
007	1522	Lynchburg	Trl	Culpepper Ln	107						
007	1305	Manassas	Trl	Manassas Trl	120						
007	1309	Manassas	Trl	Manassas Trl	27						
007	1310	Manassas	Trl	Manassas Trl	93			PL@1314, 4 STONES TOTAL			
007	1310	Manassas	Trl	Manassas Tri	53						
007		Manassas	Trl	Manassas Trl	27			· · · · · · · · · · · · · · · · · · ·			
	1314	Manassas	Trl	Manassas Trl	16			PL@1310, 4 STONES			
		Manassas	Trl	Manassas Trl	107						
	1321	Manassas	Trl	Manassas Tri	64						
	1322	Manassas	Tri	Manassas Trl	2			Corner of ramp			
		Manassas	Trl	Manassas Tri	107						
	6301 6301	Maywick Maywick	Dr Dr	Maywick Dr Maywick Dr	30			At driveway of 6333/6335 frontage. Maywick Estates Condos.			
	6326	Maywick	Dr	Maywick Dr	25			At driveway of 6303/6301 frontage. Maywick Estates Condos.			
		Maywick	Dr	Maywick Dr	100			At commercial driveway.			
		Maywick	Dr	Maywick Dr	25			At driveway.			
	6418	Maywick	Dr	Maywick Dr	1	21		Waterway near corner of Maywick and Sprecher.			
		Maywick	Dr	S Sprecher Rd	25			Possible SAS adjust. Maywick Estates Townhomes Condos.			
007	1105	McLean	Dr	McLean Dr	53						
007	1105	McLean	Dr	McLean Dr	100			bottom of ramp			
007	1105	McLean	Dr	McLean Dr	107			@dw			
007	1118	McLean	Dr	McLean Dr	27						
		McLean	Dr	Fairfax Ln	27						
		McLean	Dr	Fairfax Ln	-	24		waterway			
		McLean	Dr	McLean Dr	100			bottom half ramp			
		McLean	Dr	McLean Dr		24		waterway			
		McLean	Dr	McLean Dr	27						
		McLean	Dr	Fairfax Ln	80						
		McLean McLean	Dr	Fairfax Ln	274	·		corror of romp			
			Dr Dr	Fairfax Ln	53			corner of ramp			
		McLean McLean	Dr	McLean Dr McLean Dr	133						
		McLean	Dr	McLean Dr	53						
		Severson	Dr	Maywick Dr	33			by 1017/1019			
		Severson	Dr	Severson Dr	32		'				
		Severson	Dr	Severson Dr	27			@dw, by1009/1011			
		Severson	Dr	Severson Dr	27			by 1017/1019			
		Severson	Dr	Maywick Dr	80			by 1017/1019			
		Severson	Dr	Severson Dr	53			by 1009/1011			
		Vienna	Ln	Vienna Ln	80						
		Vienna	Ln	Vienna Ln	107						
007	1317	Vienna	Ln	Vienna Ln	80						
007	1326	Vienna	Ln	Vienna Ln	80						

FUTURE CONSTRUCTION

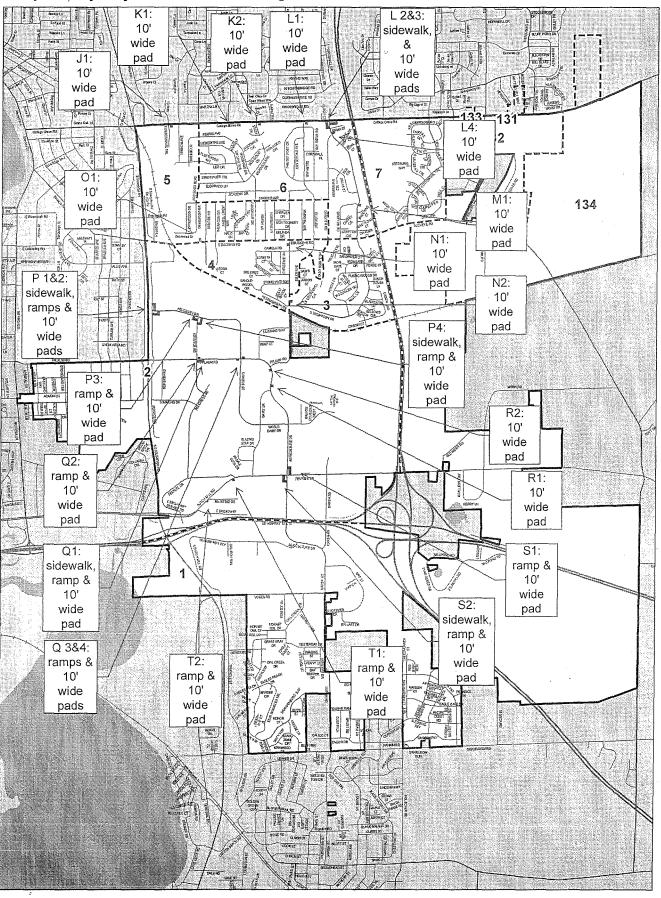
# **City of Madison Aldermanic District 16 and Wards**



# **City of Madison Aldermanic District 16 and Wards**

## Effective January 1, 2012 Prepared by City of Madison Planning Division on 4/5/2016

Aldermanic District



Å

MAP	BLOCK	LOCATION	COMMENTS	DIS
J1	4407 Cottage Grove Rd	S side of Cottage Grove Rd, E of Lumbermans Tr	Bus pad only	16
K1	4828 Ferris Av	S side of Cottage Grove Rd, E of Flora Ln	Bus pad only	16
K2	1 Stacy Ln	S side of Cottage Grove Rd, E of Stacy Ln	Bus pad only	16
L1	1001 Ellen Av	S side of Cottage Grove Rd, E of Ellen Av	Bus pad only	16
L2	1003 S Thompson Dr	S side of Cottage Grove Rd, E of S Thompson Dr	Walkway + bus pad	16
L3	1002 S Thompson Dr	W side of S Thompson Dr, S of Cottage Grove Rd	Walkway + bus pad	16
L4	1013 S Thompson Dr	E side of S Thompson Dr, N of Droster Rd	Bus pad only	16
M1	1509 S Thompson Dr	E side of S Thompson Dr, N of Grafton Rd	Bus pad only	16
N1	5109 E Buckeye Rd	W side of Vondron Rd, S of E Buckeye Rd	Bus pad only	16
N2	2296 S Thompson Dr	E side of Vondron Rd, N of S Thompson Dr	Bus pad only	16
01	1718 Dondee Rd	N side of E Buckeye Rd, W of Dondee Rd	Bus pad only	16
P1	2117 S Stoughton Ft E	E side of S Stoughton Ft E, N of Helgesen Dr	Ramp, walk + bus pad	16
P2	2201 S Stoughton Ft E	S side of Helgesen Rd, E of S Stoughton Ft E	Ramp, walk + bus pad	16
P3	2202 Advance Dr	S side of Helgesen Rd, W of Advance Dr	Ramp + bus pad	16
P4	2201 Advance Dr	E side of Advance Dr, S of Helgesen Rd	Ramp, walk + bus pad	16
Q1	2501 Advance Rd	S side of Pflaum Rd, E of Advance Rd	Ramp, walk + bus pad	16
Q2	4702 Pflaum Rd	N side of Pflaum Rd, E of Advance Rd	Ramp + bus pad	16
Q3	4811 Pflaum Rd	S side of Pflaum Rd, W of Daniels Rd	Ramp + bus pad	16
Q4	4902 Pflaum Rd	N side of Pflaum Rd, E of Daniels Rd	Ramp + bus pad	16
R1	2601 Agriculture Dr	E side of Agriculture Dr, N of Dairy Dr	Bus pad only	16
R2	2530 Agriculture Dr	W side of Agriculture Dr, S of Pflaum Rd	Bus pad only	16
S1	5202 Femrite Dr	E side of Agriculture Dr, N of Femrite Dr	Walkway + bus pad	16
S2	3322 Agriculture Dr	W side of Agriculture Dr, S of Femrite Dr	Ramp, walk + bus pad	16
T1	4901 Dutch Mill Rd	S side of Dutch Mill Rd, W of Femrite Dr	Ramp + bus pad	16
T2	4621 Dutch Mill Rd	S side of Dutch Mill Rd, W of Ellestad Dr	Ramp + bus pad	. 16

#### SECTION E: BIDDERS ACKNOWLEDGEMENT

## CONTRACT TITLE ANNUAL CONSTRUCTION AND RECONSTRUCTION OF CONCRETE SIDEWALK-DISTRICT 16

## CONTRACT NO. 8074

Bidder must state a Unit Price and Total Bid for each item. The Total Bid for each item must be the product of quantity, by Unit Price. The Grand Total must be the sum of the Total Bids for the various items. In case of multiplication errors or addition errors, the Grand Total with corrected multiplication and/or addition shall determine the Grand Total bid for each contract. The Unit Price and Total Bid must be entered numerically in the spaces provided. All words and numbers shall be written in ink.

1. The undersigned having familiarized himself/herself with the Contract documents, including Advertisement for Bids, Instructions to Bidders, Form of Proposal, City of Madison Standard Specifications for Public Works Construction - 2018 Edition thereto, Form of Agreement, Form of Bond, and Addenda issued and attached to the plans and specifications on file in the office of the City Engineer, hereby proposes to provide and furnish all the labor, materials, tools, and expendable equipment necessary to perform and complete in a workmanlike manner the specified construction on this project for the City of Madison; all in accordance with the plans and specifications as prepared by the City Engineer, including Addenda to the Contract Nos.

through \_\_\_\_\_ issued thereto, at the prices for said work as contained in this proposal. (Electronic bids submittals shall acknowledge addendum under Section E and shall not acknowledge here)

- 2. If awarded the Contract, we will initiate action within seven (7) days after notification or in accordance with the date specified in the contract to begin work and will proceed with diligence to bring the project to full completion within the number of work days allowed in the Contract or by the calendar date stated in the Contract.
- 3. The undersigned Bidder or Contractor certifies that he/she is not a party to any contract, combination in form of trust or otherwise, or conspiracy in restraint of trade or commerce or any other violation of the anti-trust laws of the State of Wisconsin or of the United States, with respect to this bid or contract or otherwise.
- 4. I hereby certify that I have met the Bid Bond Requirements as specified in Section 102.5. (IF BID BOND IS USED, IT SHALL BE SUBMITTED ON THE FORMS PROVIDED BY THE CITY. FAILURE TO DO SO MAY RESULT IN REJECTION OF THE BID).
- 5. I hereby certify that all statements herein are made on behalf of **Raymond P. Cattell Inc.** (name of corporation, partnership, or person submitting bid) a corporation organized and existing the laws of the State under of Wisconsin а partnership consisting of individual an trading as ; of the City of Madison State of Wisconsin; that I have examined and carefully prepared this Proposal, from the plans and specifications and have checked the same in detail before submitting this Proposal; that I have fully authority to make such statements and submit this Proposal in (its, their) behalf; and that the said statements are true and correct. SIGNATURE

Treasure TITLE, IF ANY Sworn and subscribed to before me this  $15^{-14}$ day of Mar ٢ſ (Notary Public or other officer authorized to administer oaths) My Commission Expires 3 11 2022

Bidders shall not add any conditions or qualifying statements to this Proposal.

Contract 8074 - Raymond P Cattell, Inc.

Section F: Best Value Contracting (BVC)

This section is a required document for the bid to be considered complete. There are two methods for completing the Best Value Contracting (BVC) form. Method one: The form can be filled out online and submitted to this site to be included with your electronic bid. Method two: The form can be downloaded from the site and submitted by hand to the City of Madison.

Method of Submittal for BVC (click in box below to choose) \*

I will submit Bid Express fillable online form (BVC).

## **Best Value Contracting**

1. The Contractor shall indicate the non-apprenticeable trades used on this contract.

2. Madison General Ordinance (M.G.O.), 33.07(7), does provide for some exemptions from the active apprentice requirement. Apprenticeable trades are those trades considered apprenticeable by the State of Wisconsin. Please check applicable box if you are seeking an exemption.

Contractor has a total skilled workforce of four or less individuals in all apprenticeable trades combined.

No available trade training program; The Contractor has been rejected by the only available trade training program, or there is no trade training program within 90 miles.

Contractor is not using an apprentice due to having a journey worker on layoff status, provided the journey worker was employed by the contractor in the past six months.

First time contractor on City of Madison Public Works contract requests a onetime exemption but intends to comply on all future contracts and is taking steps typical of a "good faith" effort.

Contractor has been in business less than one year.

Contractor doesn't have enough journeyman trade workers to qualify for a trade training program in that respective trade.

An exemption is granted in accordance with a time period of a "Documented Depression" as defined by the State of Wisconsin.

3. The Contractor shall indicate on the following section which apprenticeable trades are to be used on this contract. Compliance with active apprenticeship, to the extent required by M.G.O. 33.07(7), shall be satisfied by documentation from an applicable trade training body; an apprenticeship contract with the Wisconsin Department of Workforce Development or a similar agency in another state; or the U.S Department of Labor. This documentation is required prior to the Contractor beginning work on the project site.

The Contractor has reviewed the list and shall not use any apprenticeable trades on this project.

LIST APPRENTICABLE TRADES (check all that apply to your work to be performed on this contract)

- BRICKLAYER
- CEMENT MASON / CONCRETE FINISHER
- CEMENT MASON (HEAVY HIGHWAY)
- CONSTRUCTION CRAFT LABORER
- □ DATA COMMUNICATION INSTALLER

ENVIRONMENTAL SYSTEMS TECHNICIAN / HVAC SERVICE TECH/HVAC INSTALL / SERVICE

- □ GLAZIER
- HEAVY EQUIPMENT OPERATOR / OPERATING ENGINEER
- □ INSULATION WORKER (HEAT and FROST)
- □ IRON WORKER (ASSEMBLER, METAL BLDGS)
- PAINTER and DECORATOR
- PLASTERER
- PLUMBER
- ROOFER and WATER PROOFER
- SHEET METAL WORKER
- □ STEAMFITTER
- □ STEAMFITTER (REFRIGERATION)
- STEAMFITTER (SERVICE)
- TAPER and FINISHER
- TELECOMMUNICATIONS (VOICE, DATA and VIDEO) INSTALLER-TECHNICIAN
- TILE SETTER

## CONTRACT NO. 8074

## **Small Business Enterprise Compliance Report**

This information may be submitted electronically through Bid Express or submitted with bid in sealed envelope.

## **Cover Sheet**

#### Prime Bidder Information

Company:	Raymond P. Cattell Inc.
Address:	2401 Vondron Rd., Madison, WI 53718
Telephone Number:	(608)-222-3180
Fax Number:	(608)-222-2753
Contact Person/Title:	Joe Culek / Treasurer

#### Prime Bidder Certification

Name:	Joe Culek
Title:	Treasurer
Company:	Raymond P. Cattell Inc.

I certify that the information contained in this SBE Compliance Report is true and correct to the best of my knowledge and belief.

Witness' Signature

2018

Bidder's Signature

Date

3/15

# CONTRACT NO. 8074

# **Small Business Enterprise Compliance Report**

## **Summary Sheet**

## SBE Subcontractors Who Are NOT Suppliers

Name(s) of SBEs Utilized	Type of Work	% of To Bid Amo	
Nell Schlough Trucking	Dump Truck Hauling	3.5	%
JR's Landscape	Restoration / Landscape	3.5	%
	·		%
·			%
	· · · · · · · · · · · · · · · · · · ·	• •	%
·			%
			%
•			%
•	4		%
	-		%
			%
			%
""""""""""""""""""""""""""""""""""""""			%
Subtotal SBE who are NOT supp	liers.	7	%

#### SBE Subcontractors Who Are Suppliers

Name(s) of SBEs Utilized		Type of Work	% of Total Bid Amount
			%
· · ·		·	%
			%
			%
			%
			%
Subtotal Contractors who are s	uppliers:	% × 0.6 =	% (discounted to 60%)
Total Percentage of SBE Utilizat	fion	7 %	,

#### ANNUAL CONSTRUCTION AND RECONSTRUCTION OF CONCRETE SIDEWALK AND INCIDENTAL CONCRETE CURB & GUTTER WORK ORDERED (DISTRICT 16) BY THE COMMON COUNCIL CONTRACT NO. 8074 DATE: 3/15/18

		Raymond	P. Cattell, Inc.
Item	Quantity	Price	Extension
Section B: Proposal Page			
10802 - ROOT CUTTING - SIDEWALK - L.F.	500.00	\$3.00	\$1,500.00
20101 - EXCAVATION CUT - C.Y.	30.00	\$25.00	\$750.00
20218 - CRUSHED STONE - TON	40.00	\$10.00	\$400.00
20221 - TOPSOIL - S.Y.	110.00	\$12.50	\$1,375.00
20302 - SAWCUT CONCRETE FULL DEPTH - L.F.	100.00	\$2.50	\$250.00
20303 - SAWCUT ASPHALT PAVEMENT - L.F.	50.00	\$2.50	\$125.00
20323 - REMOVE CONCRETE SIDEWALK & DRIVE - S.F.	75.00	\$5.00	\$375.00
20401 - CLEARING - I.D.	10.00	\$5.00	\$50.00
20403 - GRUBBING - I.D.	10.00	\$5.00	\$50.00
20501 - ADJUST SEWER ACCESS STRUCTURE - EACH	8.00	\$500.00	\$4,000.00
20502 - ADJUST CATCH BASIN - EACH	1.00	\$600.00	\$600.00
20701 - TERRACE SEEDING - S.Y.	110.00	\$3.00	\$330.00
21061 - EROSION MATTING, CLASS I, URBAN TYPE A - S.Y.	110.00	\$4.00	\$440.00
30101 - #4 EPOXY COATED PAVEMENT TIE - EACH	5.00	\$5.00	\$25.00
30301 - 5 INCH CONCRETE SIDEWALK - S.F.	1700.00	\$8.50	\$14,450.00
30302 - 7 INCH CONCRETE SIDEWALK & DRIVE - S.F.	1000.00	\$9.20	\$9,200.00
30330 - PROFILE SAWCUT - L.F.	50.00	\$30.00	\$1,500.00
30340 - CURB RAMP DETECTABLE WARNING FIELDS - S.F.	1688.00	\$6.00	\$10,128.00
30501 - REMOVE AND REPLACE 5 INCH CONCRETE SIDEWALK -			
SIDEWALK REPLACEMENT PROGRAM - S.F.	109150.00	\$9.26	\$1,010,729.00
30502 - REMOVE AND REPLACE 7 INCH CONCRETE SIDEWALK -			
SIDEWALK REPLACEMENT PROGRAM - S.F.	17800.00	\$9.85	\$175,330.00
30503 - REMOVE AND REPLACE CONCRETE STEPS - SIDEWALK			
REPLACEMENT PROGRAM - S.F.	25.00	\$50.00	\$1,250.00
30504 - REMOVE EXISTING ASPHALT SIDEWALK & DRIVEWAY -			
SIDEWALK REPLACEMENT PROGRAM - S.F.	150.00	\$5.00	\$750.00
30505 - REMOVE AND REPLACE CONCRETE CURB & GUTTER -			
SIDEWALK REPLACEMENT PROGRAM - L.F.	400.00	\$40.00	\$16,000.00
30506 - RESET BRICK PAVERS - SIDEWALK REPLACEMENT			
PROGRAM - S.F.	75.00	\$30.00	\$2,250.00
40202 - HMA PAVEMENT 4 LT 58-28 S - SY	260.00	\$50.00	\$13,000.00
40364 - ADJUST INLET CASTING, TYPE "H" - RESURFACING - EACH	1.00	\$250.00	\$250.00
90001 - HES CONCRETE, REMOVE AND REPLACE 7 INCH			
CONCRETE SIDEWALK - SIDEWALK REPLACEMENT PROGRAM -			
S.F.	100.00	\$12.00	\$1,200.00
90002 - BUS PAD - S.F.	4100.00	\$12.00	\$49,200.00
28 Items	Totals		\$1,315,507.00

DUPLICATE ORIGINAL COPY



# Department of Public Works Engineering Division

Robert F. Phillips, P.E., City Engineer

City-County Building, Room 115 210 Martin Luther King, Jr. Boulevard Madison, Wisconsin 53703 Phone: (608) 266-4751 Fax: (608) 264-9275 engineering@cityofmadison.com www.cityofmadison.com/engineering Assistant City Engineer Gregory T. Fries, P.E. Kathleen M. Cryan

Principal Engineer 2 Christopher J. Petykowski, P.E. John S. Fahmey, P.E.

> Principal Engineer 1 Christina M. Bachmann, P.E. Mark D. Moder, P.E. Janet Schmidt, P.E.

Facilities & Sustainability Jeanne E. Hoffman, Manager

Mapping Section Manager Eric T. Pederson, P.S. Financial Manager Steven B. Danner-Rivers

#### **BIENNIAL BID BOND**

Raymond P. Cattell, Inc.

(a corporation of the State of <u>Wisconsin</u> (individual), (partnership), (hereinafter referred to as the "Principal") and The Ohio Casualty Insurance Company

a corporation of the State of <u>New Hampshire</u> (hereinafter referred to as the "Surety") and licensed to do business in the State of Wisconsin, are held and firmly bound unto the City of Madison, Wisconsin (hereinafter referred to as the "City"), in the sum equal to the individual proposal guaranty amounts of the total bid or bids of the Principal herein accepted by the City, for the payment of which the Principal and the Surety hereby jointly and severally bind ourselves, our heirs, executors, administrators, successors and assigns.

The condition of this obligation is that the Principal has submitted to the City certain bids for projects from the time period of February 1, 2018 through February 1, 2020

If the Principal is awarded the contract(s) by the City and, within the time and manner required by law after the prescribed forms are presented for its signature, the Principal enters into (a) written contract(s) in accordance with the bid(s), and files with the City its bond(s) guaranteeing faithful performance and payment for all labor and materials, as required by law, or if the City rejects all bids for the work described, then this obligation shall be null and void; otherwise , it shall remain in full force and effect.

In the event the Principal shall fail to execute and deliver the contract(s) or the performance and payment bond(s), all within the time specified or any extension thereof, the Principal and Surety agree jointly and severally to pay to the City within ten (10) calendar days of written demand a total equal to the sum of the individual proposal guaranty amounts of the total bid(s) as liquidated damages.

The Surety, for value received, hereby agrees that the obligations of it and its bond shall be in no way impaired or affected by any extension of time within which the City may accept a bid, and the Surety does hereby waive notice of any such extension.

This bond may be terminated by the Surety upon giving thirty (30) days written notice to the City of its intent to terminate this bond and to be released and discharged therefrom, but such termination shall not operate to relieve or discharge the Surety from any liability already accrued or which shall accrue before tlle expiration of such thirty (30) day period.

IN WITNESS WHEREOF, the Principal and the Surety have hereunto set their hands and seals, and such of them as are corporations have caused their corporate seals to be hereto affixed and these presents to be signed by their proper officers, on the day and year set forth below.

#### PRINCIPAL

Raymond P. Cattell AFFIX SEAL COMPANY NAME

By: SIGŇ AND

#### SURETY

The Ohio Casualty Insurance Company COMPANY NAME AFFIX SEAL

February 1, 2018 DATE

February 1, 2018 DATE

By Attorney-In-Fact SIGNATURE AND TITLE

This certifies that I have been duly licensed as an agent for the Surety in Wisconsin under National Provider No. 14840439 for the year 2018 and appointed as attorney in fact with authority to execute this bid bond, which power of attorney has not been revoked.

February 1, 2018 DATE

AGENT SIGNATURE

828 John Nolen Drive ADDRESS

Madison, WI 53713 CITY, STATE AND ZIP CODE

608-288-2893 **TELEPHONE NUMBER** 

Note to Surety and Principal: Any bid submitted which this bond guarantees may be rejected if the Power of Attorney form showing that the Agent of Surety is currently authorized to execute bonds on behalf of Surety is not attached to this bond.

## CERTIFICATE OF BIENNIAL BID BOND

TIME PERIOD- VALID (FROM/TO) February 1, 2018 - February 1, 2020 NAME OF SURETY The Ohio Casualty Insurance Company NAME OF CONTRACTOR Raymond P. Cattell, Inc. CERTIFICATE HOLDER City of Madison, Wisconsin

This is to certify that a biennial bid bond issued by the above-named Surety is currently on file with the City of Madison.

This certificate is issued as a matter of information and conveys no rights upon the certificate holder and does not amend, extend or alter the coverage of the biennial bid bond.

Cancellation: Should the above policy be cancelled before the expiration date, the issuing Surety will give thirty (30) days written notice to the certificate holder indicated above.

SIGNATURE OF AUTHORIZED CONTRACTOR REPRESENTATIVE

February 1, 2018 DATE

THIS POWER OF ATTORNEY IS NOT VALID UNLESS IT IS PRINTED ON RED BACKGROUND. This Power of Attorney limits the acts of those named herein, and they have no authority to bind the Company except in the manner and to the extent herein stated. Certificate No. 7989373 Liberty Mutual Insurance Company The Ohio Casualty Insurance Company West American Insurance Company POWER OF ATTORNEY KNOWN ALL PERSONS BY THESE PRESENTS: That The Ohio Casualty Insurance Company is a corporation duly organized under the laws of the State of New Hampshire, that Liberty Mutual Insurance Company is a corporation duly organized under the laws of the State of Massachusetts, and West American Insurance Company is a corporation duly organized under the laws of the State of Indiana (herein collectively called the "Companies"), pursuant to and by authority herein set forth, does hereby name, constitute and appoint, Michael J. Moore; Travis Schreiber; Richard F. Kekula; Kim E. Schwenn; Trisha Stark; Michael R. Zahn; Julie Zimmerman all of the city of Madison state of WI each individually if there be more than one named, its true and lawful attorney-in-fact to make, execute, seal, acknowledge and deliver, for and on its behalf as surely and as its act and deed, any and all undertakings, bonds, recognizances and other surely obligations, in pursuance of these presents and shall be as binding upon the Companies as if they have been duly signed by the president and attested by the secretary of the Companies in their own proper persons. IN WITNESS WHEREOF, this Power of Attorney has been subscribed by an authorized officer or official of the Companies and the corporate seals of the Companies have been affixed thereto this 24th day of January 2018 Y INS INSU 11450 The Ohio Casualty Insurance Company Liberty Mutual Insurance Company 1919 1991 1912 West American Insurance Company guarantees DIAN David M. Carey, Assistant Secretary STATE OF PENNSYLVANIA ss COUNTY OF MONTGOMERY On this 24th day of January , 2018, before me personally appeared David M. Carey, who acknowledged himself to be the Assistant Secretary of Liberty Mutual Insurance Company, The Ohio Casualty Company, and West American Insurance Company, and that he, as such, being authorized so to do, execute the foregoing instrument for the purposes therein contained by signing on behalf of the corporations by himself as a duly authorized officer. IN WITNESS WHEREOF, I have hereunto subscribed my name and affixed my notarial seal at King of Prussia, Pennsylvania, on the day and year first above written. PAS COMMONWEALTH OF PENNSYLVANIA - A Notarial Seal Teresa Pastella, Notary Public Upper Merion Twp., Montgomery County esa Pastella, Notary Public My Commission Expires March 28, 2021 Member, Pennsylvania Association of Notaries ARY PU

This Power of Attorney is made and executed pursuant to and by authority of the following By-laws and Authorizations of The Ohio Casualty Insurance Company, Liberty Mutual insurance Company, and West American Insurance Company which resolutions are now in full force and effect reading as follows:

ARTICLE IV - OFFICERS - Section 12. Power of Attorney. Any officer or other official of the Corporation authorized for that purpose in writing by the Chairman or the President, and subject to such limitation as the Chairman or the President may prescribe, shall appoint such attorneys-in-fact, as may be necessary to act in behalf of the Corporation to make, execute, seal, acknowledge and deliver as surety any and all undertakings, bonds, recognizances and other surety obligations. Such attorneys-in-fact, subject to the limitations set forth in their respective powers of attorney, shall have full power to bind the Corporation by their signature and execution of any such instruments and to attach thereto the seal of the Corporation. When so executed, such instruments shall be as binding as if signed by the President and attested to by the Secretary. Any power or authority granted to any representative or attorney-in-fact under the provisions of this article may be revoked at any time by the Board, the Chairman, the President or by the officer or officers granting such power or authority.

ARTICLE XIII - Execution of Contracts - SECTION 5. Surety Bonds and Undertakings. Any officer of the Company authorized for that purpose in writing by the chairman or the president, and subject to such limitations as the chairman or the president may prescribe, shall appoint such attorneys-in-fact, as may be necessary to act in behalf of the Company to make, execute, seal, acknowledge and deliver as surety any and all undertakings, bonds, recognizances and other surety obligations. Such attorneys-in-fact subject to the limitations set forth in their respective powers of attorney, shall have full power to bind the Company by their signature and execution of any such instruments and to attach thereto the seal of the Company. When so executed such instruments shall be as binding as if signed by the president and attested by the secretary,

Certificate of Designation - The President of the Company, acting pursuant to the Bylaws of the Company, authorizes David M. Carey, Assistant Secretary to appoint such attorneys-infact as may be necessary to act on behalf of the Company to make, execute, seal, acknowledge and deliver as surety any and all undertakings, bonds, recognizances and other surety obligations.

Authorization - By unanimous consent of the Company's Board of Directors, the Company consents that facsimile or mechanically reproduced signature of any assistant secretary of the Company, wherever appearing upon a certified copy of any power of attorney issued by the Company in connection with surety bonds, shall be valid and binding upon the Company with the same force and effect as though manually affixed.

I, Renee C, Llewellyn, the undersigned, Assistant Secretary, The Ohio Casualty Insurance Company, Liberty Mutual Insurance Company, and West American Insurance Company do hereby certify that the original power of attorney of which the foregoing is a full, true and correct copy of the Power of Attorney executed by said Companies, is in full force and effect and has not been revoked.

IN TESTIMONY WHEREOF, I have hereunt	to set my hand and affixed the s	seals of said Companies this	st day of Fel	bray	, 20 18
SUPERVISED AND AND AND AND AND AND AND AND AND AN	LUN INSURANCE CUN UNSURANCE 1991		Ву:	Ren Quien	<b></b>
	51 2			Renee C. Llewellyn, Assistant Secreta	rv

SACHUS

or residual value

ß

interest rai

rate.

currencv

## SECTION H: AGREEMENT

THIS AGREEMENT made this <u>the</u> day of <u>the</u> in the year Two Thousand and Eighteen between <u>RAYMOND P. CATTELL, INC.</u> hereinafter called the Contractor, and the City of Madison, Wisconsin, hereinafter called the City.

WHEREAS, the Common Council of the said City of Madison under the provisions of a resolution adopted <u>APRIL 10, 2018</u>, and by virtue of authority vested in the said Council, has awarded to the Contractor the work of performing certain construction.

NOW, THEREFORE, the Contractor and the City, for the consideration hereinafter named, agree as follows:

1. **Scope of Work.** The Contractor shall, perform the construction, execution and completion of the following listed complete work or improvement in full compliance with the Plans, Specifications, Standard Specifications, Supplemental Specifications, Special Provisions and contract; perform all items of work covered or stipulated in the proposal; perform all altered or extra work; and shall furnish, unless otherwise provided in the contract, all materials, implements, machinery, equipment, tools, supplies, transportation, and labor necessary to the prosecution and completion of the work or improvements:

## ANNUAL CONSTRUCTION AND RECONSTRUCTION OF CONCRETE SIDEWALK AND INCIDENTAL CONCRETE CURB & GUTTER WORK ORDERED (DISTRICT 16) BY THE COMMON COUNCIL CONTRACT NO. 8074

- 2. **Completion Date/Contract Time.** Construction work must begin within seven (7) calendar days after the date appearing on mailed written notice to do so shall have been sent to the Contractor and shall be carried on at a rate so as to secure full completion <u>SEE SPECIAL PROVISIONS</u>, the rate of progress and the time of completion being essential conditions of this Agreement.
- 3. **Contract Price.** The City shall pay to the Contractor at the times, in the manner and on the conditions set forth in said specifications, the sum of <u>ONE MILLION THREE HUNDRED</u> <u>FIFTEEN THOUSAND FIVE HUNDRED SEVEN AND NO/100</u> (\$1,315,507.00) Dollars being the amount bid by such Contractor and which was awarded to him/her as provided by law.
- 4. Affirmative Action. In the performance of the services under this Agreement the Contractor agrees not to discriminate against any employee or applicant because of race, religion, marital status, age, color, sex, disability, national origin or ancestry, income level or source of income, arrest record or conviction record, less than honorable discharge, physical appearance, sexual orientation, gender identity, political beliefs, or student status. The Contractor further agrees not to discriminate against any subcontractor or person who offers to subcontract on this contract because of race, religion, color, age, disability, sex, sexual orientation, gender identity or national origin.

The Contractor agrees that within thirty (30) days after the effective date of this agreement, the Contractor will provide to the City Affirmative Action Division certain workforce utilization statistics, using a form to be furnished by the City.

If the contract is still in effect, or if the City enters into a new agreement with the Contractor, within one year after the date on which the form was required to be provided, the Contractor will provide updated workforce information using a second form, also to be furnished by the City. The second form will be submitted to the City Affirmative Action Division no later than one year after the date on which the first form was required to be provided. The Contractor further agrees that, for at least twelve (12) months after the effective date of this contract, it will notify the City Affirmative Action Division of each of its job openings at facilities in Dane County for which applicants not already employees of the Contractor are to be considered. The notice will include a job description, classification, qualifications and application procedures and deadlines. The Contractor agrees to interview and consider candidates referred by the Affirmative Action Division if the candidate meets the minimum qualification standards established by the Contractor, and if the referral is timely. A referral is timely if it is received by the Contractor on or before the date started in the notice.

#### Articles of Agreement Article I

The Contractor shall take affirmative action in accordance with the provisions of this contract to insure that applicants are employed, and that employees are treated during employment without regard to race, religion, color, age, marital status, disability, sex, sexual orientation, gender identity or national original and that the employer shall provide harassment free work environment for the realization of the potential of each employee. Such action shall include, but not be limited to, the following: employment, upgrading, demotion or transfer, recruitment or recruitment advertising, layoff or termination, rates of pay or other forms of compensation and selection for training including apprenticeship insofar as it is within the control of the Contractor. The Contractor agrees to post in conspicuous places available to employees and applicants notices to be provided by the City setting out the provisions of the nondiscrimination clauses in this contract.

#### Article II

The Contractor shall in all solicitations or advertisements for employees placed by or on behalf of the Contractors state that all qualified or qualifiable applicants will be employed without regard to race, religion, color, age, marital status, disability, sex, sexual orientation, gender identity or national origin.

#### Article III

The Contractor shall send to each labor union or representative of workers with which it has a collective bargaining agreement or other contract or understanding a notice to be provided by the City advising the labor union or worker's representative of the Contractor's equal employment opportunity and affirmative action commitments. Such notices shall be posted in conspicuous places available to employees and applicants for employment.

#### Article V

The Contractor agrees that it will comply with all provisions of the Affirmative Action Ordinance of the City of Madison, including the contract compliance requirements. The Contractor agrees to submit the model affirmative action plan for public works contractors in a form approved by the Affirmative Action Division Manager.

#### Article VI

The Contractor will maintain records as required by Section 39.02(9)(f) of the Madison General Ordinances and will provide the City Affirmative Action Division with access to such records and to persons who have relevant and necessary information, as provided in Section 39.02(9)(f). The City agrees to keep all such records confidential, except to the extent that public inspection is required by law.

#### Article VII

In the event of the Contractor's or subcontractor's failure to comply with the Equal Employment Opportunity and Affirmative Action Provisions of this contract or Section 39.03 and 39.02 of the Madison General Ordinances, it is agreed that the City at its option may do any or all of the following:

- 1. Cancel, terminate or suspend this Contract in whole or in part.
- 2. Declare the Contractor ineligible for further City contracts until the Affirmative Action requirements are met.
- 3. Recover on behalf of the City from the prime Contractor 0.5 percent of the contract award price for each week that such party fails or refuses to comply, in the nature of liquidated damages, but not to exceed a total of five percent (5%) of the contract price, or five thousand dollars (\$5,000), whichever is less. Under public works contracts, if a subcontractor is in noncompliance, the City may recover liquidated damages from the prime Contractor in the manner described above. The preceding sentence shall not be construed to prohibit a prime Contractor from recovering the amount of such damage from the non-complying subcontractor.

#### Article VIII

The Contractor shall include the above provisions of this contract in every subcontract so that such provisions will be binding upon each subcontractor. The Contractor shall take such action with respect to any subcontractor as necessary to enforce such provisions, including sanctions provided for noncompliance.

#### Article IX

The Contractor shall allow the maximum feasible opportunity to small business enterprises to compete for any subcontracts entered into pursuant to this contract. (In federally funded contracts the terms "DBE, MBE and WBE" shall be substituted for the term "small business" in this Article.)

5. Substance Abuse Prevention Program Required. Prior to commencing work on the Contract, the Contractor, and any Subcontractor, shall have in place a written program for the prevention of substance abuse among its employees as required under Wis. Stat. Sec. 103.503.

#### 6. **Contractor Hiring Practices.**

#### Ban the Box - Arrest and Criminal Background Checks. (Sec. 39.08, MGO)

This provision applies to all prime contractors on contracts entered into on or after January 1, 2016, and all subcontractors who are required to meet prequalification requirements under MGO 33.07(7)(I), MGO as of the first time they seek or renew pre-qualification status on or after January 1, 2016. The City will monitor compliance of subcontractors through the pre-qualification process.

a. **Definitions.** For purposes of this section, "Arrest and Conviction Record" includes, but is not limited to, information indicating that a person has been questioned, apprehended, taken into custody or detention, held for investigation, arrested, charged with, indicted or tried for any felony, misdemeanor or other offense pursuant to any law enforcement or military authority.

"Conviction record" includes, but is not limited to, information indicating that a person has been convicted of a felony, misdemeanor or other offense, placed on probation, fined, imprisoned or paroled pursuant to any law enforcement or military authority.

"Background Check" means the process of checking an applicant's arrest and conviction record, through any means.

- **b. Requirements.** For the duration of this Contract, the Contractor shall:
  - 1. Remove from all job application forms any questions, check boxes, or other inquiries regarding an applicant's arrest and conviction record, as defined herein.
  - Refrain from asking an applicant in any manner about their arrest or conviction record until after conditional offer of employment is made to the applicant in question.
  - 3. Refrain from conducting a formal or informal background check or making any other inquiry using any privately or publicly available means of obtaining the arrest or conviction record of an applicant until after a conditional offer of employment is made to the applicant in question.
  - 4. Make information about this ordinance available to applicants and existing employees, and post notices in prominent locations at the workplace with information about the ordinance and complaint procedure using language provided by the City.
  - 5. Comply with all other provisions of Sec. 39.08, MGO.
- c. **Exemptions:** This section shall not apply when:
  - 1. Hiring for a position where certain convictions or violations are a bar to employment in that position under applicable law, or
  - 2. Hiring a position for which information about criminal or arrest record, or a background check is required by law to be performed at a time or in a manner that would otherwise be prohibited by this ordinance, including a licensed trade or profession where the licensing authority explicitly authorizes or requires the inquiry in question.

To be exempt, Contractor has the burden of demonstrating that there is an applicable law or regulation that requires the hiring practice in question, if so, the contractor is exempt from all of the requirements of this ordinance for the position(s) in question.

H-4

## ANNUAL CONSTRUCTION AND RECONSTRUCTION OF CONCRETE SIDEWALK AND INCIDENTAL CONCRETE CURB & GUTTER WORK ORDERED (DISTRICT 16) BY THE COMMON COUNCIL CONTRACT NO. 8074

IN WITNESS WHEREOF, the Contractor has hereunto set his/her hand and seal and the City has caused these presents to be sealed with its corporate seal and to be subscribed by its Mayor and City Clerk the day and year first above written.

Countersigned:	RAYMOND P. CATTELL, INC.	
Sent=	Company Name	1/18
Witness	Date Président	Date $1/11/18$
Witness	Date Secretary TREAS	Date
CITY OF MADISON, WISCONSIN		
Provisions have been made to pay the that will accrue under this contract.	e liability Approved as to form:	
4 hhreddy	r talnus tautes	
Finance Director	April 20 8	
Signed this day of		
S ducin	Van YL.	<u>23 April</u> 2018 Date
Witness	Mayor	Date <sup>*</sup>
Witness K. Phelps	City Clerk	<u>-19-30</u> 8 Date

5<sub>7</sub> 1 §

. .

Bond # 354-221-914

## SECTION I: PAYMENT AND PERFORMANCE BOND

KNOW ALL MEN BY THESE PRESENTS, that we <u>RAYMOND P. CATTELL, INC.</u> as principal, and <u>The Onio Casualty Insurance Company</u>

Company of <u>New Hampshine</u> as surety, are held and firmly bound unto the City of Madison, Wisconsin, in the sum of <u>ONE MILLION THREE HUNDRED FIFTEEN THOUSAND FIVE</u> <u>HUNDRED SEVEN AND NO/100</u> (\$1,315,507.00) Dollars, lawful money of the United

States, for the payment of which sum to the City of Madison, we hereby bind ourselves and our respective executors and administrators firmly by these presents.

The condition of this Bond is such that if the above bounden shall on his/her part fully and faithfully perform all of the terms of the Contract entered into between him/herself and the City of Madison for the construction of:

## ANNUAL CONSTRUCTION AND RECONSTRUCTION OF CONCRETE SIDEWALK AND INCIDENTAL CONCRETE CURB & GUTTER WORK ORDERED (DISTRICT 16) BY THE COMMON COUNCIL CONTRACT NO. 8074

in Madison, Wisconsin, and shall pay all claims for labor performed and material furnished in the prosecution of said work, and save the City harmless from all claims for damages because of negligence in the prosecution of said work, and shall save harmless the said City from all claims for compensation (under Chapter 102, Wisconsin Statutes) of employees and employees of subcontractor, then this Bond is to be void, otherwise of full force, virtue and effect.

Signed and sealed thisIth	day of April, 2018
Countersigned:	RAYMOND P. CATTELL, INC. Company Name (Principal)
Witness Secretary TREASURER	Président Seal
Approved as to form: Approved as to form: Approved as to form: Approved as to form:	The Ohio (asually Insurance Company Surety Seal Salary Employee Commission By Minffeld Attorney-in-Fact Michael & Zahn
National Producer Number <u>14840439</u>	s an agent for the above company in Wisconsin under for the year <u>2sis</u> , and appointed as attorney-in-fact formance bond which power of attorney has not been

revoked. April 11,2018 Agent Signature

THIS POWER OF ATTORNEY IS NOT VALID UNLESS IT IS PRINTED ON RED BACKGROUND. This Power of Attorney limits the acts of those named herein, and they have no authority to bind the Company except in the manner and to the extent herein stated. Certificate No. 7989381 Liberty Mutual Insurance Company The Ohio Casualty Insurance Company West American Insurance Company **POWER OF ATTORNEY** KNOWN ALL PERSONS BY THESE PRESENTS: That The Ohio Casualty Insurance Company is a corporation duly organized under the laws of the State of New Hampshire, that Liberty Mutual Insurance Company is a corporation duly organized under the laws of the State of Massachusetts, and West American Insurance Company is a corporation duly organized under the laws of the State of Indiana (herein collectively called the "Companies"), pursuant to and by authority herein set forth, does hereby name, constitute and appoint, Michael J. Moore; Travis Schreiber; Richard F. Kekula; Kim E. Schwenn; Trisha Stark; Michael R. Zahn; Julie Zimmerman \_\_\_, state of \_WI each individually if there be more than one named, its true and lawful attorney-in-fact to make, execute, seal, acknowledge all of the city of Madison and deliver, for and on its behalf as surety and as its act and deed, any and all undertakings, bonds, recognizances and other surety obligations, in pursuance of these presents and shall be as binding upon the Companies as if they have been duly signed by the president and attested by the secretary of the Companies in their own proper persons. IN WITNESS WHEREOF, this Power of Attorney has been subscribed by an authorized officer or official of the Companies and the corporate seals of the Companies have been affixed day of January thereto this 24th 2018 INC INSU. INSU, The Ohio Casualty Insurance Company Liberty Mutual Insurance Company 1919 1912 1991 West American Insurance Company SACHUS NOIAHS guarantees MAMP laur Bv: - / i David M. Carey, Assistant Secretary STATE OF PENNSYLVANIA SS COUNTY OF MONTGOMERY On this 24th day of January ., 2018., before me personally appeared David M. Carey, who acknowledged himself to be the Assistant Secretary of Liberty Mutual Insurance Company, The Ohio Casualty Company, and West American Insurance Company, and that he, as such, being authorized so to do, execute the foregoing instrument for the purposes rate, interest rate or residual value therein contained by signing on behalf of the corporations by himself as a duly authorized officer. IN WITNESS WHEREOF, I have hereunto subscribed my name and affixed my notarial seal at King of Prussia, Pennsylvania, on the day and year first above written. SA PAS COMMONWEALTH OF PENNSYLVANIA Notarial Seal Teresa Pastella, Notary Public OF Upper Merion Twp., Montgomery County Feresa Pastella, Notary Public My Commission Expires March 28, 2021 Member, Pennsylvania Association of Notaries ARY PU This Power of Attorney is made and executed pursuant to and by authority of the following By-laws and Authorizations of The Ohio Casualty Insurance Company, Liberty Mutual Insurance Company, and West American Insurance Company which resolutions are now in full force and effect reading as follows: ARTICLE IV - OFFICERS - Section 12. Power of Attorney. Any officer or other official of the Corporation authorized for that purpose in writing by the Chairman or the President, and subject to such limitation as the Chairman or the President may prescribe, shall appoint such attorneys-in-fact, as may be necessary to act in behalf of the Corporation to make, execute, seal, acknowledge and deliver as surety any and all undertakings, bonds, recognizances and other surety obligations. Such attorneys-in-fact, subject to the limitations set forth in their respective powers of attorney, shall have full power to bind the Corporation by their signature and execution of any such instruments and to attach thereto the seal of the Corporation. When so executed, such instruments shall be as binding as if signed by the President and attested to by the Secretary. Any power or authority granted to any representative or attorney-in-fact under the provisions of this article may be revoked at any time by the Board, the Chairman, the President or by the officer or officers granting such power or authority. currency ARTICLE XIII - Execution of Contracts - SECTION 5. Surety Bonds and Undertakings. Any officer of the Company authorized for that purpose in writing by the chairman or the president, and subject to such limitations as the chairman or the president may prescribe, shall appoint such attorneys-in-fact, as may be necessary to act in behalf of the Company to make, execute, seal, acknowledge and deliver as surety any and all undertakings, bonds, recognizances and other surety obligations. Such attorneys-in-fact subject to the limitations set forth in their respective powers of attorney, shall have full power to bind the Company by their signature and execution of any such instruments and to attach thereto the seal of the Company. When so executed such instruments shall be as binding as if signed by the president and attested by the secretary. Certificate of Designation - The President of the Company, acting pursuant to the Bylaws of the Company, authorizes David M. Carey, Assistant Secretary to appoint such attorneys-infact as may be necessary to act on behalf of the Company to make, execute, seal, acknowledge and deliver as surety any and all undertakings, bonds, recognizances and other surety obligations. Authorization - By unanimous consent of the Company's Board of Directors, the Company consents that facsimile or mechanically reproduced signature of any assistant secretary of the Company, wherever appearing upon a certified copy of any power of attorney issued by the Company in connection with surety bonds, shall be valid and binding upon the Company with the same force and effect as though manually affixed. I, Renee C. Llewellyn, the undersigned, Assistant Secretary, The Ohio Casualty Insurance Company, Liberty Mutual Insurance Company, and West American Insurance Company do hereby certify that the original power of attorney of which the foregoing is a full, true and correct copy of the Power of Attorney executed by said Companies, is in full force and effect and has not been revoked. IN TESTIMONY WHEREOF, I have hereunto set my hand and affixed the seals of said Companies this 114 day of INSU NINSU 1919 1912 1991 Renee C. Llewellyn, Assistant Secretary

To confirm the validity of this Power of Attorney call 1-610-832-8240 between 9:00 am and 4:30 pm EST on any business day.

Not valid for mortgage, note, loan, letter of credit